<u> </u>]			unty Commissio	ners	DI CIL-ANI	20021000
1. REQUES	TED MOTIO	<u> </u>		Agenda Item S	ummary		Blue Sheet No	. 20031099
Charwood A day of Od WHY ACTI will not alte drainage an	venue South ctober ON IS NECE: r existing dr nd utility req	, Lehigh Acr , 2003. (o SSARY: To ainage and uirements.	es, Florida, Case No. V build a sing utility con	and adopt a /AC2003-000 gle-family resid ditions and t	resolution, setti 55) dence on the co	ng a Publi ombined lo s not nec	c Hearing for 5:0	nt located at 640 0 PM on the 28th n of this easement nmodate any future
	MENTAL CA		04	C41	7	3. <u>MEH</u>	ETING DATE:	- 2003
4. AGENDA	<u></u>		5. REQU	JIREMENT/P	URPOSE:	6. <u>REQ</u>	OUESTOR OF IN	
ADI API PUI	NSENT MINISTRATI PEALS BLIC LK ON	VE	X STA	TUTE DINANCE IN. CODE	F.S. Ch. 177		- [A -	Community Development Development Services
TIM	IE REQUIRE ROUND:	D:				_	Pete	er J. Eckenrode, Director
on the lot lin 171, Section Northwester Florida 3393 Documentat There are no Attached to	es common to 16, Townshito 16, Townshito 16. ion pertaining to objections to	o Lots 1 and p 45 South, the Southean to this Petition this Petition this the Peti	2, Block 2 Range 27 I sterly 6-fee ion to Vaca n to Vacate tion to Vac	7, Unit 8, a su East, of the Po et thereof. The ete is available e. Staff recom ate, Resolutio	bdivision of Lel ublic Records of e site is located e for viewing at umends the sch	nigh Acres of Lee Cou at 640 Ch the Office eduling of Hearing, N	s, as recorded in nty, Florida, LES narwood Avenue of Lee Cares. the Public Heari	y Easement centered Plat Book 27, Page S and EXCEPT the South, Lehigh Acres, ng. learing and Exhibits.
A	В	C		E	DED APPROVA			
Department Director	Purchasing or Contracts	Human Resources	Other	County Attorney	OA	F Budget Ser <i>John 9/</i> OM	vices 5/03 Risk GC	G County Manager
Man	N/A	N/A	N/A	7193		Noy R	1 10 11/1	HSUTH 25
RLM/S	eptember 17, 20	APPRODENII DEFE OTHE	RRED R	Dat	e: 9/9/0- e: 8'-2m warded To: 10-10-10-10-10-10-10-10-10-10-10-10-10-1		COUNTY ADMINITED TO STATE OF THE PORT OF T	

PETITION TO VACATE Case Number: \sqrt{a} C 2003- 0005

Case Mulliber.
Petitioner(s), MARCOS Y. QUE & MARILYN L. QUE requests the Board of County Commissioners of Lee County, Florida, to grant this Petition to Vacate and states as follows:
1. Petitioner(s) mailing address, 629 CHARLES SISE ST. E. LEHIGH ACRES FL. 33936-9540 2. In accordance with Florida Statute (F.S.) Chapter 177 and Lee County Administrative Code (LCAC) 13-1, Petitioner desires to vacate the public's interest in the easement, plat or portion of a plat legally described in the attached Exhibit "A".
3. A sketch showing the area the Petitioner desires to vacate is attached as Exhibit "B".
4. Proof Petitioner paid all applicable state and county taxes is attached as Exhibit "C".
5. Petitioner is fee simple title holder to the underlying land sought to be vacated. 6. Petitioner did provide notice to all affected property owners concerning the intent of this Petition in accordance with the LCAC 13-1.
7. In accordance with letters of review and recommendation provided by various governmental and utility entities, it is apparent if the Board grants the Petitioner's request, it will not affect the ownership or right of convenient access of persons owning other parts of the subdivision.
Wherefore, Petitioner respectfully requests the Board of County Commissioners adopt a Resolution granting the Petition to Vacate.
Respectfully Submitted, By: Marily Laure By: Marily Laure Petitioner Signature
MARCOS Y, QUE, M.D. Printed Name Printed Name Printed Name
MIT COUNTER

EXHIBIT A

PETITION TO VACATE VAC2003-00055

A legal description of the area proposed for vacation:

A Twelve-foot wide Drainage and Public Utility Easement centered on the common lot line between Lots 1 and 2, Block 27, Unit 8, a subdivision of Lehigh Acres, as recorded in Plat Book 27 at Page 171 of the Official Public Records of Lee County, Florida, LESS and EXCEPT the Northwesterly Six-feet and the Southeasterly Six-feet thereof.

EXHIBIT A

© 2003 S.T.A.R. SURVEYING, INC. - ALL RIGHTS RESERVED. ROBERT M. STILL, REGISTERED LAND SURVEYOR NO. 3695 CHRISTOPHER B. STILL, REGISTERED LAND SURVEYOR NO. 5941 S.T.A.R. SURVEYNG, INC. LEG449 1130—E. LEE BLYD., LEHIGH ACRES, FL. 33936 (239) 368—7400 FAX.(239) 368—7685 FILE NO: 5750 1 05 1 SHEET $l_{..} = +0$ 2CVLE; YS WWARO .9.J.8 2-30-03 MOTE: Location of underground utilities and/or structures MOT located Pureyor and another flowing party or parties survey maps or reports by other than the signing party or parties survey maps or reports by other than the signing party or parties. The prohibited without written consent of the signing party or parties. BENIZION: FIELD SURVEY: 5-21-03 EXHIBIL B Country of 1939 with a contraction of 1930 with a collection of 1930 w ins such of survey is only for the londs harson described instrument of title, souling, or treadom of encountrances. BASE FLOOD ELEVATION: N/A NOT PRINTED FLOOD ZONE: DATE OF MAP: COMMUNITY-PANEL NUMBER: 125124 0375 B

BOUNDARY SURVEY
640 & 642 CHARWOOD AVENUE
640 & 642 CHARWOOD AVENUE
LOTS 1 & 2, BLOCK 27, UNIT 8
LECTION 16, TOWNSHIP 45 SOUTH, RANGE 27 EAST
LEHIGH ACRES, LEE COUNTY, FLORIDA
RECORDED IN PLAT BOOK 27, PAGE 171, AND
RECORDED IN PLAT BOOK 27, PAGE 171, AND
RECORDED IN PLAT BOOK 27, PAGE 171, AND
OFFICIAL RECORDS OF LEE COUNTY, FLORIDA
OFFICIAL RECORDS OF LEE COUNTY, FLORIDA

PREPARED FOR: MARCOS QUE MARILYN QUE

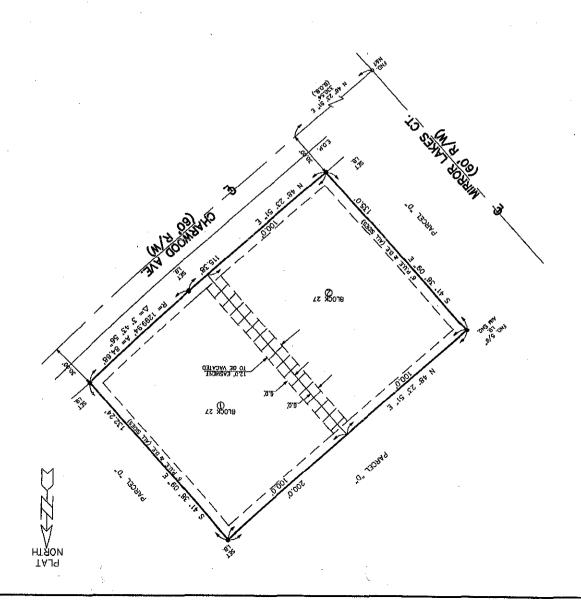


Exhibit "C" Petition to Vacate VAC2003-00055

Tax Roll Search - Real Property

Search the Lee County Tax Collector's real property records by selecting the search criteria for the tax year. Use the extensive search feature to view a broader range of data.

By clicking on the 'Start Search' button below, you agree that the information available at this site may not reflect current ownership information. No warranties, expressed or implied, are provided for the data herein, its use, or its interpretation.

•	View	Account 😿 for Tax Year: All
C	Save as File	16452708000270010
	View file format.	Start Search Reset -

Your search for 16452708000270010 has returned 5 result(s).

Account	Tax Year	Owner Name and Address	Status
16-45-27-08-00027.0010	2002	QUE MARCOS Y + MARILYN L 640 CHARWOOD AV S	REDEEM
16-45-27-08-00027.0010	2001	JOANDY INVESTMENT CO 640 CHARWOOD AV S	PAID
16-45-27-08-00027.0010	2000	JOANDY INVESTMENT CO 640 CHARWOOD AV S	PAID
16-45-27-08-00027.0010	1999	MORGAN JOHN M TR 640 CHARWOOD AV S	PAID
16-45-27-08-00027.0010	1998	MORGAN JOHN M TR	PAID

Tax Roll Search - Real Property

Search the Lee County Tax Collector's real property records by selecting the search criteria for the tax year. Use the extensive search feature to view a broader range of data.

By clicking on the 'Start Search' button below, you agree that the information available at this site may not reflect current ownership information. No warranties, expressed or implied, are provided for the data herein, its use, or its interpretation.

•	View	Account for Tax Year: All
C	Save as File	16452708000270020
	View file format.	Start Search Reset

Account	Tax Year	Owner Name and Address	Status
16-45-27-08-00027.0020	2002	QUE MARCOS Y + MARILYN L 642 CHARWOOD AV S	PAID
16-45-27-08-00027.0020	2001	JOANDY INVESTMENT CO 642 CHARWOOD AV S	PAID
16-45-27-08-00027.0020	2000	JOANDY INVESTMENT CO 642 CHARWOOD AV S	PAID
16-45-27-08-00027.0020	1999	MORGAN JOHN M TR 642 CHARWOOD AV S	PAID
16-45-27-08-00027,0020	1998	MORGAN JOHN M TR	PAID

WARRANTY DEED

This instrument prepared by:
Amy Wellington
Morgan & Associates Title Company
8911 Daniels Parkway, Suite 6
Fort Myers, FL 33912
(239) 454-0572

INSTR # 5826588

Official Records BK 03931 PG 2599
RECORDED 05/13/2003 03:12:25 PM
CHARLIE GREEN, CLERK OF COURT
LEE COUNTY
RECORDING FEE 10.50
DEED DOC 362.60
DEPUTY CLERK G Sherwood



File No. FM03-03011

THIS INDENTURE, Made this 30 day of Phor 1, 2003, Between

Joandy Investment Company, a Florida corporation 25 Homestead Road North, Suite 11 Lehigh Acres, Florida 33936 of the County of Lee, State of Florida, Grantor, and

Marcos Y. Que and Marilyn L. Que, husband and wife 629 Charles Sise Street
Lehigh Acres, Florida 33936
of the County of Lee, State of Florida, Grantee,

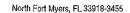
WITNESSETH, That said grantor, for and in consideration of the sum of ***** TEN AND 00/100 ***** DOLLARS, and other good and valuable considerations to said grantor in hand paid by said grantee the receipt of which is hereby acknowledged, does hereby grant, bargain, sell and convey to grantee, grantee's heirs and assigns forever the following described property in Lee County, Florida, to wit:

Lots 1 and 2, Block 27, Unit 8, Section 16, Township 45 South, Range 27 East, Lehigh Acres, according to the map or plat thereof on file in the office of the Clerk of the Circuit Court, recorded in Plat Book 27, page 171, Public Records of Lee County, Florida.

Subject to reservations, restrictions and easements of record.

And the grantor does hereby fully warrant the title to such land and will defend the same against the lawful claims of all persons whomsoever.

rage 2 of Warranty Deed
IN WITNESS WHEREOF, Grantor has executed this deed on the day and year first written. Signed, Scaled and delivered in our presence:
Joandy Investment Company, a Florida corporation By: Witness (Two Required) Print Name of Witness S 489 COUNTRY OF GERMANY
The foregoing instrument was acknowledged before me this 17. day of April , 2003
by Johann Thierer, President of Joandy Investment Company, a Florida corporation on behalf of
the corporation. He is personally known to me or produced as
identification and did not take an oath.
My Commission Expires: (Notary Seal) Notary Public



(239) 995-2121 • FAX (239) 995-7904

www.lcec.net • www.itine.com



May 16, 2003

Dr. and Mrs. Marcos Que 629 Charles Sise St. Lehigh Acres, FL 33936

Re: Strap No. 16-45-27-08-00027.0010 and

Strap No. 16-45-27-08-00027.0020

Dear Dr. and Mrs. Que:

LCEC does not object to vacation of the easements described as follows:

A 12-foot-wide utility and/or drainage easement centered on the lot line between Lots 1 and 2, Block 27, Unit 8, Section 16, Township 45 South, Range 27 East, Lehigh Acres, according to the map or plat thereof on file in the office of the Clerk of the Court, recorded in Plat Book 27, Page 171, Public Records of Lee County, Florida, LESS AND EXCEPT the southeasterly 6 feet thereof.

Please call me at 656-2422 if I can be of any further assistance.

Sincerely,

Karen Hardin

Real Property Representative



May 15, 2003

Mr. and Mrs. Marcos Que 629 Charles Sise Street Lehigh Acres, Florida 33936

Re: Vacation of Public Utility Easement:

A 12 foot wide public utility and drainage easement centered on the lot line common to lots 1 & 2

Block 27, Unit 8, Section 16, Township 45S, Range 27E, as recorded in Plat Book 27, Page 171 of the Official Records of Lee County.

Dear Mr. and Mrs. Que:

Sprint-Florida Incorporated has reviewed the document for the above referenced information. Based on the review, we have no objection to the vacation of a portion of a public utility easement at the Lehigh Acres location.

If you should require additional information, please contact me at 941-637-5242.

Sincerely,

Wayneth Jackson Jackson

Engineer



July 21, 2003

Marcos & Marilyn Que 629 Charles Sise Street Lehigh Acres, Florida 33936

Re:

A Utility Easement centered on Lots 1 & 2, Block 27, Unit 8, Section 16, Township 4.5 South, Range 27 East, Lehigh Acres, according to the map or plat thereof on file in the office of the Clerk of the Court, recorded in Plat Book 27, Page 171, Public Records of Lee County, Florida.

Dear Mr. & Mrs. Que:

Please be advised that Florida Water Services Corporation has reviewed the above-referenced request for a vacation of easement. We have no objection to the vacation of easement as described above.

Please call me at (407) 598-4187, if you need any additional information or other assistance.

Sincerely,

Rachel L. Cowing
Legal Secretary

ANALLETE COMPANY

2931 Michigan Avenue Fort Myers, Florida 33916 Phone 941-334-8828 Fax 941-334-8575

comcast.

May 21, 2003

Marcos & Marilyn Que 629 Charles Sise Street Lehigh Acres, FL 33936

Re: Request for a letter of Review and Recommendation on a Proposed Easement Vacation of the Following Location: Lots 1 & 2, Block 27, Unit 8, Section 16 Township 45 South, Range 27 East Lehigh Acres, FL 33936

Dear Marcos & Marilyn Que,

Comcast has existing underground facilities in the front easement, but has no objection to your vacation of easement down the center of the two lots.

If I can be of further assistance to you please do not hesitate to contact me at 941-432-1865.

Sincerely

Lucia Vera

Design Coordinator



BOARD OF COUNTY COMMISSIONERS

239 479-8348

Writer's Direct Dial Number:

Bob Janes District One

Douglas R. St. Cerny District Two September 17, 2003

Ray Judah District Three

Andrew W. Coy District Four

John E. Albion District Five

Donald D. Stilwell County Manager

James G. Yaeger County Attorney

Diana M. Parker County Hearing Examiner Marcos Y. Que and Marilyn L. Que 629 Charles Sise Street

Lehigh Acres, Florida 33936

Re: Recommendation for proposed vacation of a Drainage and Public Utility

Easement located at 640 Charwood Avenue South, Lehigh Acres, Florida.

VAC2003-00055

Dear Mr. and Mrs. Que:

This office has received your request to vacate 12-foot wide Drainage and Public Utility Easement centered on the common lot line between Lots 1 & 2, Block 27, Unit 8, a subdivision of Lehigh Acres, as recorded in Plat Book 27, Page 171, of the Official Public Records of Lee County, Florida, LESS and EXCEPT the Northwesterly 6-feet and the Southeasterly 6-feet thereof.

You indicate that as the result of combining adjacent lots into one residential building site, these platted easements prohibit the construction of your proposed site plan. Based on a review of the information provided and our subsequent research, this office has no objection to the proposed vacation.

Sincerely,

DEPARTMENT OF COMMUNITY DEVELOPMENT Development Services Division

Pete Eckenrode Director

PJE/rlm

U:\200309\VAC20030.005\5\DCDLETTER.DOC



BOARD OF COUNTY COMMISSIONERS

Monday, July 14, 2003

Lehigh Acres, FL 33936

Writer's Direct Dial Number (941) 479-8124

Bob Janes

District One

Dr. & Mrs. Marcos Que Douglas R. St. Cern 629 Charles Sise Street District Two

Re:

Bay Judah

District Three

Andrew W. Coy District Four

Petition to Vacate a twelve (12) foot wide public utility easement common to Lots 1 & 2, Block 27, Unit 8, Lehigh Acres Subdivision, as recorded in

John E. Albion District Five

Donald D. Stilwell Dear Dr. & Mrs. Que: County Manager

James G. Yaeger County Attorney

Diana M. Parker County Hearing Examiner

Based on the review of the documents submitted with your request. Lee County Division of Natural Resources has no objection to the vacation of the subject public utility easement.

Plat Book 27 Page 171, in Lee County, Florida.

Should you have any questions, please call me at the above telephone number.

Regards,

LEE COUNTY PUBLIC WORKS DEPARTMENT

Allen L. Davies, Jr. Natural Resources Division

-cc: Don Blackburn, Development Services Joan Henry, County Attorney's Office

Margaret Lawson, LCDOT Roland Ottolini, P.E., NRD

S:\NATRES\SURFACE\DOCUMENT\vac353.doc



BOARD OF COUNTY COMMISSIONERS

Writer's Direct Dial Number: 479-8580

Bob Janes District One

Douglas R. St. Cerny District Two

Ray Judah District Three

Andrew W. Coy

John E. Albion District Five

Donald D. Stilwell County Manager

James G. Yaeger County Attorney

Diana M. Parker County Hearing Examiner May 19, 2003

Dr. and Mrs. Marcos Que 629 Charles Sise Street Lehigh Acres, FL 33956

RE: Petition to Vacate

The 12 foot wide Drainage and Utility Easement

On the lot line common to Lots 1 and 2,

Block 27, Unit 8, Lehigh Acres

Dear Dr. and Mrs. Que:

Lee County Department of Transportation has reviewed your request to vacate the above described easement recorded in Plat Book 27, page 171. DOT has no facilities within the easement and does not maintain it.

Therefore, DOT offers no objection to this petition to vacate as proposed.

Very truly yours,

DEPARTMENT OF TRANSPORTATION

Margaret Lawson

Right-of-way Supervisor

MAL/mlb

Cc:

Don Blackburn Development Services

Allen Davies, Natural Resources

DOT PTV File



NOTICE OF PUBLIC HEARING FOR PETITION TO VACATE

Case Number: <u>VAC2003-00055</u>

TO WHOM IT MAY CONCERN:

Notice is hereby given that on the ___28th_day_of_October, 2003 @ 5:00 PM in the County Commissioners' Meeting Room, Old Lee County Courthouse, 2120 Main Street, Fort Myers, Florida, the Board of County Commissioners of Lee County, Florida, will consider and take action on a Petition vacating the public's interest in the easement, plat or portion of a plat legally described in the attached Exhibit "A".

Interested parties may appear in person or through a representative and be heard with respect to the Petition to Vacate.

Anyone wishing to appeal the decision made by the Board with respect to any matter considered at this meeting will need a record of the proceeding for such appeal, and may need a verbatim record, to include all testimony and evidence upon which the appeal is to be based.

A copy of the Petition to Vacate is on file in the Office of the Clerk of the Circuit Court of Lee County, Florida, Minutes Office, 2115 Second Street, Fort Myers, Florida.

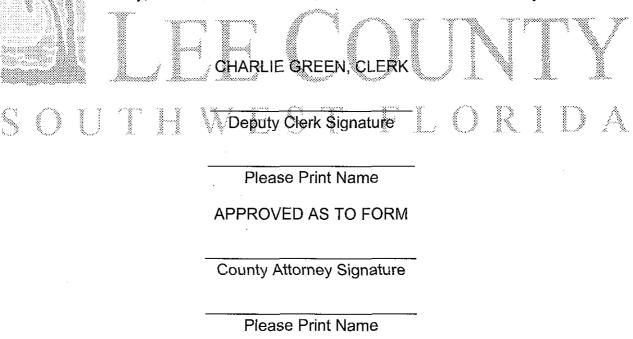


EXHIBIT A

PETITION TO VACATE VAC2003-00055

A legal description of the area proposed for vacation:

A Twelve-foot wide Drainage and Public Utility Easement centered on the common lot line between Lots 1 and 2, Block 27, Unit 8, a subdivision of Lehigh Acres, as recorded in Plat Book 27 at Page 171 of the Official Public Records of Lee County, Florida, LESS and EXCEPT the Northwesterly Six-feet and the Southeasterly Six-feet thereof.

EXHIBIT A

TO SET PUBLIC HEARING RESOLUTION NO. FOR PETITION TO VACATE Case Number: VAC2003-00055 WHEREAS, a Petition to Vacate was filed with the Board of County Commissioners; and WHEREAS, the Petitioner seeks to abandon, discontinue, close or vacate a portion of a plat, easement, parcel or right-of-way legally described in the attached Exhibit "A". WHEREAS, under Florida Statute and the Lee County Administrative Code, the Board must hold a Public Hearing in order to grant a vacation affecting a public easement, public right-of-way or platted lands. BE IT THEREFORE RESOLVED by the Board of County Commissioners of Lee County, Florida, as follows: 1. A Public Hearing on Petition to Vacate No. VAC2003-00055 _ is set for the in the Lee County Commission Chambers. A Notice of Public Hearing on this Petition to Vacate will be published in accordance with the Lee County Administrative Code. THIS RESOLUTION passed by voice and entered into the minutes of the Board of County Commissioners of Lee County, Florida this BOARD OF COUNTY COMMISSIONERS OF ATTEST: CHARLIE GREEN, CLERK LEE COUNTY, FLORIDA Deputy Clerk Signature Chairman Signature Please Print Name Please Print Name APPROVED AS TO FORM County Attorney Signature

Please Print Name

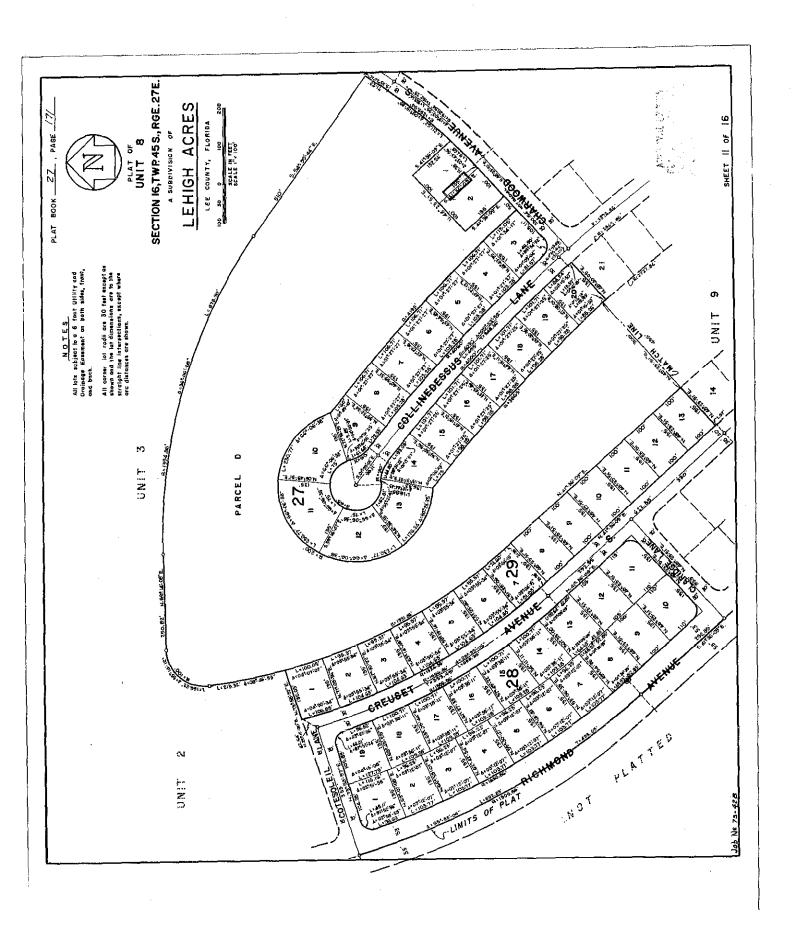
EXHIBIT A

PETITION TO VACATE VAC2003-00055

A legal description of the area proposed for vacation:

A Twelve-foot wide Drainage and Public Utility Easement centered on the common lot line between Lots 1 and 2, Block 27, Unit 8, a subdivision of Lehigh Acres, as recorded in Plat Book 27 at Page 171 of the Official Public Records of Lee County, Florida, LESS and EXCEPT the Northwesterly Six-feet and the Southeasterly Six-feet thereof.

EXHIBIT A



September 17, 2003

Re: Petition to Vacate Case No. VAC2003-00055 Located at 640 Charwood Avenue South Lehigh Acres, Florida

Dear Pete Eckenrode,

The purpose for this Drainage and Public Utility Easement vacation is to construct a single family residence on the combined lots.

Sincerely,

Petitioner Signature

Petitioner Signature



