Lee County Board Of County Commissioners **Agenda Item Summary**

Blue Sheet No. 20030932

1. REQUESTED MOTION:

ACTION REQUESTED: Approve acceptance of the maintained right-of-way map and maintenance affidavits for Laurel Drive between the northeasterly right-of-way line of US 41 and the north line of Block 73, Suncoast Estates unrecorded, a distance of 1.252 miles.

WHY ACTION IS NECESSARY: Laurel Drive has never been surveyed and right-of-way maps have never been filed.

WHAT ACTION ACCOMPLISHES: Enters into public record the location and width of right-of-way of Laurel Drive in Sections 26 and 27, Township 43 south, Range 24 East.

2. DEPARTMENTAL CATEG		3. MEETING DATE:
COMMISSION DISTRICT #	£4 C9B	08-26-2003
4. <u>AGENDA</u> :	5. <u>REQUIREMENT/PURPOSE</u> :	6. <u>REQUESTOR OF INFORMATION</u> :
X CONSENT	(Specify) × STATUTE § 95.361	A. COMMISSIONER
ADMINISTRATIVE	ORDINANCE	B. DEPARTMENT Transportation
APPEALS	ADMIN. CODE	C. DIVISION
PUBLIC	OTHER	BY: Scott M. Gilbertson
WALK ON		
TIME REQUIRED:		
7 BACKCROUND:		

Laurel Drive is a well traveled road that serves the Suncoast Estates community, the elementary school off Garden Street, several other county maintained roads, numerous homes and a mobile home park.

Florida Statute 95.361 permits the county to declare that title to the road has been vested in the county when a map showing the lands so maintained as a right-of-way has been filed in the Office of the County Clerk. Lee County has maintained Laurel Drive in excess of the statutory requirements. The Department of Transportation recommends approval of the right-of-way maps and maintenance affidavits for recording.

8. MANAGEMENT RECOMMENDATIONS:

9. RECOMMENDED APPROVAL:

Director	or Contracts	Resources	Other	County Attorney		(Ufrer	Services 8/13/03		County Manager
87/3	NA ION ACTIO	NA		10 2 2 3 3 5 5 5 5 5 5 5 5 5 5 5 5 5 5 5 5	OA RYglir	OM S COO'S	Risk Sur-(03	89/1/g	XX thulow

APPROVED	
DENIED	Rec.
 DEFERRED	Date:
OTHER	Time:

RECEIVED BY COUNTY ADMIN PORWARDED TO:

S:\DOCUMENT\Blue Sheet\2003\Acceptance of ROW map Laurel Drive.doc

Maintenance Affidavit

Section: 26, 27, TWP. 43-S, RGE. 24-E

County Road: Laurel Drive County: Lee Right of Way Project:

AFFIDAVIT

STATE OF FLORIDA COUNTY OF LEE

Before me, the undersigned authority, personally appeared Bruce W. Stark, whose address is 906 SE 15th Street, Cape Coral, FL 33990, who after being sworn, deposes and says:

That he has been employed by the County of LEE for the past 14 years, and is now employed by said LEE COUNTY as Maintenance Supervisor;

The deponent knows and verily says that LEE COUNTY, through its employees and contractors, has maintained Laurel Drive in LEE COUNTY for the continuous widths as measured at right angles to the road centerline, viz:

FROM	TO	WIDTH	LOCATION WITH REFERENCE
STATION	STATION	MAINTAINED	TO EXISTING ROAD CENTER
101+24.91	158+36.89'		
		Min. 52.10'	According to LEE CO. DOT right-
		Max. 84.85'	of-way map attached hereto and made a part hereof.
(Length - 1.0	08 Miles)		•

and that such maintenance by said LEE COUNTY has been continuous for the period of time

from 1989 to 2003.

Sworn to and subscribed before me

BEUNETT

this 2974 day of MAY

A.D. 2003.

STATE OF FLORIDA

QOUNTY OF LEE

YARGARET

NOTARY PUBLIC

State of Florida at Large

Printed Name of Notary Public

My Commission Expires:

This instrument prepared by: Arthur W. Parsons, County Surveyor Lee County Department of Public Works (The foregoing instrument was) (acknowledged before me by)

(Bruce W. Stark


(who has produced a Fla (DRIVER'S LICENSE

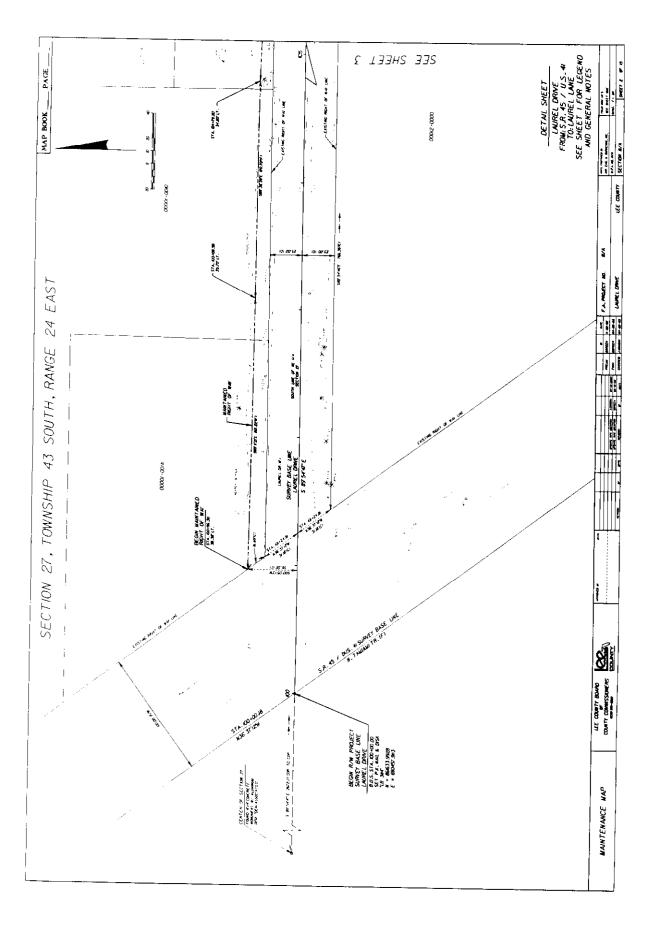
(No. \$367-079-49-256-7

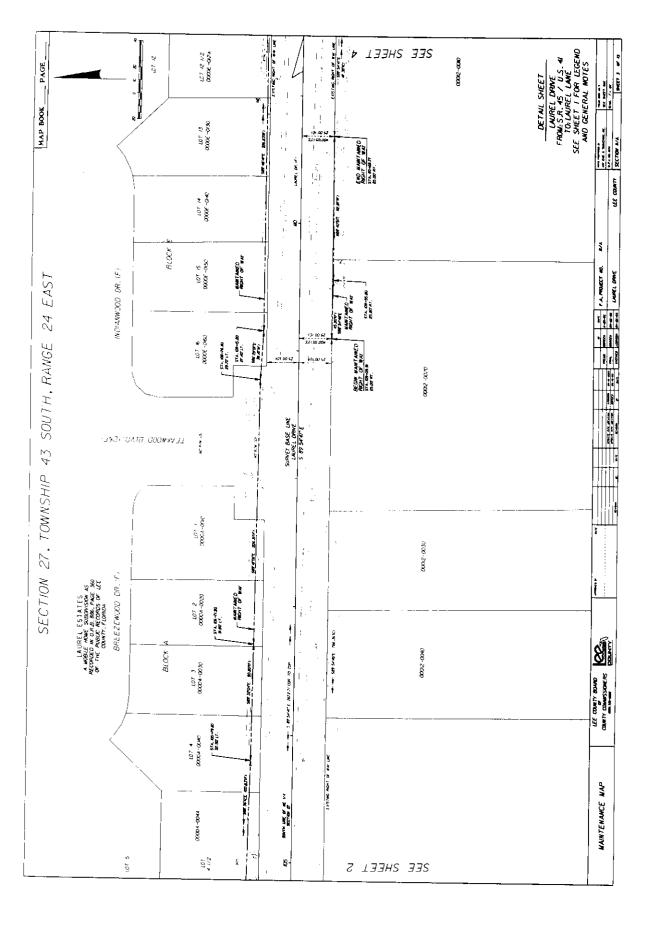
(and who did take an oath.

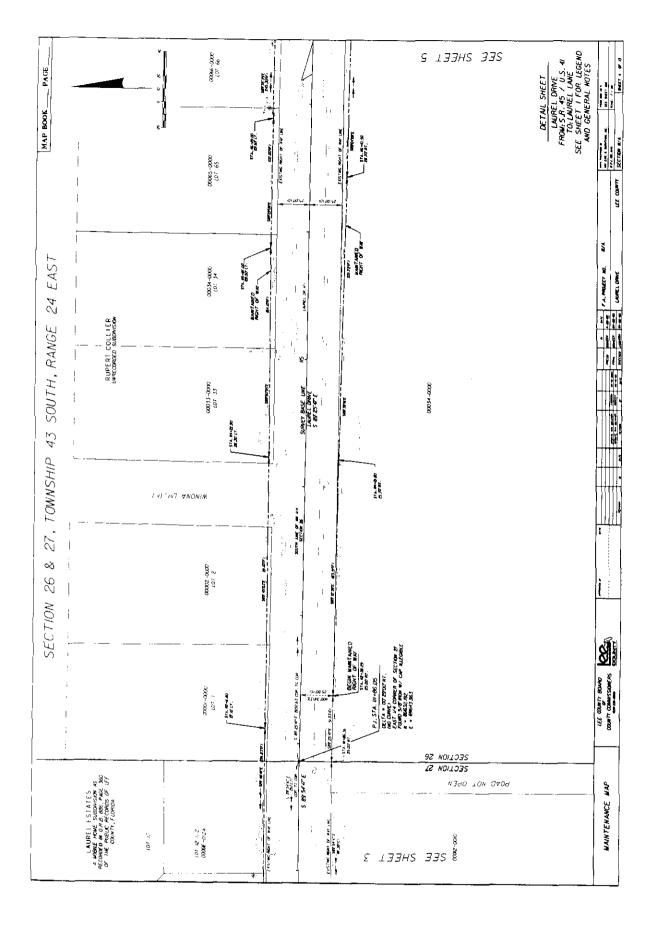
MARGARET L BENNETT Y COMMISSION # DD 013441

EXPIRES: July 29, 2005



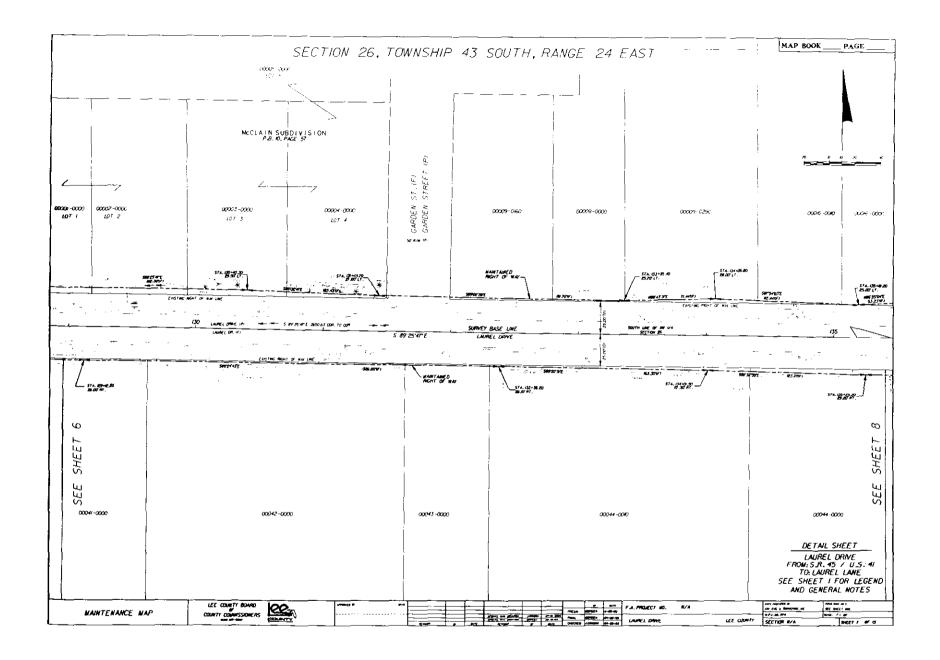


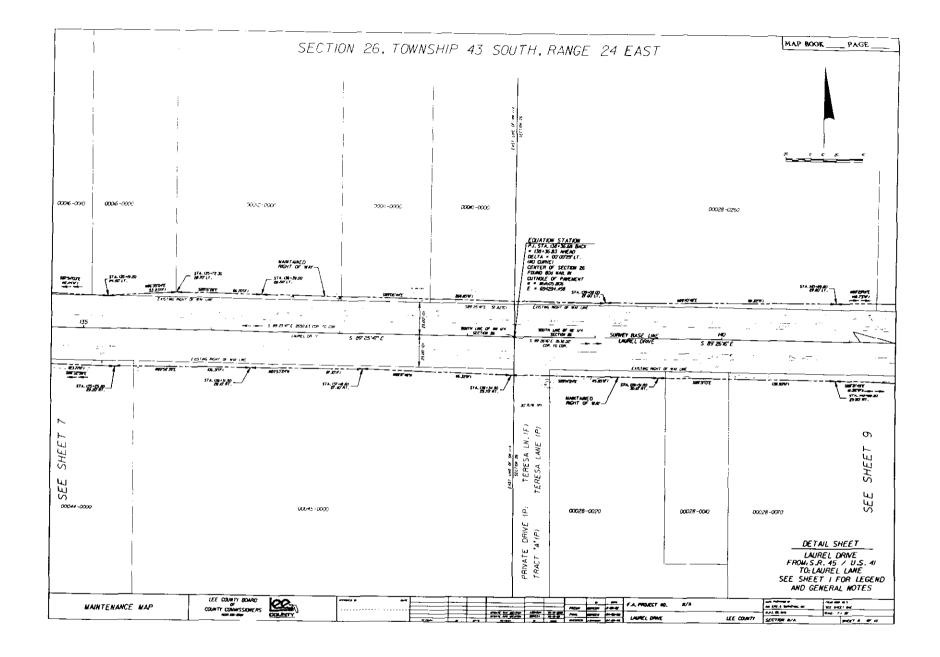


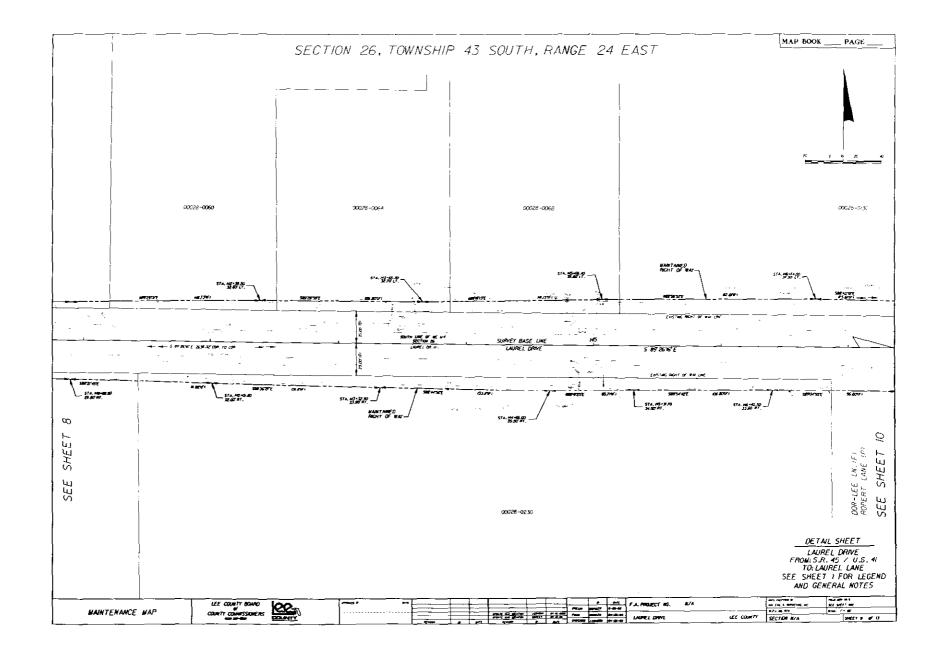



MAP BOOK PAGE	2000000C	10.00 m of	9 LEEL 6	DETAIL SHEET LAIREL DANE FROM: SEE SHEET I FOR LEEKND AND GENERAL HOTES AND GENERAL HOTES
E 24 EAST	xxx-23xe	THE PARTY OF THE P	Claration Comments	20036-6000
43 SOUTH, RANSE		100 to 10	00000 000cc	360-5000
SECTION 26, TOWNSHIP	000-+7000	20 341 2590 23485	000 300 300 300 300 300 300 300 300 300	1 1 1 1 1 1 1 1 1 1 1 1 1 1 1 1 1 1 1 1
; !	(3) 15 QNQ335 N	And we to the second se	20035-0000	Schwarz Stawarz (1972) 377
	99 ID		+ 133HS 33\$	WANTEHANCE UAP

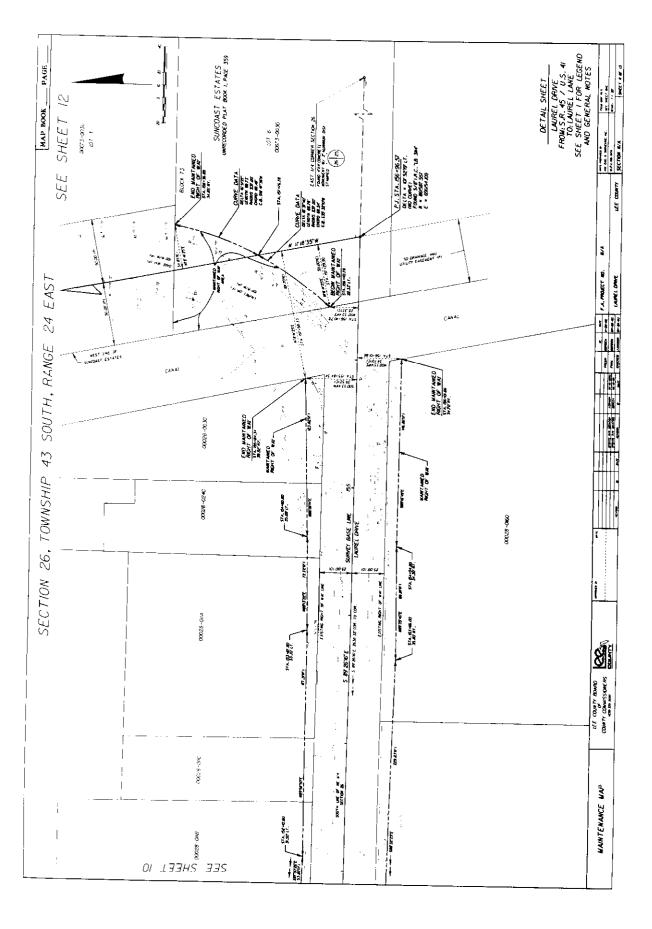
MAP BOOK PAGE	NOTS IN SUBDIVISION SECOND SAME ST	And the second s	A SEE SHEET 7	LEC COMPT LECTOR 21 LANGEL DONE FROM: S.R. 45 / U.S. 41 TOLLANGEL LOS LEGEND AND GENERAL NOTES LECTOR 21 LECTOR 21
, RANGE 24 EAST	2000 9 000	COLOR CE TO THE WAY OF THE PARTY OF THE PART	0200-61000	
	.com-com	SUMPER BASE UME	96	
CTION 26, TOWNSHIP 43 SOUTH, RANGE	.2000 - 30000	S BY SS CF E	AO-61000	
)3S	.0001000	The second state of the se	our-8000	WAP COUNT COMET BAND COUNTY
		3 O O O O O O O O O O O O O O O O O O O	S 133HS 33S	WANTEHANCE WAP

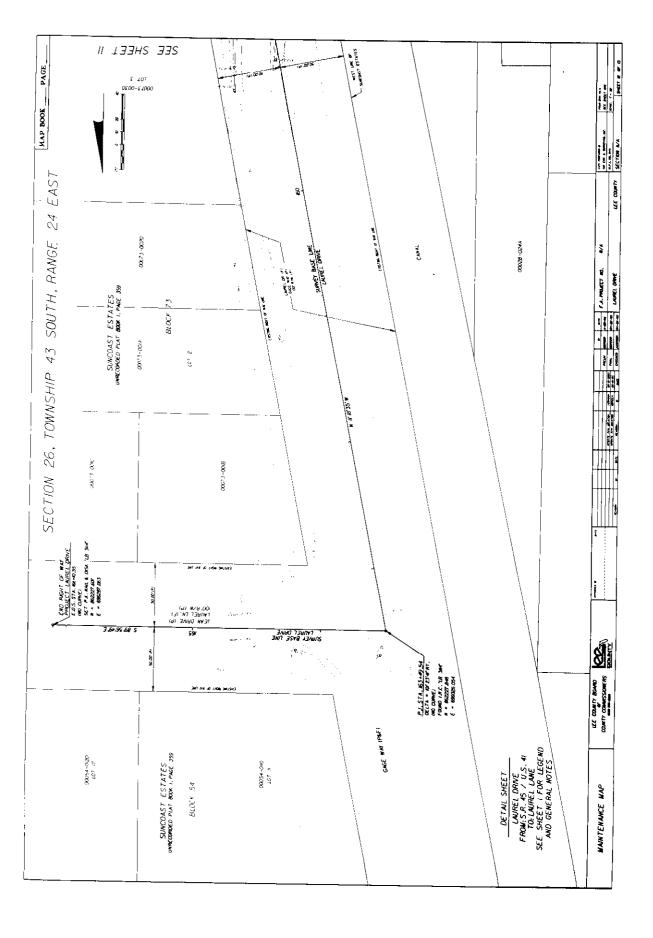















Construction Affidavit

Section: 26, 27 Twp. 43 S, Pge. 24 E

County Road: <u>Laurel Drive</u>
County: <u>Lee</u>
Project: <u>Right of Way</u>

AFFIDAVIT

STATE OF FLORIDA COUNTY OF LEE

Before me, the undersigned authority, personally appeared <u>Randy P. Cerchie</u>, whose address is 411 SE 17th Street, Cape Coral, FL 33990, who after being sworn, deposes and says:

That he has been employed by the County of LEE for the past 13 years, and is now employed by said LEE COUNTY as Construction Manager;

The deponent knows and verily says that LEE COUNTY, through its employees and contractors, has maintained <u>Laurel Drive</u> in LEE COUNTY for the continuous widths as measured at right angles to the road centerline, viz:

FROM STATION	TO STATION	WIDTH MAINTAINED	LOCATION WITH REFERENCE TO EXISTING ROAD CENTER
101+24.91	158+36.89'	Min. 52.10' Max. 84.85'	According to LEE CO. DOT right- of-way map attached hereto and made a part hereof.
(Length - 1.0	8 Miles)		•

and that such maintenance by said LEE COUNTY has been continuous for the period of time from 1990 to 2003 and re-paving and re-construction was on about 1983 to 1984 and 1987 to 1988.

Sworn to and subscribed before me this 30th day of May

A.D. <u>2003</u>.

STATE OF FLORIDA COUNTY OF LEE

NØTARY PUBLIC

State of Florida at Large Karleen A. Behnens

Printed Name of Notary Public My Commission Expires: ____

This instrument prepared by: Arthur W. Parsons, County Surveyor Lee County Department of Public Works (The foregoing instrument was)
(acknowledged before me by)
(Randy P. Cerchie)
(who has produced a Florida.)
(DRIVER'S LICENSE)
(No. C620-735-57-163-O)
(and who did take an oath.)





E. ATTENTION IS DIRECTED TO THE FACT THAT THESE MAPS MAY MAKE BEEN ALTERED IN SIZE OF REPRODUCTION, THIS WAST BE CONSIDERED WHEN ORTHING SEMED DATA.

3. THE EFFECTS OF ROMEINE MIST BE CONSIDERED WHEN USING THIS WAR, STHEFMISS, ALL DISTRICES AND BE IMMES ARE CALCULTED WITH AMBOLAR DATA BEING HOUNDED TO THE REAREST SECOND.

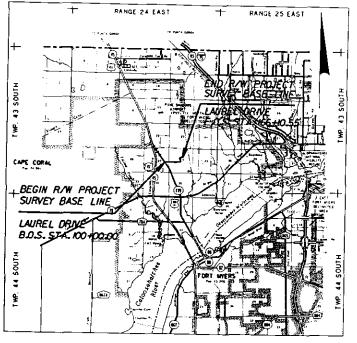
6. THE SECTION AND CHARTER SECTION CONNERS DEPICTED MERCUN AND BASED WITH A ROUT OF WAY WAR OF U.S. 4 PREPARED BY DEW & ASSOCIATES, MC.

T, THE LOCATION OF THE MAINTAINED PLAY LINES DEPICTED HEREOW APE, BASED OF PELD LOCATED WOOD LATTES THAT WERE SET UNDER THE DIRECTION OF ART PARSONS, PLS. LEE COURTY SURVEYOR.

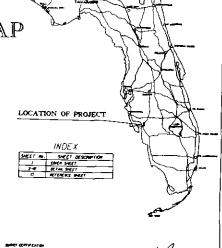
<u>LEGEND</u> ATTENDED AND ADDRESS OF THE STATE OF THE STA -SHAM OR REPUBLICADA POST MATERIAL SANS PROPERTY AND *** THE UP CHITIS NO 100

LEE COUNTY DEPARTMENT OF TRANSPORTATION MAINTAINED RIGHT OF WAY MAP LAUREL DRIVE

LEE COUNTY, FLORIDA LENGTH: 1.252 MILES



LOCATION MAP (NOT TO SCALE)



MAP BOOK __

_ PAGE

THIS IS TO CERTIFY THAT THIS MAY CONSISTING OF SHEETS MANUFACED LITHUL ID.
CONSTITUTES A TRUE COME OF THE OFFICIAL MONTH OF HE MAY SHOWN BOUTTON AND
SHEETS IF THE CHARMINESS OF THIS PROSPORTION OF LIFE CONTY, FORM THE A
PROTECT OF A COUNTY PLAN DECARTED WIFE COUNTY, AND DESCRIPTED LITHUEL CONTY, AND DESCRIPTED LITHUEL COUNTY, AND DESCRIPTE

AFTEST

MAPS PREPARED BY:

AIM ENGINEERING & SURVEYING, INC. 5300 LEE BOULEVARD LEHIGH ACRES, FLORIDA 33971 /**-800-22**6-4569 LB NO. 3114

COVER SHEET LAUREL DRIVE FROM: S.R. 45 / U.S. 41 TO: LAUREL LANE

MAINTENANCE MAP

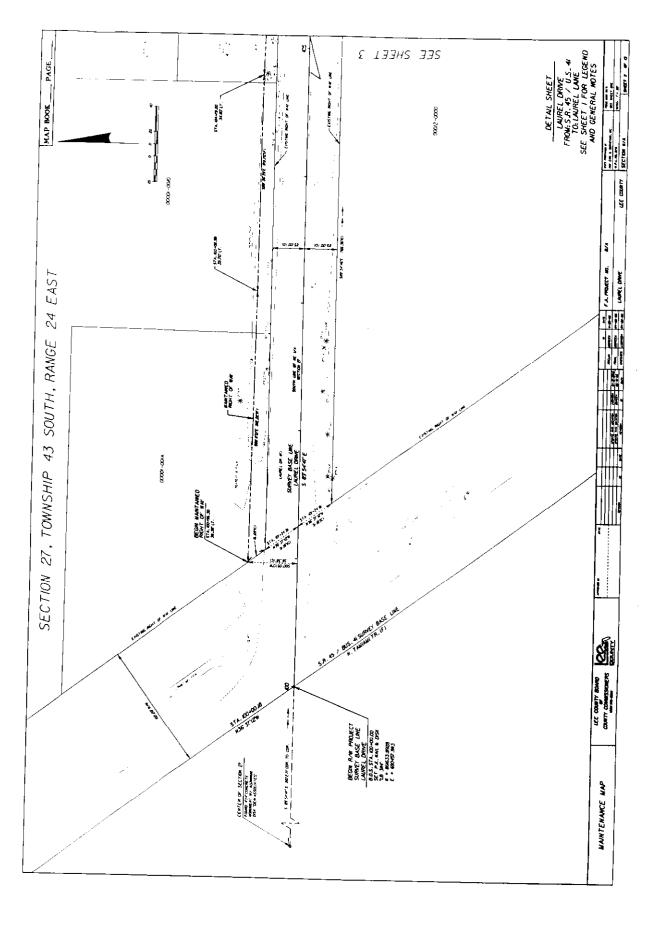
COUNTY COMMESSIONERS

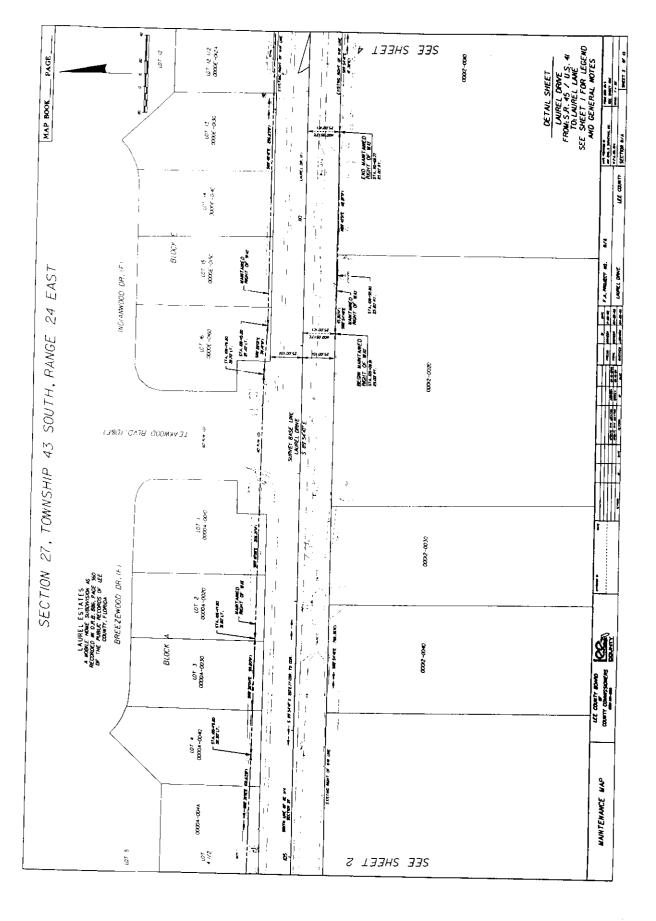
PALK TREE

metry (m.m.s) F.A. PROJECT NO. S/A LAUREL DAWE

SECTION N/A

SHEET 18 13

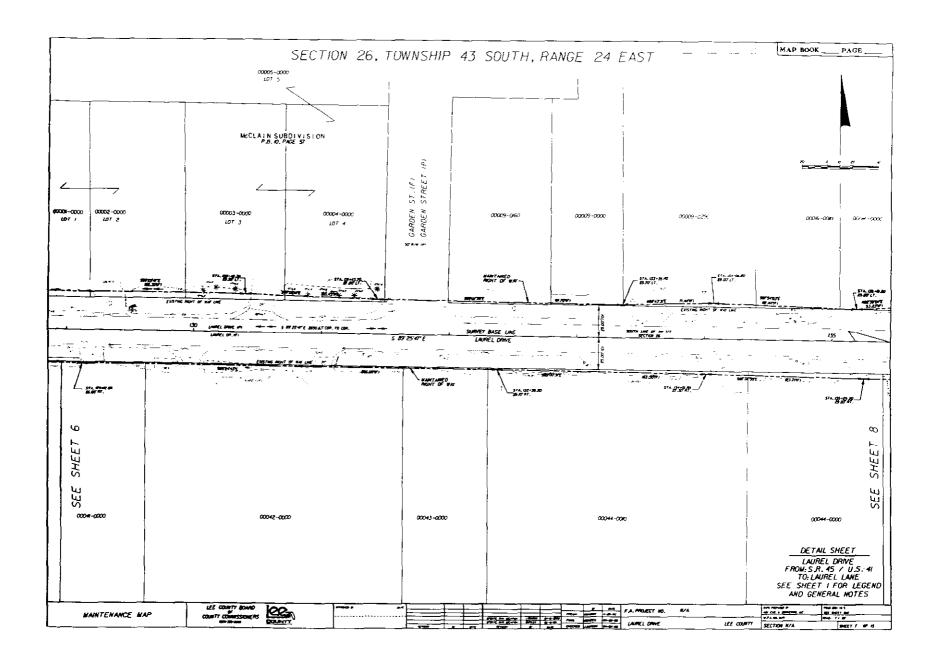




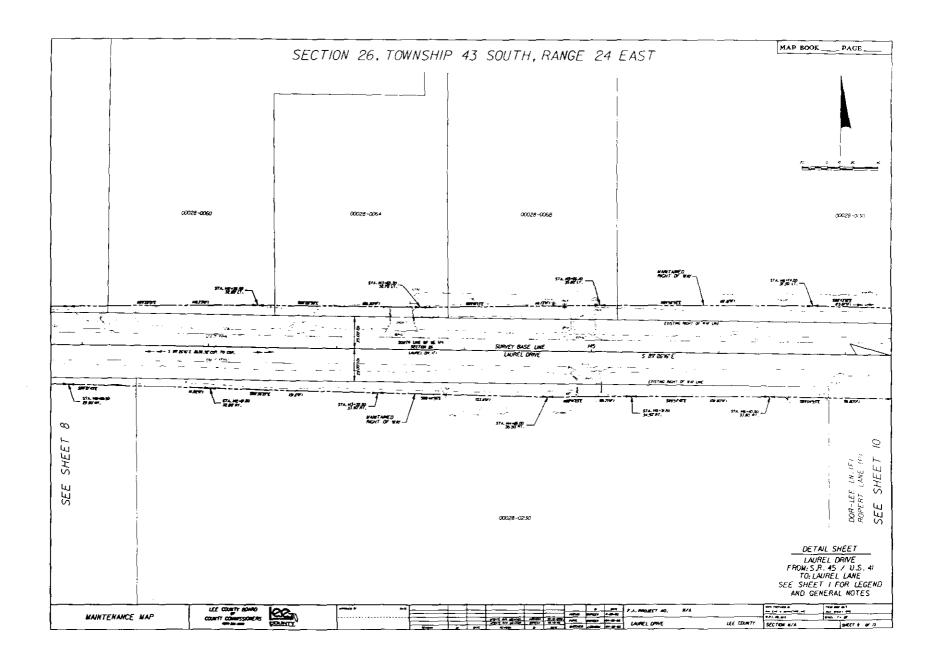
MAP BOOK PAGE			0008-000 0008-000;	Transfer of the first of the fi		S 133HS 33S	DETAL SHEET LAUREL ORNE FROM.S.R. 45 / U.S. 41 TO. LAUREL LANE SEE SHEET I FOR LEGENO AND GENERAL NOTES LEE CORPT SECTION NA SECTIO
SOUTH, RANGE 24 EAST	RUPERT COLLIER		AF 107 2000-11000		Ma. 50, 150W Caber servi		
& 27, TOWNSHIP 43 SOUT.		(F)	YNONIM	3.05.65 3.05.1305 3.07.13005 3.07.13005 3.07.13005 3.07.13005	Transfer and a state of the sta	000-+(000	
SECTION 26			0000-0000 (07 i (07 2	16.00 Transmitter (16.00 Transmitter) (16.00 T	SECTION WASTANCE OF THE SECTION WASTANCE OF THE SECTION WASTANCE OF THE SECTION WASTANCE OF THE SECTION OF THE		CONST. CO
	LAUREL ESTATES A MORE AND SAMPLES A A MORE AND SAMPLES AND SAMPLES AND OF THE PROCESSOR OF LEE OF THE PROCESSOR OF LEE COUNTY, LURGAR	\$ 19	00000-024 00000-024	The second secon	E 133HS	8 SEE	WAINTENANCE WAP

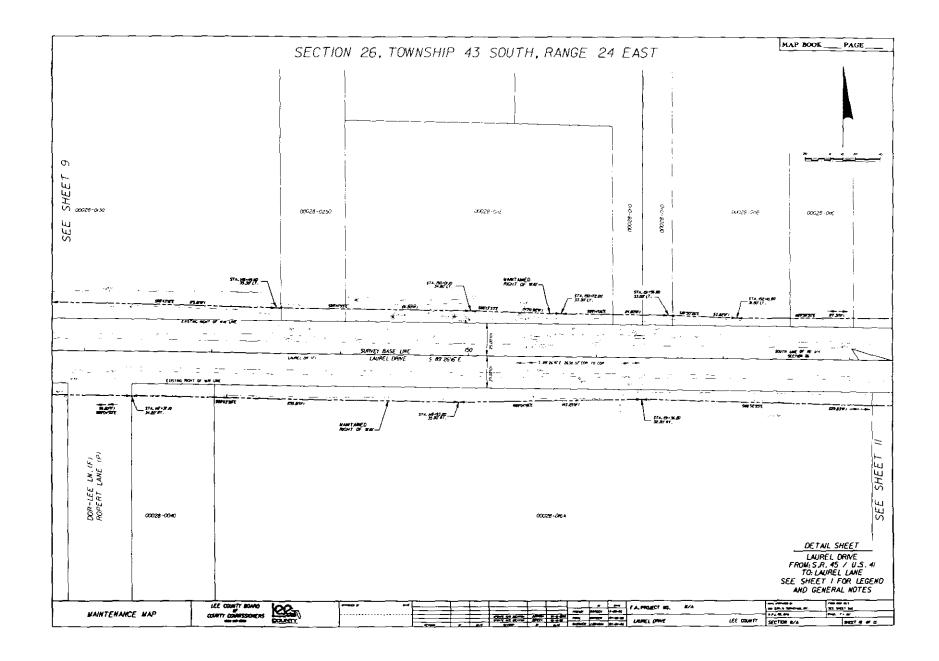
MAP BOOK PAGE	2 2	2000-22000 0000-2000	THE PART SHEET DETAIL SHEET LUMBEL DRIVE FRUITS AND SHEET TO LUMBEL DRIVE TO LUMBEL DR	SEE SHEET I FOR LEGEND AND GENERAL NOTES AND GENERAL NOTES AND COMMAND AND AND AND AND AND AND AND AND AND
VGE 24 EAST		3020-22000	See Service Resulting Name of Service See Servic	to men (AMC) (AMC)
IIP 43 SOUTH, RANGE		2000-5200C	41 - 1 - 1 - 1 - 1 - 1 - 1 - 1 - 1 - 1 -	1
SECTION 26, TOWNSHIP		000-1200	00035-0000 SEED ON THE PROPERTY OF THE PROPERT	las d Anapas
Š	(3).12 QW	0238 . N	OCCU- SECOLO CONTROL DE LA CON	COUNTY CONSTRUCTOR STATEMENT STATEME
		99 101 99 101	* 133H\$ 33S	MANTENANCE WAP

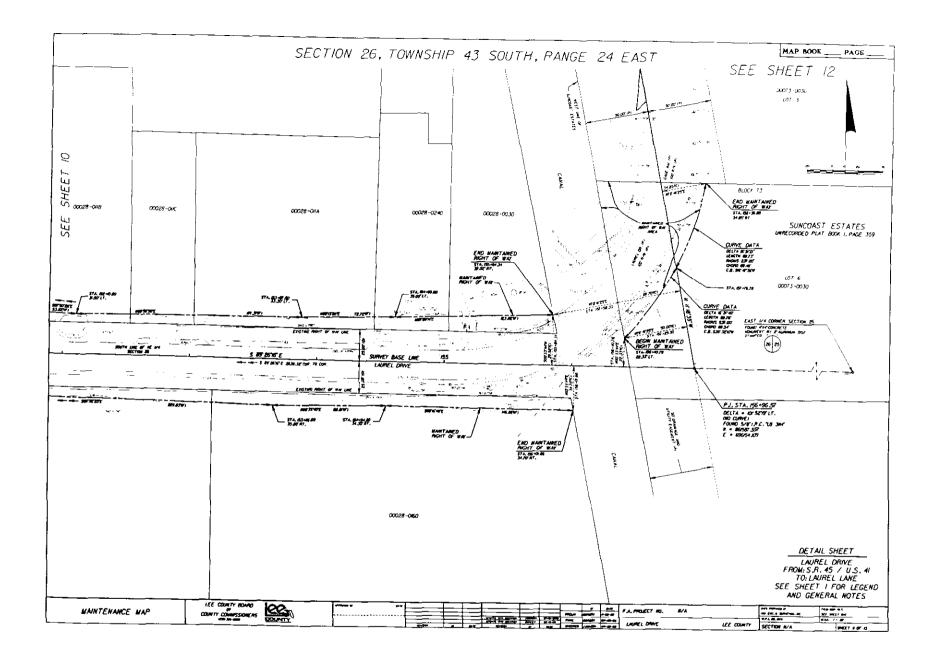
MAP BOOK PAGE	NOTE TO THE STATE OF THE STATE		2 133HS 33S	DETAIL SHEET LAUREL DANE FROMS R. 45 / U.S. 41 ROLLAMREL LAURE SEE SHEET I FOR LEGEN AND GENERAL NOTES THE SHEET I FOR LEGEN AND GENERAL NOTES THE SHEET I FOR LEGEN THE SHEET I
NGE 24 EAST	2000-2000	TO SEE THE SEE	0270-451000	THE PARTY ST. CA. PRINTER ST. CAS. THE PARTY ST. CA. PRINTER ST. CAS. THE PARTY ST.
SECTION 26, TOWNSHIP 43 SOUTH, RANGE	000-1000	3/16 13/07) 3/16 13/07) 3/17 13/07 13/07) 3/16 13/07)	0,007-87000	
SECTION 26, 7	2007- 4000	Active Maria of the first of th	2200- A (020	Traco
	000 .02000	A STATE OF THE STA	S T33HS 338	LANTENANCE UAP COMPTONS

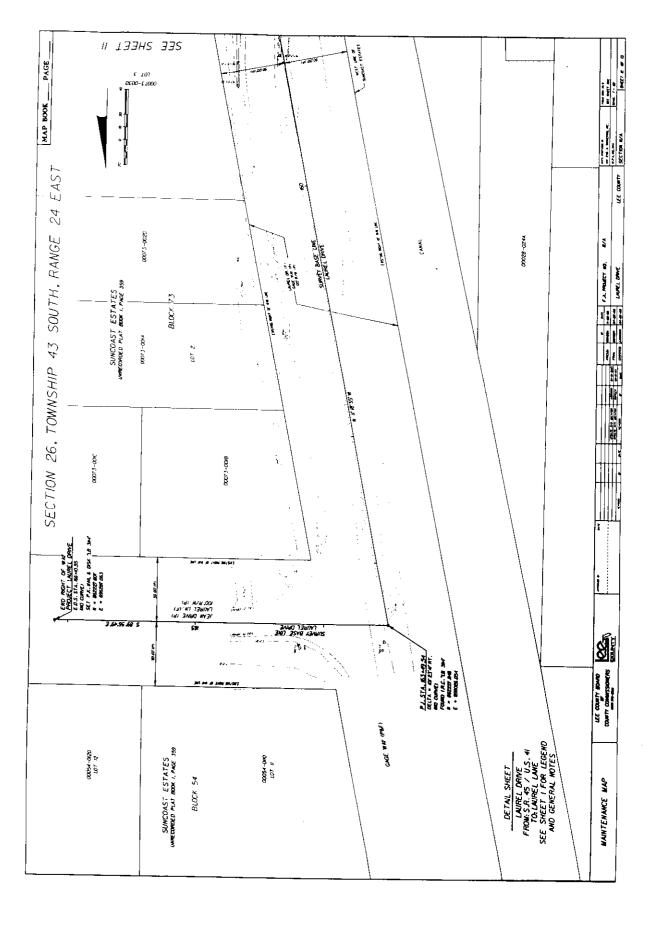


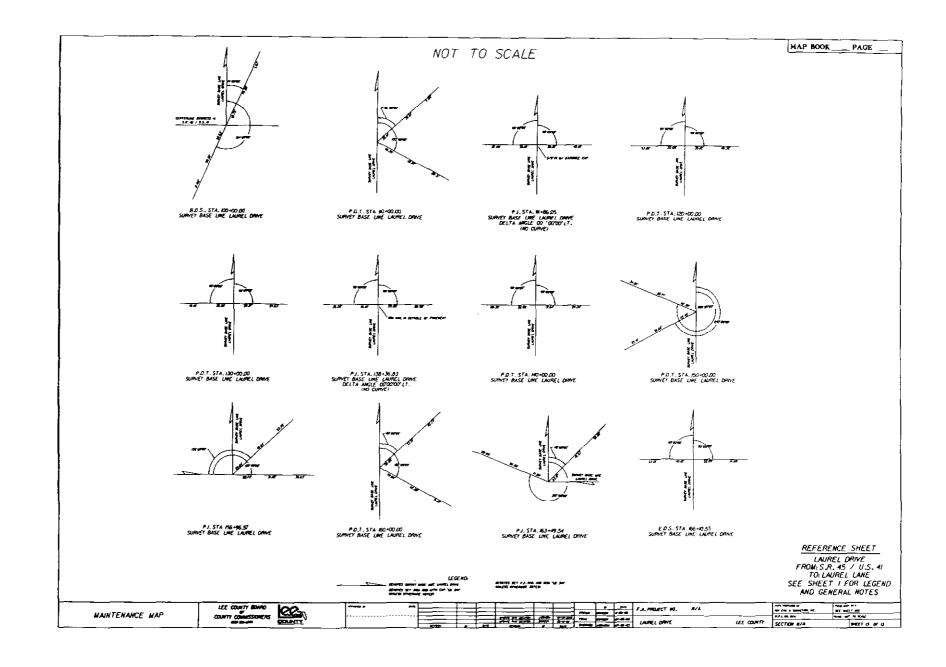
MAP BOOK PAGE	* * * * * * * * * * * * * * * * * * *		The state of the s	DETAL SHEET LWIREL DANE FROM: SX, 45, 4, 15, 4, 170. LUNGEL LANE SEE SHEET LAUREL LANE SEE SHEET MAIN GENERAL ANTEGENO MAIN GENERAL A	CE CORD. DUTTING AND
RANGE 24 EAST		C980- #2000	THE STATE OF THE S	000- e2000	25.0 340, 25.0 12.0 12.0 12.0 12.0 12.0 12.0 12.0 12
CTION 26, TOWNSHIP 43 SOUTH, RANGE	18 40128 18 44 20 Jun 1599	2000-10000	MATTER 11.	10, in a proper of the property of the prope	2 100 100 100 100 100 100 100 100 100 10
SECTION 2		000%	The last of the la	∞.59000	CORRECT COMPANY SOURCES CHARACTER COMPANY COMP
		000e-0000 000e-0000	Trees of the state	2 133HS 33S	HAINTENANCE MAP











Maintenance Affidavit

Section: 26, 27, TWP, 43-S, RGE, 24-E

County Road: Laurel Drive County: ___ <u>Lee</u> Right of Way Project:

AFFIDAVIT

STATE OF FLORIDA **COUNTY OF LEE**

Before me, the undersigned authority, personally appeared HOWARD MEYERS, whose address is 23239 Bark Avenue, Port Charlotte, FL 33908, who after being sworn, deposes and says:

That he has been employed by the County of LEE for the past 14 years, and is now employed by said LEE COUNTY as Maintenance Crew Leader;

The deponent knows and verily says that LEE COUNTY, through its employees and contractors, has maintained Laurel Drive in LEE COUNTY for the continuous widths as measured at right angles to the road centerline, viz:

FROM	TO	WIDTH	LOCATION WITH REFERENCE
STATION	STATION	MAINTAINED	TO EXISTING ROAD CENTER
101+24.91	158+36.89		
		Min. 52.10'	According to LEE County DOT Right-
		Max. 84.85'	of-Way Map attached hereto and made a part hereof.
(Length - 1.0	8 Miles)		

and that such maintenance by said LEE COUNTY has been continuous for the period of time from 1989 to 2003.

Sworn to and subscribed before me

this 29th day of May

A.D. 2003.

STATE OF FLORIDA

COUNTY OF LEE

NOTARY PUBLIC

State of Florida at Large

MARGARET L. BENNETT Printed Name of Notary Public

My Commission Expires:

This instrument prepared by: Arthur W. Parsons, County Surveyor Lee County Department of Public Works (The foregoing instrument was)

(acknowledged before me by)

(HOWARD MEYERS (who has produced a Fla.

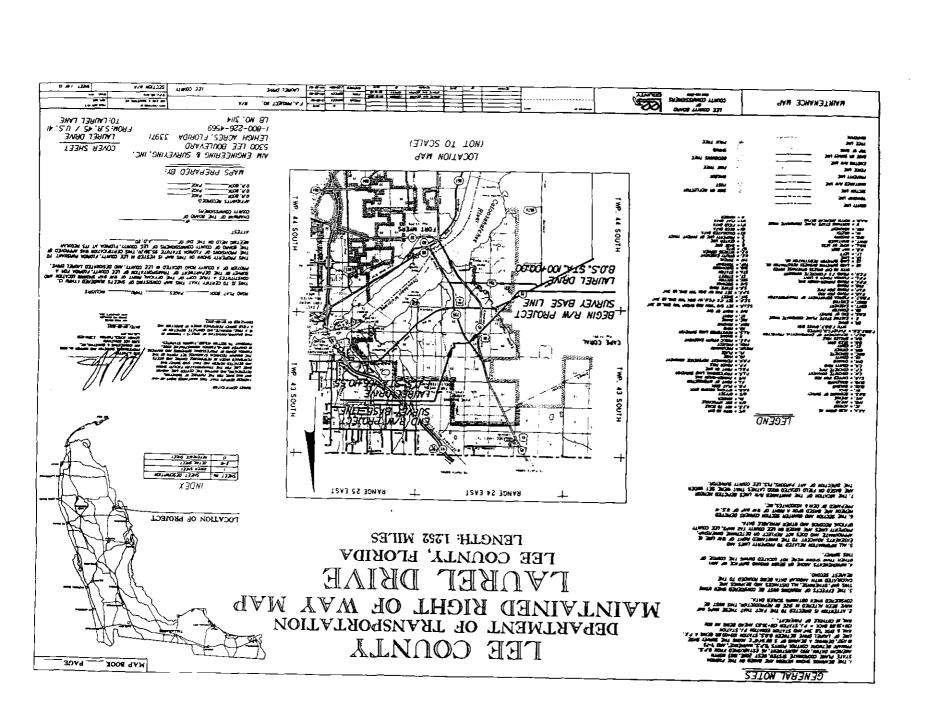
(DRIVER'S LICENSE

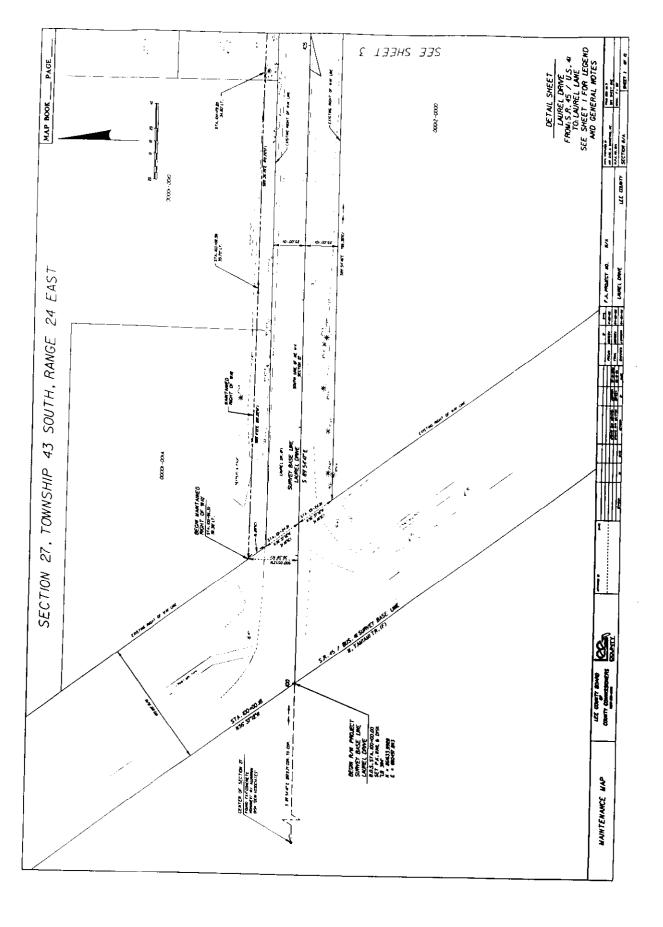
(No. M620-322-42-457-0

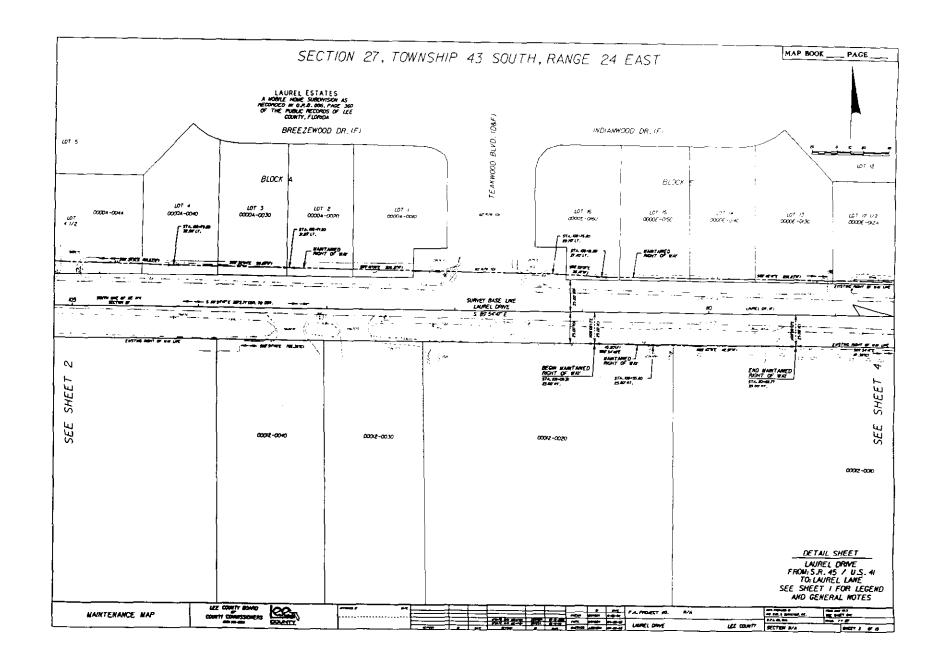
(and who did take an oath.

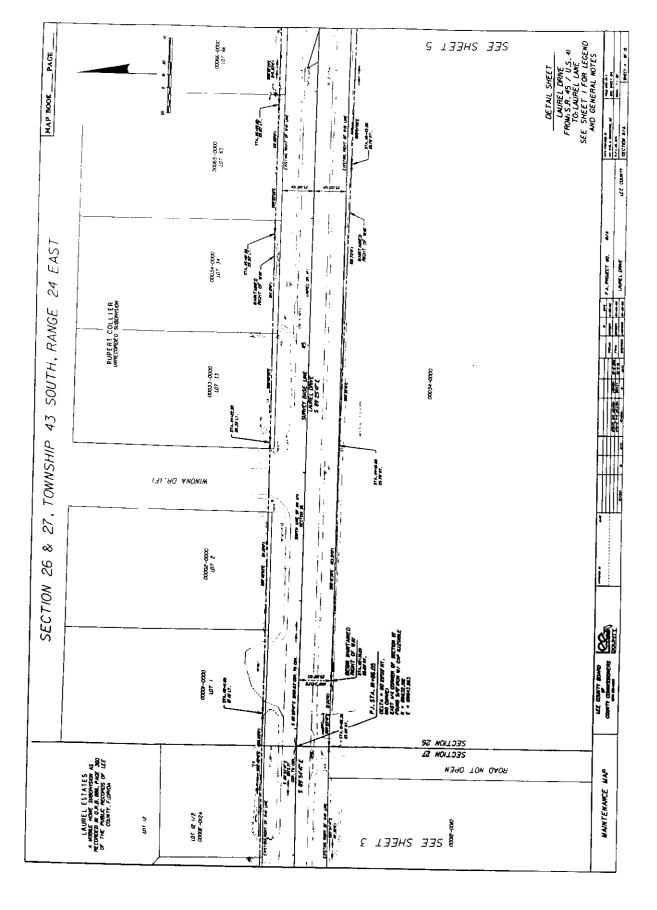
MARGARET L. BENNETT MY COMMISSION # DD 013441

EXPIRES: July 29, 2005









MAP BOOK PAGE		000-2000 0000-0000	DETAIL SHEET LUMREL DAY FROM: S.B. 45 / U.S.41 COMMENT OF MARKET C	AND GENERAL MOTES THE COURT SECTOR WAS SECTOR FOR SEC
3E 24 EAST		300-72000	Total G we want of the state of	2 MO (2000) 1 MO (
43 SOUTH, RANGE		000-55000	5 8 8 8 9 9 9 9 9 9 9 9 9 9 9 9 9 9 9 9	
SECTION 26, TOWNSHIP		00054-0000	131.3VA VNOWRAH	
	(3) '1S QMO	W SE0	The state of the s	COUNTY COMMENTS COUNTY CO
		00056-0000 LOT 66	<i>▶</i> 133HS 33S	WANTENANCE WAP

COST ON SECTION 26, TOWNSHIP 43 SOUTH, RANGE 24 EAST COST ON SECTION 26, TOWNSHIP 43 SOUTH, RANGE 24 EAST COST ON SECTION 26, TOWNSHIP 43 SOUTH, RANGE 24 EAST COST ON SECTION 26, TOWNSHIP 43 SOUTH, RANGE 24 EAST COST ON SECTION 26, TOWNSHIP 43 SOUTH, RANGE 24 EAST COST ON SECTION 26, TOWNSHIP 25, TOWNSHIP 25, TOWNSHIP 25, TOWNSHIP 26, T	MAP BOOK PAGE	MOL SIGN SUBOLATION	About And	2 133HS 33S	DETAIL SHEET LAUREL DRIVE FRANS S. 45 / U.S. 4 TOLLAUREL LAWE SEE TOLLAUREL LAWE SEE SHEET I FOR LEGEN AND GENERAL MOTES CONTRACTOR OF THE SECOND STATES CONTR
COOP-6000	24	000e-0000	Control of the second of the s	azar-sicao	1.11
COOP-6000	OWNSHIP 43 SOUTH, R	000r-000	THE TOTAL CHAPTER STATE OF THE TOTAL CHAPTER STA	OVO-6(OO)	
COO-6000	SECTION 26, T		The state of the s		3
00070-0000 00017-0000			The same of the sa		MANTENANCE MAP CONTRONT BOW

