,		LEE CO				COMMISS	SIONERS RILIE SI	HEET NO:	20030488
1. REQUESTED MO	OTION	<del></del>	AGENI	DA ITEM	SUIVINIA	<u> </u>	DLUE 31	IEET NO.	20030400
ACTION REQUEST common lot line bet _5:00 p.m. on the		petition V/ and 20, Blo of <u>June</u>	AC2003-0 ock 14, Ur	0016 to s nit 2, Leh _ , 2003.	vacate igh Acr	a twelve-fe es and ad	oot Public Utility E opt a Resolution s	asement ce etting a Pul	entered on the olic Hearing for
WHY ACTION IS N public utility easer future utility requir	ECESSARY: The nent will not rement.	Fo constru alter exist	ct a Single ti <b>ng utiliti</b>	e Family ies and t	Home :he eas	in the cent ement is	ter of the two lots. not necessary to	The vacat accommo	ion of the date any
WHAT THE ACTIO	N ACCOMPLI	SHES: Se	ts the time	e and da	te of th	e Public H	learing.		
2. DEPARTMENTAL CATEGORY:  COMMISSION DISTRICT #_5  C4A					3. MEETING DATE: 05-13-2003				
4. AGENDA  X CONSENT  ADMINISTRATIVE  APPEALS  PUBLIC  TIME REQUIRED:	x CONSENT ADMINISTRATIVE APPEALS PUBLIC  (Specify) STATUTE ORDINANCE X ADMIN. CODE 13-1						6. REQUESTOR OF INFORMATION:  A. COMMISSIONER  B. DEPARTMENT Community Development  O. DIVISION Development Services  Peter J. Eckenrode, Director		
LOCATION: The P 18, page 38. The sit Range 27 East.  Documentation pert There are no object Attached to this Blue Hearing.  8.MANAGEMENT R	aining to this Felions to this Pelie sheet is the F	Petition to Valition to Va	/acate is cate. Sta	available iff recomi	for vie	wing at the	e Office of Lee Ca Juling of the Public	ares. Hearing.	
							A to Have a second reason		. go in p gye a long
A	В	С	D	T E		PROVAL	F		G
A Department Director	Purchasing or Contracts	Human Rel.	Other	County Administration Attorney  County Administration  County Administration			County Manager		
June 1	N/A	N/A		1000 2000 4-24	J 53	187	9 M. Risk 12 1/03 4/24	GC Prulay	Mighon
10. COMMISSION ACTION:  APPROVED DENIED DEFERRED OTHER				Rec. b	COALLY 121/03 121/03 121/03	COUNTY / COUNTY / FORWARD	0:25 0:25		
IMR - April 18, 2003					(2)	71847.	The state of	y 500	

## PETITION TO VACATE

Petitioner(s), HIVI CITE SAINANKER - DELIC E SAINANKER JES

requests the Board of County Commissioners of Lee County, Florida, to grant this Petition to Vacate and states as follows:

- 1. Petitioner(s) mailing address, 1740 OK AND COURT DROVE JORY MILES 12 A STORY
- 2. In accordance with Florida Statute (F.S.) Chapter 177 and Lee County Administrative Code (LCAC) 13-1, Petitioner desires to vacate the public's interest in the easement, plat or portion of a plat legally described in the attached Exhibit "A".
- 3. A sketch showing the area the Petitioner desires to vacate is attached as Exhibit "B".
- 4. Proof Petitioner paid all applicable state and county taxes is attached as Exhibit "C".
- 5. Petitioner is fee simple title holder to the underlying land sought to be vacated.
- 6. Petitioner did provide notice to all affected property owners concerning the intent of this Petition in accordance with the LCAC 13-1.
- 7. In accordance with letters of review and recommendation provided by various governmental and utility entities, it is apparent if the Board grants the Petitioner's request, it will not affect the ownership or right of convenient access of persons owning other parts of the subdivision.

Wherefore, Petitioner respectfully requests the Board of County Commissioners adopt a Resolution granting the Petition to Vacate.

Respectfully Submitted,

By: <u>Philanelle Samuelle</u>
Petitioner Signature

ANTOMOTIC CHIVECKIEL

Printed Name

Petitioner Signature

Butte to Maritage at

Printed Name

## Exhibit "A"

## LEGAL DESCRIPTION OF THE AREA TO BE VACATED

A twelve-foot wide Public Utility Easement centered on the common lot line between lots 19 and 20, Block 14, Unit 2, a subdivision of Lehigh Acres, as recorded in Plat Book 18 at Page 38 of the Public Records of Lee County, Florida, less and except the north six feet thereof.

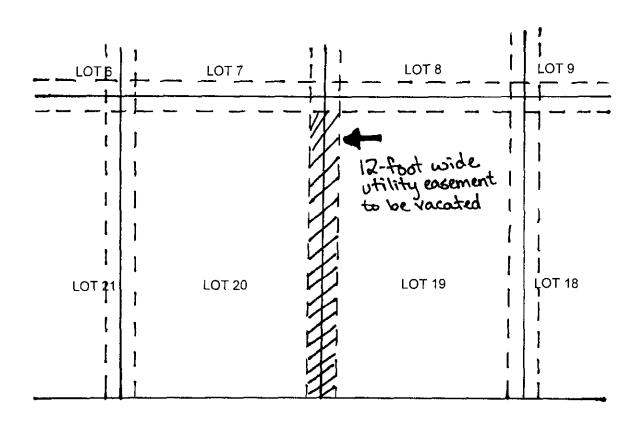
## Exhibit "B" VAC2003-00016

Section 15, Township 45 South, Range 27 East Subdivision of Lehigh Acres, Lee County, Florida, as recorded in Plat Book 18 at Page 38 of the Public Records of Lee County Florida.

Scale 1" = 40'



BLOCK 14 UNIT 2



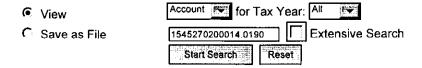
MILWAUKEE BLVD \* 80-foot Right-of-way (\*f/k/a or a/k/a Thomas Watson Blvd.)

All lots subject to a 6 foot Utility Easement on both sides and back.

Tax Roll Search - Real Property

Search the Lee County Tax Collector's real property records by selecting the search criteria for the tax year. Use the extensive search feature to view a broader range of data.

By clicking on the 'Start Search' button below, you agree that the information available at this site may not reflect current ownership information. No warranties, expressed or implied, are provided for the data herein, its use, or its interpretation.



Your search for 1545270200014.0190 has returned 5 result(s).

Account	Tax Year	Owner Name and Address	Status
15-45-27-02-00014.0190	2002	SANABRIA ANTOINETTE S + JULIO 717 MILWAUKEE BLVD	PAID
15-45-27-02-00014.0190	2001	SANABRIA ANTOINETTE S + JULIO 717 MILWAUKEE BLVD	PAID
15-45-27-02-00014.0190	2000	SANABRIA ANTOINETTE S + JULIO 717 MILWAUKEE BLVD	PAID
15-45-27-02-00014 0190	1999	NOVA CAPITAL LP 717 MILWAUKEE BLVD	PAID
15-45-27-02-00014.0190	1998	NOVA CAPITAL LP	PAID
5 match(es)	(Click on the acc	count number for more information and/or online payment Page 1 of 1	t.)

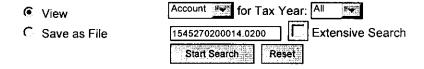
Lee County Tax Collector - Print Results

Page 1 of 1

Tax Roll Search - Real Property

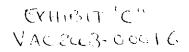
Search the Lee County Tax Collector's real property records by selecting the search criteria for the tax year. Use the extensive search feature to view a broader range of data.

By clicking on the 'Start Search' button below, you agree that the information available at this site may not reflect current ownership information. No warranties, expressed or implied, are provided for the data herein, its use, or its interpretation.



Your search for 1545270200014.0200 has returned 5 result(s)

Account	Tax Yoar	Owner Name and Address	Status
15-45-27-02-00014.0200	2002	SANABRIA ANTOINETTE S + JULIO 715 MILWAUKEE BLVD	PAID
15-45-27-02-00014.0200	2001	SANABRIA ANTOINETTE S + JULIO 715 MILWAUKEE BLVD	PAID
15-45-27-02-00014.0200	2000	SANABRIA ANTOINETTE S + JULIO 715 MILWAUKEE BLVD	PAID
15-45-27-02-00014 0200	1999	NOVA CAPITAL LP 715 MILWAUKEE BLVD	PAID
15-45-27-02-00014 0200	1998	NOVA CAPITAL LP	PAID



# INSTR # 5240586 OR BK 03488 PG 3455

RECORDED 09/21/01 12:52 1M
CHARLIE GREEN CLERK OF COURT
LEE COUNTY
RECORDING FEC 6.00
DGC TAX PD(F.S.201.02) 126.00
DECOTY CLERK C Keller

THIS INSTRUMENT PREPARED BY:
GUARDIAN TITLE SERVICES CORPORATION
Teri A. Scheall
3501 DEL PRADO BOULEVARD, SUITE 303
CAPE CORAL, FLORIDA 33904

STRAP NO: 15-45-27-02-00014.0190/0200 GRANTEE'S SOCIAL SECURITY NO:

THIS SPECIAL WARRANTY DEED Made this 12th day of September A.D. 2001, by

FLORIDA LANDMARK COMMUNITIES, INC., f/k/a Lehigh Corporation, a Florida Corporation, a corporation existing under the laws of Florida, and having its principal place of business at: 226 E. Joel Boulevard, Lehigh Acres, Florida, 33972 hereinafter called the grantor, to

### Antoinette S. Sanabria and Julio E. Sanabria, Jr., wife and husband

whose post office address is:

1745-08 Red Cedar Drive Fort Myers, FL 33907

hereinafter called the grantee:

(Wherever used herein the terms "grantor" and "grantee" shall include singular and plural, all the parties to this instrument, the heirs, legal representatives, and assigns of individuals, and the successors and assigns of corporations, wherever the context so admits or requires.)

WITNESSETH: That the grantor, for and in consideration of the sum of \$10.00 and other valuable considerations, receipt whereof is hereby acknowledged, by these presents does grant, bargain, sell, alien, remise, release, convey and confirm unto the grantee, all that land situate. Lee County, State of Florida, viz:

Lots 19 and 20, Block 14, Unit 2, Section 15, Township 45 South, Range 27 East, Lehigh Acres, according to the plat thereof as recorded in Plat Book 18, Page 38, in the Public Records of Lee County, Florida.

TOCETHER with all the tenements, hereditaments and appurtenances thereto belonging or in anywise appertaining.

TO HAVE AND TO HOLD, the same in fee simple forever.

AND the grantor hereby covenants with said grantee that the grantor is lawfully seized of said land in fee simple; that it has good, right and lawful authority to sell and convey said land; that it hereby fully warrants the title to said land and will defend the same against the lawful claims of all persons claiming by, through or under the said grantor.

IN WITNESS WHEREOF, the grantor has caused these presents to be executed in its name, and its corporate seal to be



December 18, 2002

Julio Sanabria Jr Antoinette Sanabria 1745-08 Red Cedar Drive Fort Myers, Fla. 33907-7683

RE:

Vacation of easement

715 & 717 Milwaukee Blvd, Lehigh Acres, Fla.

Dear Julio & Antoinette:

The plat map sent to us for the above listed vacation of has been reviewed. At this time, Time Warner Cable has no facilities in this area and no future build is anticipated. Time Warner Cable has **NO CONFLICT** with this proposed construction.

If you have any further questions or concern, please do not hesitate to contact me at (941) 772-2218, Ext. 120.

Sincerely,

TIME WARNER CABLE

Benjamin R. Streeter

Betrutu

Technical Field Inspector

BRS/sgs

2931 Michigan Avenue Fort Myers, Florida 33916 Phone 941-334-8828 Fax 941-334-8575

# Comcast.

December 16, 2002

Julio & Antoinette Sanabria 1745-8 Red Cedar Dr Ft Myers, FL 33907

Re: Request for a letter of Review and Recommendation on a Proposed Easement Vacation of the Following Location: 715 & 717 Milwaukee Bl. Lehigh Acres, FL

Dear Julio & Antoinette Sanabria

Comcast has no existing utilities in the above referenced location and has no Objection with the vacation of the above referenced utility easement.

Sincerely, Muhe Evanek

ţ

Mike Evanek Design Coordinator



December 10, 2002

Antoinette and Julio Sanabria 1745-08 Red Cedar Dr. Ft. Myers, FL 33907-7683

Re: 715 and 717 Milwaukee Blvd., Lehigh Acres

Dear Ms. Sanabria and Mr. Sanabria:

LCEC does not object to vacation of the easements at the referenced site described as follows:

A twelve-foot-wide drainage and/or public utility easement centered on the common lot line between Lots 19 and 20, Block 14, Unit 2, a subdivision of Lehigh Acres, as recorded in Plat Book 18 at page 38, of the Public Records of Lee County, Florida, LESS and EXCEPT the north six feet and the south six feet thereof.

Please call me at 656-2422 if I can be of any further assistance.

Sincerely,

Karen Hardin

Real Property Representative

Karen Hardin



January 22, 2003

Antoinette Sanabria 1745-08 Red Cedar Drive Fort Myers, Florida 33907

**RE: VACATE OF EASEMENT** 

Dear Ms. Sanabria:

In reference to your letter dated January, 7, 2003, AmeriGas has no interest on right of way on the following parcel(s):

STRAP NO.: 15-45-27-02-00014.0190 STRAP NO.: 15-45-27-02-00014.0200

Please feel free to contact me at 941-334-2849, should you have further questions.

Sincerely,

Teresa Michaels/ Customer Manager



April 2, 2003

Julio & Antoinette Sanabria 1745-08 Red Cedar Drive Fort Myers, Florida 33907-7683

Re: Vacation of Public Utility Easement:
A 12 foot wide public utility and drainage easement centered on the lot line common to lots 19 & 20,
Block 14, Unit 2, Section 15, Township 45S, Range 27E,
as recorded in Plat Book 18, Page 38 of the Official Records of Lee County.

Dear Mr. & Mrs. Sanabria:

Sprint-Florida Incorporated has reviewed the document for the above referenced information. Based on the review, we have no objection to the vacation of a portion of a public utility easement at the Lehigh Acres location.

If you should require additional information, please contact me at 239-336-2162.

Sincerely,

Sabrina Thompson

Sabura Thompson

Engineer



January 6, 2003

Julio & Antoinette Sanabria 1745-08 Red Cedar Drive Fort Myers, FL 33907-7683

Re: A twelve-foot wide Drainage and/or Public Utility Easement on the common lot line between Lots 19 and 20, Block 14, Unit 2, A subdivision of Lehigh Acres, as recorded in Plat Book 18 on page 38 of the Public Records of Lee County, Florida, less and except the north/east six feet and the south/west six feet thereof.

Dear Mr. & Mrs. Sanabria:

Please be advised that Florida Water Services Corporation has reviewed the abovereferenced request for a vacation of easement. We have no objection to the vacation of easement as described above.

Please call me at (407) 598-4187, if you need any additional information or other assistance.

Sincerely,

Rachel L. Cowing
Legal Secretary



#### **BOARD OF COUNTY COMMISSIONERS**

Writer's Direct Dial Number:

John E. Manning District One

Douglas R. St. Cerny District Two April 17, 2003

Ray Judah District Three

Andrew W Coy District Four

John E Albion
District Five

Donald D. Stilwell County Manager

James G. Yaeger County Attorney

Diana M. Parker County Hearing Examiner

1745-08 Red Cedar Drive

Fort Myers, Florida 33907

Julio and Antoinette Sanabria

Re: VAC2003-00016 - Petition to vacate a twelve-foot Public Utility Easement centered on the common lot line between lots 19 and 20, Block 14, Unit 2, a subdivision of Lehigh Acres, as recorded in Plat Book 18 at Page 38 of the Public Records of Lee County, Florida, less and except the north six

Dear Mr. & Mrs. Sanabria:

feet thereof

You have indicated that in order to construct a single family home in the center of lots 19 and 20 you desire to eliminate the Public Utility Easement between your two lots. Based on a review of the information provided and our subsequent research, this office has no objection to the proposed vacation.

Should you have any questions, please call me at the above telephone number.

Sincerely,

DEPARTMENT OF COMMUNITY DEVELOPMENT

Development Services Division

Peter J. Eckenrode

Director

PJE/mmr

C:\Documents and Settings\robertmm\My Documents\VAC2003-00016\Development Review Recommends.wpd



(941) 479-8124

Writer's Direct Dial Number:

**BOARD OF COUNTY COMMISSIONERS** 

Wednesday, January 22, 2003

Bob Janes District One

Mr. & Mrs. Julio Sanabria

1745-08 Red Cedar Drrive
Fort Myers, FL 33907-7683

- Hay Judah - District Three

Andrew W. Cov District Four

John L. Albien District Five

Donald D. Stilwell County Manager

James G. Yaeger County Attorney

Diana M. Parker County Hearing Examinor Re: Petition to Vacate a twelve (12) foot wide public utility easement common

to Lots 19 & 20, Block 14, Unit 2, Lehigh Acres Subdivision, as recorded in Plat Book 18 Page 38, in Lee County, Florida. (Corrective letter)

Dear Mr. & Mrs. Sanabria:

Based on the review of the documents submitted with your request, Lee County Division of Natural Resources has no objection to the vacation of the subject public utility easement.

Should you have any questions, please call me at the above telephone number.

Regards,

LEE COUNTY PUBLIC WORKS DEPARTMENT

andy

Allen L. Davies, Jr. Natural Resources Division

-cc: Don Blackburn, Development Services Joan Henry, County Attorney's Office Margaret Lawson, LCDOT Roland Ottolini, P.E., NRD

S:\NATRES\SURFACE\DOCUMENT\vac298.doc



## **BOARD OF COUNTY COMMISSIONERS**

Writer's Direct Dial Number:

479-8580

Bob Janes District One

Douglas H. St. Cerny District Two

Bay Judah District Three

Andrew W. Coy District Four

John E. Albion District Five

Donald D. Stilwell County Manager

James G. Yaeger County Attorney

Diana M. Parker County Hoaring Examiner vinter 3 bireet Biarrianise

December 16, 2002

RE: Petition to Vacate

Fort Myers, FL 33907-7683

1745-08 Red Cedar Drive

Mr. And Mrs. Sanabria

The 12 foot wide Drainage and Utility Easement Centered on the Lot Line common to Lots 19 and 20, Block 14, Unit 2, Lehigh Acres

Dear Mr. And Mrs. Sanabria:

Lee County Department of Transportation has reviewed your request to vacate the above described easement recorded in Plat Book 18, page 38. DOT has no facilities within the easement and does not maintain it.

Therefore, DOT offers no objection to this petition to vacate as proposed.

Very truly yours,

DEPARTMENT OF TRANSPORTATION

Margaret Lawson

Right-of-way Supervisor

MAL/JMK/mlb

Cc:

Don Blackburn, Development Services Allen Davies, Natural Resources

PTV File

S:\DOCUMENT\Petition To Vacate\2002\Lots 19&20 - Sanabria.doc



April 16, 2003

LEE COUNTY
BOARD OF COUNTY COMMISSIONERS
P.O. BOX 398
FORT MYERS, FLORIDA 33902-0398

RE: VAC2003-00016 - Petition to vacate Public Utility Easement between lots 19 and 20, Block 14, Unit 2, Lehigh Acres, Florida.

To Whom It May Concern:

This request was submitted to Vacate Public Utility Easement between lots 19 and 20, because we would like to build a Single Family Home on the center of the lots.

If you have any questions, please do not hesitate to contact us directly and thank you in advance for your consideration.

Antoinette Sanabria

Julio E. Sanabyia Jr.

1745-08 Red Cedar Drive

Fort Myers, Florida 33907-7683

Telephone: (239) 278-4006

RESOLUTION NO.		TO SET	PUBLIC HEARING	
FOR PETITION TO \	ACATE Case Nu	mber:	VAC2003-00016	
WHEREAS, a Petition and	to Vacate was filed v	vith the Boa	ard of County Commissioner	s;
WHEREAS, the Petition of a plat, easement, parcel o			inue, close or vacate a portion in the attached Exhibit "A".	
WHEREAS, under Flo Board must hold a Public Hea public right-of-way or platted	aring in order to gran		inty Administrative Code, the affecting a public easemer	
BE IT THEREFORE F County, Florida, as follows:	RESOLVED by the B	Board of C	ounty Commissioners of Le	Эе
1. A Public Hearing of			C2003-00016 is set for thurty Commission Chamber	
2. A Notice of Publi accordance with the Lee Cou	•		Vacate will be published	in
THIS RESOLUTION p County Commissioners of Le	•		to the minutes of the Board	of _ ·
ATTEST: CHARLIE GREEN, CLERK		COM	RD OF COUNTY IMISSIONERS OF COUNTY, FLORIDA	
Deputy Clerk Signature		Chai	rman Signature	
Please Print Name		Pleas	se Print Name	
	APPROVED AS T	O FORM		
	County Attorney S	ignature		
	Please Print N	ame		

## Exhibit "A"

## LEGAL DESCRIPTION OF THE AREA TO BE VACATED

A twelve-foot wide Public Utility Easement centered on the common lot line between lots 19 and 20, Block 14, Unit 2, a subdivision of Lehigh Acres, as recorded in Plat Book 18 at Page 38 of the Public Records of Lee County, Florida, less and except the north six feet thereof.

# NOTICE OF PUBLIC HEARING FOR PETITION TO VACATE

Case Number: <u>VAC2003-00016</u>
TO WHOM IT MAY CONCERN:
Notice is hereby given that on the 10th day of June 2003 65:00 pm in the County Commissioners' Meeting Room, Old Lee County Courthouse, 2120 Main Street, Fort Myers, Florida, the Board of County Commissioners of Lee County, Florida, will consider and take action on a Petition vacating the public's interest in the easement, plat or portion of a plat legally described in the attached Exhibit "A".
Interested parties may appear in person or through a representative and be heard with respect to the Petition to Vacate.
Anyone wishing to appeal the decision made by the Board with respect to any matter considered at this meeting will need a record of the proceeding for such appeal, and may need a verbatim record, to include all testimony and evidence upon which the appeal is to be based.
A copy of the Petition to Vacate is on file in the Office of the Clerk of the Circuit Court of Lee County, Florida, Minutes Office, 2115 Second Street, Fort Myers, Florida.
CHARLIE GREEN, CLERK
Deputy Clerk Signature
Please Print Name
APPROVED AS TO FORM
County Attorney Signature
Please Print Name

## Exhibit "A"

## LEGAL DESCRIPTION OF THE AREA TO BE VACATED

A twelve-foot wide Public Utility Easement centered on the common lot line between lots 19 and 20, Block 14, Unit 2, a subdivision of Lehigh Acres, as recorded in Plat Book 18 at Page 38 of the Public Records of Lee County, Florida, less and except the north six feet thereof.