LEF COUNTY BOARD OF COUNTY COMMISSIONERS AGENDA ITEM SUMMARY BLUE SHEET NO: 20020645-UTIL

1. **REQUESTED MOTION:**

ACTION REQUESTED:

Approve final acceptance, by Resolution, and recording of one easement as a donation for a water main extension, one 6" diameter fire line, three fire hydrants, eight water services and five sewer services serving <u>Metro Arc Business Park</u> and <u>Neff Rental</u>, <u>Phase I and II</u>. This is a Developer contributed asset project located on the west side of Metro Parkway approximately ½ of a mile north of Daniels Parkway.

WHY ACTION IS NECESSARY:

Provides potable water service, fire protection and sewer service to the recently constructed light industrial development.

WHAT ACTION ACCOMPLISHES:

Places the water main, fire line and fire hydrants into operation and complies with the Lee County Utilities Operations Manual.

Manual.								
2. DEPARTMENTAL CATEGORY: 10-UTILITIES CIOB 3. MEETING DATE: 06-25-2002								
4. AGENDA:		5. REQUIRE	MENT/PURPOSE	: <u>6.</u>	REQUESTO	R OF INFORMAT		
X. CONSENT (Specify) ADMINISTRATIVE STATUTE APPEALS ORDINANCE PUBLIC ADMIN, CODE WALK ON X OTHER Res., Easement TIME REQUIRED: Image: Comparison of the c				B.	A. COMMISSIONER: B. DEPARTMENT: Lee County-Public Works C. DIVISION/SECTION: Utilities/Division BY: Rick Diaz, Utilities Pircetor / DATE: 6602			
7. BACKGRO	UND:							//
The installati Satisfactory	on has been inspressure and ba	pected for concerning to the concerning of the c	-	e Lee County ater system ha	Utilitics C as been con	Operations Manual Number	ıal.	
Warranties h Waivers of L Certifications 100% of the	ave been provid ien have been point s of Contributor connection fees	rovidedcopies an providedcop ry Assets have have been pa	ave been provid ttached. bies attached. been provided id.	copies atta	ched.			
Funds are ava	ailable for reco	rding fees in a	ccount number	OD5360748	700.504930).		
SECTIO	ON 07 TOWN	SHIP 45S	RANGE 25E	DISTR	ICT #2	COMMISSIC	NER STO	CERNY
8. MANAGEN	1ENT RECOMM	ENDATIONS:						
	<u>.</u>		9. RECOMM	ENDED APPR	OVAL			
(A) DEPARTMENT DIRECTOR	(B) PURCH. OR CONTRACTS	(C) HUMAN RESOURCES	(D) OTHER	(E) COUNTY ATTORNEY		(f) BUDGET SERVICES OTAN (J10		(G) COUNTY MANAGER
Atundy J. Lavender Date: 6 7.02	N/A Date:	N/A Date:	R.O.Z T. Osterbout Date:6-6	10/02 Date:	00	OM Risk H O RO G P G B	GC #J 6.10.02	Date: 6-7.02
10. COMMISSION ACTION:				Rec. by C Dates 6/7/				
DENIED				Time: 230	pm Ta:	COUNTY FORWARD	ADMIN.	
<u> </u>			<u></u>	- Bude	et.	Same of the second seco		

S/UTILS/ENGR/WP/BLUESHT/METRO ARC BUSINESS PARK, NEFF RENTAL - WATER MAIN EXT - 45204037760211:23 AM - REV. GULLEDGE

RESOLUTION NO. _____

RESOLUTION ESTABLISHING UTILITY ACCEPTANCE OF <u>DEVELOPER CONTRIBUTED ASSETS</u> IN LEE COUNTY, FLORIDA

WHEREAS, it is the desire of G & M Estates USA, Inc., owner of record, to make a contribution to Lee County Utilities of <u>water</u> facilities (water main extension; one 6" diameter fire line; three fire hydrants; eight water services), and <u>sewer</u> facilities (five sewer services) serving "METRO ARC BUSINESS PARK & NEFF RENTAL, PHASE I & II"; and,

WHEREAS, Lee County Utilities requires proof of a Release of Lien, a Warranty (one-year) on all labor and materials, an accurate value of contributed assets, and right-of-way and/or easement-indemnity granted for all systems being contributed to Lee County Utilities; and,

WHEREAS, all of the above information has been received and approved as complete by Lee County Utilities; and,

WHEREAS, Lee County Utilities has recommended to the Board of County Commissioners that the above-named system be accepted for ownership, operation, and maintenance.

NOW, THEREFORE, BE IT RESOLVED BY THE BOARD OF COUNTY COMMISSIONERS OF LEE COUNTY, FLORIDA, that the above facilities, for a contributed value of \$60,061.00 is hereby ACCEPTED and acknowledged as an addition to Lee County Utilities.

THE FOREGOING RESOLUTION was offered by Commissioner who moved for its adoption. The motion was seconded by Commissioner and, upon being put to a vote, the vote was as

follows:

Commissioner	Bob Janes (C):	(1)
Commissioner	Douglas St. Cerny:		2)
Commissioner	Ray Judah (V-C):	(3)
Commissioner	Andrew Coy:	(.4)
Commissioner	John Albion:	(5)

DULY PASSED AND ADOPTED this _____ day of _____, 2002.

ATTEST: CHARLIE GREEN, CLERK BOARD OF COUNTY COMMISSIONERS OF LEE COUNTY, FLORIDA

By:__

DEPUTY CLERK

CHAIRMAN

APPROVED AS TO FORM

By:____

OFFICE OF COUNTY ATTORNEY

S:\UTILS\UTIL-ADM\WP\OTHER\SDG\BLUES\RESOLUTIONS\ZRESOLUTION-DEV CONTRIB ASSET, W&S.DOC

LETTER OF COMPLETION

DATE: December 6, 2000

Department of Lee County Utilities Division of Engineering Post Office Box 398 Fort Myers, FL 33902

Gentlemen:

This is to certify that the water distribution and/an sewaga collection system(a) located in _____

Nett	Rental	Facility,	Phase_1
		حفيساتي فسيصحب ومنصوعه	
	-		

(Name of Development) were designed by me and have been constructed in conformance with:

the approved plans

X the revised plans, attached

and:

X the approved specifications

the revised specifications, attached

Very truly yours,

<u>Ahmad R. Kareh, P.E. / Pokorny</u> & Kareh, Inc. (Owner or Name of Corporation)

meit

(Signature)

President (Title)

SEAL OF ENGINEERING FIRM

LCDUMan - July 1, 1996 - Sect 11

WARRANTY

 THE UNDERSIGNED parties do hereby warrant and/or guaranty all work executed by the contractor on the water and/or

 sewer systems of (Name of Development):
 NEFF RENTAL FACILITY, PHASE I

 STRAP# 07-45-25-00-00004.0250
 11700 METRO PKWY FT. MYERS, FL

to be free from defects in material and workmanship for a period of one (1) year from the date of acceptance by the Lee County Board of County Commissioners. The undersigned parties further agree that they will, at their own expense, repair and replace all such defective work and all other work damaged by said defective work under this Warranty-Guaranty

It is furthermore understood that the consideration for the giving of this warranty and/or guaranty is the requirement by the General Conditions and Specifications under which the contract was let that such warranty and/or guaranty would be given.

CHRISTO, INCORPORATED

CONTRACTOR) KETPINAT ROBERT A. FLORIDA STATE OF) SS: LEE COUNTY OF 30th day of <u>NOV</u>. . 20⁰⁰ bv The foregoing instrument was signed and acknowledged before me this ROBERT A. KEILING who has produced PERSUNALLY KNDM TO ME (Type Of Identification and Number) (Print or Type Name) as identification, and who (did) (did not) take an oath. Notary Public Signature MARK K. NOTTINGHAM Notary Public, State of Florida MARK K. NOTTINGHAM My comm. exp. Jan. 6, 2004 Printed Name of Notary Public Comm. No. CC900356 CC900356 JAN. 6, 2004 (NOTARY SEAL) Notary Commission Number

WAIVER OF LIEN

KNOW ALL MEN BY THESE PRESENTS, that ROBERT A.	KEILING
as	CHRISTO, INCORPORATED
for and in consideration ofELEVEN 'IHOUSAND NINE HUNDRED FIFT	(DOILARS AND 00/100; 11,950.00)
and other good and valuable considerations, lawful money of the United S	states of America, to me in hand paid, the receipt whereof
is hereby acknowledged, does hereby waive, release, remiss, and reling	ish any and all right to claim any lien or liens for work
performed or material furnished, or any kind or class of lien whatsoever NEFF RENTAL FACILITY, PHASE I 11700 METRO PKWY FORT MYERS, FL (Please provide full name and location of development and	0004.0250
	ia
description of the utility system constructed). THE INTO EXISTING 10" WATERLINE, INSTALL 193 LF 10" WATERLI HLOW-OFF ASSY., WATER SERVICE-TO SERVE NEW RENTAL FACILITY.	NE, FIRE HYDRANT ASSY, 10" GATE VALVE &
	CHRISTO, INCORPORATED
	<u>2202 S.E. 27th STREET</u> <u>CAPE CORAL, FL 33904</u> (941)574-2823
BY:	NAME & ADDRESS OF FIRM OR CORPORATION
STATE OF FLORIDA) COUNTY OF LEE) SS:	AUTHORIZED REPRESENTATIVE ROBERT A. KEILING – PRESIDENT
The foregoing instrument was signed and acknowledged before m by <u>ROBERT A. KEILING</u> who has produced <u>P</u> (Print or Type Name) (Typ as identification, and who (did) (did not) take an oath. Mark K. Mattaha	
Notary Public SignatureMARK K. NOTTINGHAMMARK K. NOTTINGHAMNotary Public, State of FloridaPrinted Name of Notary PublicMark K. NOTTINGHAMCC900356JAN. 6, 2004	
Notary Commission Number (NOTARY SEAL)	•

LCDUOPMAN - July 1, 1996 - Sect 11

٠,

4

	CERTIFICATION OF CONTRIBUTORY ASSETS
PROJECT NAME:	NEFF RENTAL FACILITY, PHASE I
LOCATION:	11700 METRO PKWY FORT MYERS, FL
	STRAP # 07-45-25-00-00004.0250
NAME AND ADDRESS	(Including STRAP) S OF OWNER: <u>G & M ESTATES USA, INC.</u>
3575 VIA ROYAL DRIVE	SUTTE 108 FT. MYERS, FL. 33919
	(as shown on Deed)
TYPE UTILITY SYSTE	M:WATER
	(list water, sewer and effluent reuse separately)

DESCRIPTION AND COST OF MATERIAL, LABOR, AND SERVICES

Please list each element of the system, e.g., pipe, manholes, lift stations, meters, valves, fittings, etc.

ITEM	SIZE	QUANTITY	UNIT	COST	TOTAL
PVC C-900 DR-18	10"	165	LF	18.00	2970.00
PVC C-900 DR-18	6"	26	ĬF	15.00	390.00
D.I.P. CL 50	10"	27 ¹ 2	LF	28.00	770.00
45° BEND	10"	2	EA	500.00	1000.00
22 ¹ 20 BEND	10"	1	EA	500.00	500.00
MJ SLEEVE	10"	1	EA	250.00	250.00
MJ TEE	10" x 6"	1	EA	500.00	500.00
10" GATE VALVE	10"	1	FA	1100.00	1100.00
6" GATE VALVE	6"	1	EA	650,00	650,00
FIRE HYDRANT	5 ¹ / ₄ "	1	EA	2000.00	2000.00
BLOW-OFF ASSY.	10" x 2"	1	EA	920.00	920.00
SADLE	10" x 2"	1	EA	200.00	200.00
CORP SIOP	2"	1	EA	200.00	200.00
FOLYTUBE	1"	10	IF	5.00	50,00
METER BOX	12" x 18"	1	FA	150.00	150.00
BOLLARDS	6" x 8'	_2	FA	150.00	300.00

11,950.00

TOTAL AMOUNT

(If more space is required, use additional page(s). Number each page and include the name of the project).

.

...

I do hereby certify that the quantities of material and services described above are a true and accurate representation of the as-installed cost of the system being contributed to Lee County and corresponds with the record drawings.

ROBERT A. KEILING - PRESIDENT **CERTIFYING:**

(Name & Title of Cerfiying Agent)

OF: CHRISTO, INCORPORATED (Firm or Corporation)

ADDRESS: 2202 S.E. 27th STREET

CAPE CORAL, FL 33904

STATE OF	FLORIDA)
COUNTY OF	LEE) SS: _)

The foregoing instrument was signed and acknowledged before me this <u>30th</u> day of <u>NOV</u>. 20_00 by <u>ROBERT A. KEILING</u> who has produced <u>PERSONALLY KNOWN TO ME</u>

(Print or Type Name) as identification, and who (did) (did not) take an oath.

Notary Public Signature

MARK K. NOTTINGHAM

Printed Name of Notary Public

CC900356 JAN. 6, 2004

Notary Commission Number

(Type Of Identification and Number)

MARK K. NOTTINGHAM Notary Public, State of Florida My comm. exp. Jan. 6, 2004 Comm. No. CC900356

(NOTARY SEAL)

LETTER OF COMPLETION

DATE: February 18, 2002

11.4

Department of Lee County Utilities Division of Engineering Post Office Box 398 Fort Myers, FL 33902

Gentlemen:

This is to certify that the water distribution and arxivary according system (s) located in _____

	G & M Estates USA Lot	Split Water Main Exten	<u>ision aka Neff</u>	Rental,	<u>Phase II</u>
	(Name of Dev	•		-	
were designed by me and	have been constructed	n conformance with:			
the approved plans		X the revised plans, atta	iched		
and:					
X the approved specific	ations	the revised specificat	ions, attached		
Upon completion of the	work, we observed the for Pressure Test	bllowing successful tests	of the facilities:		
<u></u>					
Very truly yours,					
Ahmad R. Kareh, P.E. /	Bean, Whitaker, Lutz	& Kareh, Inc.			
(Owner or Name of Corp	poration)				

Apiment K-

(Signature)

Vice-President SEAL OF ENGINEERING FIRM

WARRANTY

THE UNDERSIGNED parties do hereby warrant and/or guaranty all work executed by the contractor on the water and/or (N/K/A .0250) sewer systems of (Name of Development): NEFF WATERMAIN EXT. STRAP# 07-45-25-00-0000-4.0240

11704 METRO PKWY.	FORT MYERS, FL	LEE COUNTY	aka NEFF RENTAL, PHASE II	(G & M Estates)

to be free from defects in material and workmanship for a period of one (1) year from the date of acceptance by the Lee County Board of County Commissioners. The undersigned parties further agree that they will, at their own expense, repair and replace all such defective work and all other work damaged by said defective work under this Warranty-Guaranty

It is furthermore understood that the consideration for the giving of this warranty and/or guaranty is the requirement by the General Conditions and Specifications under which the contract was let that such warranty and/or guaranty would be given.

CHRISTO, INCORPORATED

(NAME OF OWNER CTOR) OR CONT (SIGNATURE & TITLE)

ROBERT A. KEILING - PRESIDENT

STATE OF	FLORIDA	_)
COUNTY OF	LEE) SS:

(Print or Type Name)

(Type Of Identification and Number)

as identification, and who (did) (did not) take an oath.

Notary Public Signature

MARK K. NOTTINGHAM Printed Name of Notary Public

CC900356

Notary Commission Number

MARK K. NOTTINGHAM Notary Public, State of Florida My comm. exp. Jan. 6, 2004 Comm. No. CC900356

(NOTARY SEAL)

FEB 19 RECTO



ROBERT A. KEILING KNOW ALL MEN BY THESE PRESENTS, that PRESIDENT CHRISTO, INCORPORATED no/cents for and in consideration of FOURTEEN THOUSANDEIGHTHUNDRED EIGHTY ONE & .881.00

and other good and valuable considerations, lawful money of the United States of America, to me in hand paid, the receipt whereof

is hereby acknowledged, does hereby waive, release, remiss, and relinquish any and all right to claim any lien or liens for work

performed or material furnished, or any kind or class of lien whatsoever on the following described property:

NEFF WATERMAIN EXT. aka NEFF RENTAL, PHASE II (G & M Estates)

11704 METRO PKWY.

as

STRAP# 07-45-25-00-0000-4.0240 (N/K/A.0250) FORT MYERS, FL LEE COUNTY (Please provide full name and location of development and a

description of the utility system constructed).

TIE INTO EX. 10" WATER 2 TIMES, & INSTALL $504\frac{1}{2}$ LF 10' PVC, 1-10" GATE VALVE AND FITTINGS TO SERVE NEW COMMERCIAL SITE.

CHRISTO, INCORPORATED

4461-B HANCOCK BRIDGE PKWY. N. FORT MYERS, FL 33903

(941)997-2823

NAME & ADDRESS OF FIRM OR CORPORATION

BY:

AUTHORIZED REPRESENTATIVE ROBERT A. KEILING - PRESIDENT

STATE OF _FLORIDA) SS: COUNTY OF LEE

	The foregoing instrument was sig	gned and acknowledged befo	re me this <u>71</u>	<u>th</u> day of	JAN.	, <u>20_02</u>
bν	ROBERT A. KEILING	who has produced	PERSONALLY	KNOW TO I	ME	•

(Print or Type Name)

(Type Of Identification and Number)

as identification, and who (did) (did not) take an oath.

Notary Public Signature MARK K. NOTTINGHAM

Printed Name of Notary Public

CC900356

Notary Commission Number

(NOTARY SEAL)

MARK K. NOTTINGHAM

Notary Public, State of Florida

My comm. exp. Jan. 6, 2004 Comm. No. CC900356

CERTIFICATION OF CONTRIBUTORY ASSETS

PROJECT NAME:	NEFF WATERMAIN EXTENSION - aka NEFF RENTAL, PHASE II (G & M Estate	es)				
LOCATION:	11704 METRO PKWY. FORT MYERS, FL LEE COUNTY					
;	STRAP# 07-45-25-00-0000-4.0240 (N/K/A .0250)					
(Including STRAP) NAME AND ADDRESS OF OWNER: <u>G & M ESTATES, USA, INC.</u>						
	4575 VIA ROYALE SUITE 108 FORT MEYRS, FL 33919					
(as shown on Deed) TYPE UTILITY SYSTEM:						
(list water, sewer and effluent reuse separately)						

DESCRIPTION AND COST OF MATERIAL, LABOR, AND SERVICES

Please list each element of the system, e.g., pipe, manholes, lift stations, meters, valves, fittings, etc.

ITEM	SIZE	QUANTITY	UNIT	COŚT	TOTAL
PVC C-900, DR-14	10"	504.5	TF	18,00	9081.00
45° BEND	10"	2	EA	750.00	1500.00
90° BEND	10"	1	EA	1000,00	1000,00
MJ TEE	10" x 10"	1	EA	1000.00	1000.00
GATE VALVE	10"	1	EA	1200.00	1200.00
BELL, RESTRAINTS	10"	4	<u>FA</u>	200.00	800_00
SIEFL CASING	20"	12	<u>IF</u>	25.00	300_00
·····	······································	······································			······································
· · · · ·	· · · · · · · · · · · · · · · · · · ·	· · · · · · · · · · · · · · · · · · ·		· · · · · · · · · · · · · · · · · · ·	
	· <u></u> ·	. <u> </u>	<u></u>	7	
		· · · · · · · · · · · · · · · · · · ·			
<u> </u>		· · · · · · · · · · · · · · · · · · ·			
· ·		· · · · · · · · · · · · · · · · · · ·	·	,	
					14,881.00

TOTAL AMOUNT

(If more space is required, use additional page(s). Number each page and include the name of the project).

I do hereby certify that the quantities of material and services described above are a true and accurate representation of the as-installed cost of the system being contributed to Lee County and corresponds with the record drawings.

ROBERT A. KEILING - PRESIDENT **CERTIFYING:**

(Name & Title of Cerfiying Agent)

OF: CHRISIO, INCORPORATED

(Firm or Corporation)

ADDRESS: 4461-B HANCOCK BRIDGE HWY.

N. FORT MEYRS, FL 33903

STATE OF	FLORIDA)
COUNTY OF	Læ) SS:)

The foregoing instrument was signed and acknowledged before me this <u>7th</u> day of <u>JAN.</u>, 20 02 by <u>ROBERT A. KEILING</u> who has produced <u>FERSONALLY KNOW TO ME</u>

(Print or Type Name) as identification, and who (did) (did not) take an oath.

Notary Public Signature

MARK K. NOTTINGHAM

Printed Name of Notary Public CC900356

Notary Commission Number

(Type Of Identification and Number)

MARK K. NOTTINGHAM Notary Public, State of Florida My comm. exp. Jan. 6, 2004 Comm. No. CC900356

(NOTARY SEAL)

Lee County Property Appraiser - Online Parcel Inquiry

LEE COUNTY PROPERTY APPRAISER

Property Data for Parcel 07-45-25-00-00004.0250 (FORMERLY .0240)

[<u>Next Lower Parcel Number | Next Higher Parcel Number | Display Building Permits on this Parcel</u>] [<u>Display Tangible Accounts on this Parcel</u> | <u>Display Tax Bills on this Parcel</u>]

OWNERSHIP, LEGAL, SALES AND DISTRICT DATA ARE FROM THE CURRENT DATABASE. LAND, BUILDING, VALUE AND EXEMPTION DATA ARE FROM THE 2001 ROLL.

Owner of Record				Legal Descr	ription	Imag	e of Stru	cture	
G + M ESTATES USA INC 6530 IIIGIICROFT DR NAPLES FL 34119			COMM AT S LINE OF SW + EL Y ROW SEAB RR THEN N FT TO POB AS OR 3279/153	V QTR OARD 1324 DESC 37	SLee Cou Photo PHOTO DA	Ty Property Date: 6/5 TED AFTER	7/2001		
	S	Site Ad	dress	11700 METF FT MYERS,	RO PKV FL	WY			
Tax	ing District	-				DOR Cod	le		
012 - SOUTH TRAIL FIRE DISTRICT/SOU COUNTY			'/SOU'	TH 48 - WA	REHOU	JSING,DIST	TERMI	NALS	
Property Values Ex			emptions		D	imension	s		
Just	482,960	Homes	Homestead		0	Measurement Units S		SF	
Assessed	482,960	Agricultural			0	Number of	Units	86,305.50	
Assessed SOH	482,960	Widow			0	Frontage		0	
Taxable		Widower			0	Depth		0	
Building		Disability		· · · · · · · · · · · · · · · · · · ·	0	Bedrooms		0	
Land	243,350	Wholl	Wholly		0	Bathrooms		2	
Building Extra Features	9,830	Energy			0	Total Sq. Ft	•	10,020	
Land Extra Features	27,590	,590 SOH Difference		nce	0	Year Built		2000	
Sales Transactions									
Sale Price	Date	OR Book/		Book/Page	Tr	ansaction Type	Vacant	/Improved	
100	7/10/200	00 32		279/1537	04			V	
1,044,600		4/10/2000		242/118		02 V		V	
100	4/1/1992 2		458/1918		01 I		I		



WAIVER OF LIEN

as		ofCHRISTO,	INCORPORATED
for and in consideration of THIRIY	THREE THOUSAND TWOHLNDRED	THIRIYAND NO CENIS	(s 33,230.00
and other good and valuable conside	rations, lawful money of the Ur	ited States of America, t	to me in hand paid, the receipt wher
is hereby acknowledged, does hereb	by waive, release, remiss, and r	elinquish any and all rig	ght to claim any lien or liens for w
11742 MEIRO FORT MERS,	USINESS PARK PKWY (11700 Metro) FL 33912	STRAP # 07-45-25 formerly strap# 07-45-25-00-0	
(i tease provide tui) in	sine and location of developine	nt and a	,
description of the util IALL 3 DOUBLE WATER SERVICES, 2 IF 6" WATER, 3 FIRE HADRANIS, " IE SEMER SERVICES W/CLEANOUT TO K	VALVES, FITTINGS, 5-6"		
		<u></u>	O, INCORPORATED
			E. 27th STREET
			ORAL, FL 33904
		941-57	
		NAME & ADD	RESS OF FIRM OR CORPORATIO
		BY: Delle	G.Valna
			AUTHORIZED REPRESENTATT
STATE OF		ROBERT	A. KEILING - PRESIDENT
) SS: COUNTY OF LEE		•	
COUNTY OF)			
The foregoing instrument wa	s signed and acknowledged bef	brame this 74b	day of TAN 2002
by ROBERT A. KETLING	who has produced		······································
(Print or Typ		(Type Of Identification	
as identification, and who (did) (did			
Mark K. Noth			
Notary Public Signature	MARK K. NOTTINGHAM		
MARK K. NOTTINGHAM	Notary Public, State of Florida	l	
Printed Name of Notary Public	My comm. exp. Jan. 6, 2004		
•	Comm. No. CC900356		
CC900356 JAN. 6, 2004			
Notary Commission Number	(NOTARY SEAL)		

٠.

. . .

MAR 1 REC'D

CERTIFICATION OF CONTRIBUTORY ASSETS

PROJECT NAME:	MEIRO ARC BUSINESS PARK				
LOCATION: 11700	XXXXXXMEIRO FKWY FORT MYERS, FL 33912				
formerly	strap # 07-45-25-00-00004.0230, & .0250 strap# 07-45-25-00-00004.0240				
NAME AND ADDRESS	(Including STRAP) OF OWNER: <u>G & M ESIMIES, USA, INC.</u>				
•	4575 VIA ROMAL DRIVE, SUITE 108 FORT MMERS, FL 33919				
TYPE UTILITY SYSTE	(as shown on Deed) M:WAIER				
	(list water, sewer and effluent reuse separately)				

DESCRIPTION AND COST OF MATERIAL, LABOR, AND SERVICES

Please list each element of the system, e.g., pipe, manholes, lift stations, meters, valves, fittings, etc.

ITEM	SIZE	QUANTITY	UNIT	COŚT	TOTAL
DTP CT. 50	6''	400	LE	25.00	10,000.00
PVC C-900, DR-18	6"	15	LF	15.00	225.00
M <u>J TEE</u>	<u>10" x6"</u>	2	EA	1000.00	2000.00
GATE VALVE	6"	4	EA	1000.00	4000.00
FIRE HYDRANT	5 <u>1</u> "	3	EA	2000.00	6000.00
90° BEND	6"	2	EA	500.00	1000.00
MJ REDUCER	10" X6"	1	EA	405.00	405.00
BELL RESTRAINTS	6"	2	FA	100.00	200.00
DOUBLE SERVICE	1"	3	EA	400.00	1200.00
SINGLE SERVICE	1"	2	EA	350,00	700_00
	······································				
- 			· · · · · · · · · · · · · · · · · · ·	· · · · · · · · · · · · · · · · · · ·	
	····	·			·····
·····					· · · · · · · · · · · · · · · · · · ·
	~				
	••••••••••••••••••••••••••••••••••••••				
					25,730.00

TOTAL AMOUNT

(If more space is required, use additional page(s). Number each page and include the name of the project).

۰.

<u>،</u> ،

 \boldsymbol{F}_{i}^{i}

. т

This Instrument Prepared By: Lee County Utilities 1500 Monroe Street - 3rd Floor Fort Myers, Florida 33901

PERPETUAL PUBLIC UTILITY EASEMENT GRANT

THIS INDENTURE is made and entered into this _____ day of ______, 2002 by and between ___<u>G & M Estates USA, INC.</u>, Owner, hereinafter referred to as GRANTOR(S), and <u>LEE COUNTY</u>, hereinafter referred to as GRANTEE.

WITNESSETH:

1. For and in consideration of the sum of TEN DOLLARS (\$10.00) and other good and valuable consideration, the receipt of which is hereby acknowledged and accepted, GRANTOR hereby grants, bargains, sells and transfers to the GRANTEE, its successors and assigns, a perpetual public utility easement situated in Lee County, Florida, located and described as set forth in Exhibit "A", attached hereto and made a part hereof.

2. GRANTEE, its successors, appointees and assigns, are granted the right, privilege, and authority to construct, replace, renew, extend and maintain a wastewater collection and/or water distribution system, together with, but not limited to, all necessary service connections, manholes, valves, fire hydrants, lift stations and appurtenances, to be located on, under, across and through the easement which is located on the property described (Exhibit "A"), with the additional right; privilege and authority to remove, replace, repair and enlarge said system, and to trim and remove roots, trees, shrubs, bushes and plants, and remove fences or other improvements which may affect the operation of lines, mains and/or utility facilities.

3. The public utility easement shall not be limited to any particular diameter size or type and/or number of connections to other water/sewer mains for providing water/sewer service to this and any adjacent properties. The total area of his public utility easement is reserved for utility lines, mains, or appurtenant facilities and for any landscaping (excluding trees), walkways, roadways, drainage ways, or similar uses. Houses, fences, buildings, carports, garages, storage sheds, overhangs, or any other structures or portions of structures shall not be constructed on or placed within this easement at anytime, present or future, by GRANTOR, or its heirs, successors or assigns.

Perpetual Easement FULL SIZE

.

4. Title to all utilities constructed and/or placed hereunder by GRANTEE or its agents shall remain in the GRANTEE, GRANTEE's successors, appointees, and/or assigns.

5. Subject to any pre-existing easements for public highways or roads, railroads, laterals, ditches, pipelines and electrical transmission or distribution lines and telephone and cable television lines covering the land herein described, GRANTOR(S) covenant that they are lawfully seized and possessed of the described real property (Exhibit "A"), have good and lawful right and power to sell and convey it, and that the said property is free of any and all liens and encumbrances, except as herein stated, and accordingly, GRANTOR(S) will forever defend the title and terms of this said easement and the quiet possession thereof by GRANTEE against all claims and demands of all other entities.

6. GRANTOR(S), its heirs, successors or assigns, shall indemnify and hold the GRANTEE harmless for any consequential damages to any houses, fences, buildings, carports, garages, storage sheds, overhangs, or any other structures or portions of structures subsequently constructed by GRANTOR(S) in violation of paragraph 3 within the above easement, which result from the required activities of the GRANTEE for any construction, maintenance or repairs to the utilities location within the above-described easement.

7. GRANTEE will be liable for money damages in tort for any injury to or loss of property, personal injury, or death caused by the negligent or wrongful act(s) or omission(s) of any official or employee of the GRANTEE while acting within the scope of the official's or employee's office or employment under circumstances in which a private person would be found to be liable in accordance with the general laws of the State of Florida, and subject to the limitations as set out in Section 768.28, Florida Statutes, as it may be revised or amended from time to time.

8. GRANTEE shall have reasonable right of access across GRANTOR's property for the purposes of reaching the described easement (Exhibit "A") on either paved or unpaved surfaces. Any damage to GRANTOR's property or permitted improvements thereon as the result of such access to the described easement or the construction, maintenance, or repairs located within the described easement shall be restored by GRANTEE, to the condition in which it existed prior to the damage as is reasonably practicable.

9. By acceptance of this easement, the GRANTEE assumes no responsibility for ownership or maintenance of roads. The easement is strictly for utility purposes.

10. This easement shall be binding upon the parties hereto, their successors and assigns.

Perpetual Easement FULL SIZE

IN WITNESS WHEREOF, the GRANTOR has caused this document to be signed on the date and year first above written.

litness Vitness

STATE OF FL

COUNTY OF

M.S. 11 GRANTOR

G & M Estates USA, Inc. By: Michael D. Shrigley, President Title: <u>President</u>

A The foregoing instrument was signed and acknowledged before me this day of April , 2002, by <u>Michael D. Shriqley</u> (Print or Type Name) who has produced <u>Personally</u> <u>Knew</u> (Type of Identification and Number)

as identification, and who (did) (did not) take an oath.

SS:

alvir

Notary Public Signature

Printed Name of Notary Public

Gwen R. Messersmith Commission # CC 829578 Expires June 13, 2003 Bonded Thru Atlantic Bonding Co., Inc.

Notary Commission Number

(Notary Seal)

Perpetual Easement FULL SIZE



GULF SHORE SURVEYING, INC.

 TIM J. PUFAHL, P.L.S.

 30930
 OIL WELL RD., PUNTA GORDA, FL. 33955

 (941)
 639-7800

 •
 FAX: (941)

 639-7600

NICK POULOS, P.L.S. 2112 SE. 11TH ST., CAPE CORAL, FL. 33990 (941) 458-2388 • FAX: (941) 574-3719

PAGE 1 OF 2

FEBRUARY 14, 2002 JOB NO. 0110 FILE 0110L003.LGL

UTILITY EASEMENT

DESCRIPTION

A PARCEL OF LAND SITUATED IN THE STATE OF FLORIDA, COUNTY OF LEE LYING IN SECTION 7, TOWNSHIP 45 SOUTH, RANGE 25 EAST, AND FURTHER DESCRIBED AS FOLLOWS: COMMENCING AT THE INTERSECTION OF THE SOUTH LINE OF THE SOUTHWEST ONE QUARTER (SW 1/4) OF SECTION 7 WITH THE EASTERLY RIGHT OF WAY LINE OF THE SEABOARD COASTLINE RAILROAD; THENCE N.00°19'03"W. ALONG SAID EASTERLY RIGHT OF WAY LINE FOR 1737.67 FEET; THENCE N.89°28'56"E. FOR 437.50 FEET; THENCE S.00°19'03"E. FOR 18.86 FEET ALONG THE WESTERLY SIDE OF A 12.50 FEET WIDE EASEMENT AS RECORDED IN OFFICIAL RECORD BOOK 1105 AT PAGE 1028, LEE COUNTY PUBLIC RECORDS TO THE POINT OF BEGINNING OF THE FOLLOWING DESCRIBED PARCEL OF LAND;

FROM SAID POINT OF BEGINNING; THENCE CONTINUE S.00°19'03"E. FOR 20.00 FEET ALONG SAID WESTERLY LINE TO <u>POINT "A"</u>; THENCE S.89°40'57"W. FOR 367.67 FEET; THENCE N.00°19'03W. FOR 30.00 FEET; THENCE N.89°40'57"E. FOR 20.00 FEET; THENCE S.00°19'03"E, FOR 10.00 FEET; THENCE N.89°40'57"E. FOR 347.67 FEET TO THE POINT OF BEGINNING;

AND

COMMENCE AT THE ABOVE DESCRIBED <u>POINT "A"</u>; THENCE S.00°19'03"E. FOR 83.69 FEET ALONG THE WESTERLY LINE OF SAID EASEMENT AS RECORDED IN OFFICIAL RECORD BOOK 1105 AT PAGE 1028 TO THE POINT OF BEGINNING OF THE FOLLOWING DESCRIBED PARCEL OF LAND;

FROM SAID POINT OF BEGINNING; THENCE CONTINUE S.00°19'03:E. FOR 20.00 FEET ALONG SAID WESTERLY LINE TO <u>POINT "B"</u>; THENCE S.89°40'57"W. FOR 25.00 FEET; THENCE N.00°19'03"W. FOR 20.00 FEET; THENCE N.89°40'57"E. FOR 25.00 FEET TO THE POINT OF BEGINNING;

AND

(CONTINUED ON PAGE 2)

FEBRUARY 14, 2002 JOB NO. 0110 FILE 0110L003.LGL

COMMENCE AT THE ABOVE DESCRIBED <u>POINT "B"</u>; THENCE S.00°19'03"E. FOR 354.22 FEET ALONG THE WESTERLY LINE OF SAID EASEMENT AS RECORDED IN OFFICIAL RECORD BOOK 1105 AT PAGE 1028 TO THE POINT OF BEGINNING OF THE FOLLOWING DESCRIBED PARCEL OF LAND;

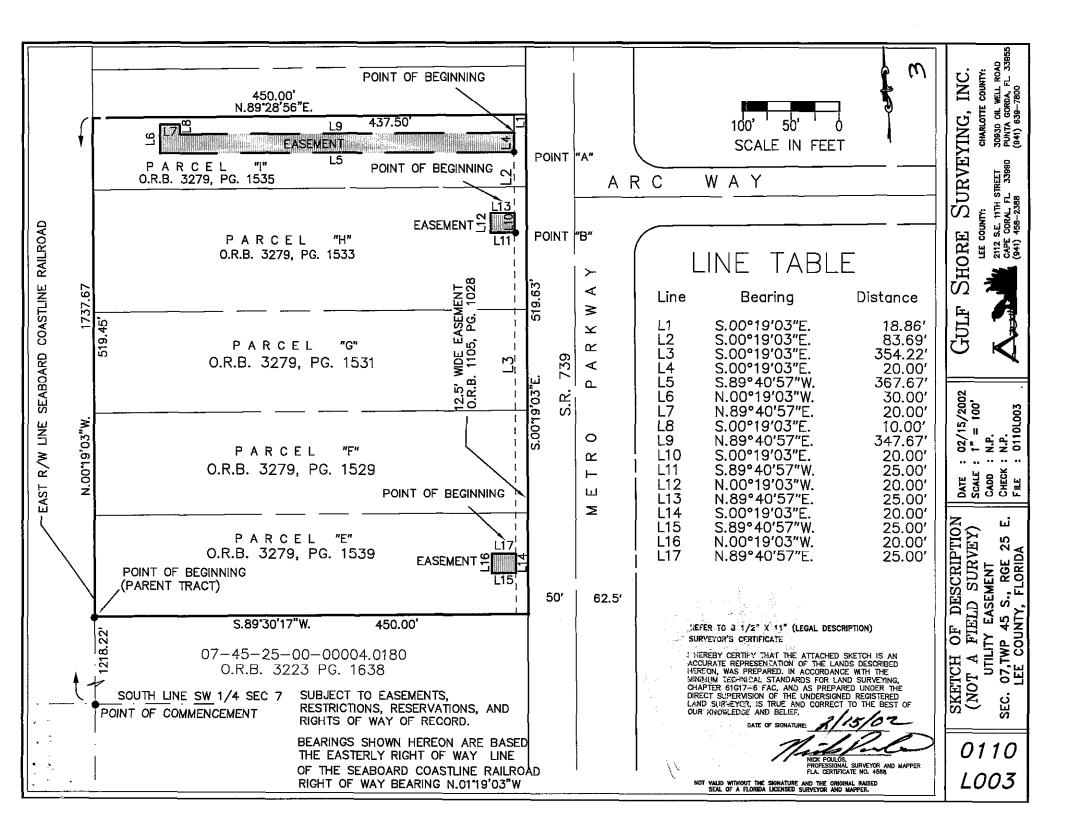
FROM SAID POINT OF BEGINNING; THENCE CONTINUE S.00°19'03:E. FOR 20.00 FEET ALONG SAID WESTERLY LINE; THENCE S.89°40'57"W. FOR 25.00 FEET; THENCE N.00°19'03"W. FOR 20.00 FEET; THENCE N.89°40'57"E. FOR 25.00 FEET TO THE POINT OF BEGINNING;

BEARINGS ARE ASSUMED AND BASED ON THE WESTERLY RIGHT OF WAY LINE OF METRO PARKWAY AS BEARING S.00°19'03"E.

SUBJECT TO EASEMENTS, RESTRICTIONS, RESERVATIONS AND RIGHTS OF WAY OF RECORD.

REFER TO 8 1/2 X 11 SKETCH. GULF SHORE SURVEYING, INC.

NICK POULOS, PROFESSIONAL SURVEYOR AND MAPPER FLORIDA CERTIFICATE NO. 4568





Bean, Whitaker, Lutz & Kareh, Inc. 13041 McGregor Boulevard, Suite 1 Fort Myers, Florida 33919-5910 email - fmoffice@bwlk.net (Ph) 941-481-1331 (Fax) 941-481-1073

Description of a Water Main Utility Easement Lying in Section 7, Township 45 South, Range 25 East Lee County, Florida (Parcels "E", "F", "G" and "H" - Water Main Utility Easement)

A parcel of land situated in the State of Florida, County of Lee, lying in Section 7, Township 45 South, Range 25 East and further described as follows:

Commencing at the intersection of the south line of the Southwest One Quarter (SW 1/4) of Section 7 with the easterly right-of-way line of the Seaboard Coastline Railroad; thence N00°19'03"W along said easterly right-of-way line for 1787.67 feet to the southwest corner of Parcel "J"; thence continue N00°19'03"W for 194.00 feet; thence N89°28'56"E for 450.00 feet to the westerly right-of-way line of Metro Parkway (100 feet wide); thence S00°19'03"E along said westerly right-of-way for 194.00 feet to the southeast corner of said Parcel "J"; thence S89°28'56"W along the southerly line of said Parcel "J" for 12.50 feet to the Point of Beginning; thence continue S89°28'56"W for 6.00 feet; thence S00°19'03"E for 29.89 feet; thence S38°42'13"W for 36.05 feet; thence S00°19'03"E for 471.98 feet; thence N89°40'57"E for 20.00 feet; thence N00°19'03"W for 61.51 feet; thence N89°40'57"E for 8.70 feet; thence N00°19'03"W for 20.00 feet; thence S89°40'57"W for 8.70 feet; thence N00°19'03"W for 383.39 feet; thence N38°42'13"E for 13.81 feet; thence N00°19'03"W for 54.27 feet to the Point of Beginning.

Containing 10,293 square feet, more or less.

Bearings are assumed based on the westerly right-of-way line of said Metro Parkway as bearing S00°19'03"E.

Subject to easements, restrictions, reservations and right-of-way of recorded (recorded and unrecorded, written and unwritten).

Bean, Whitaker, Lutz & Kareh, Inc. (LB 4919)

Scott C. Whitaker, P.S.M. 4324

32319DESC1

PRINCIPALS:

JOSEPH L. LUTZ, PSM

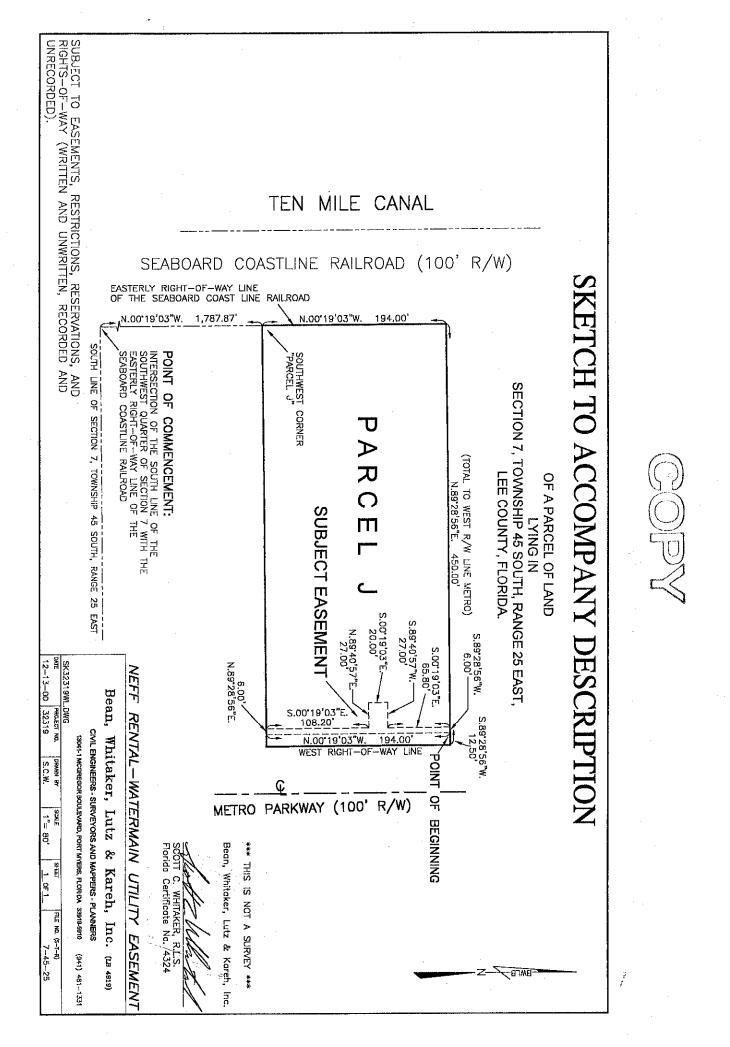
WILLIAM E. BEAN, PSM, CHAIRMAN

SCOTT C. WHITAKER, PSM, PRESIDENT

2/6/02

VEYORS AND MAPPERS - PLANNERS CONSULTING ENGINEERS AHMAD R. KAREH, PE, MSCE, VICE PRESIDENT

ASSOCIATES: CHARLES D. KNIGHT, PSM ELWOOD FINEFIELD, PSM TRACY N. BEAN, AICP PAUL T. POKORNY, PE



.

5



Bean, Whitaker, Lutz & Kareh, Inc. 13041 McGregor Boulevard, Suite 1 Fort Myers, Florida 33919-5910 email – fmoffice@bwlk.net (Ph) 941-481-1331 (Fax) 941-481-1073

Description of a Water Main Utility Easement Lying in Section 7, Township 45 South, Range 25 East Lee County, Florida (Parcel J - Water Main Utility Easement)

A parcel of land situated in the State of Florida, County of Lee, lying in Section 7, Township 45 South, Range 25 East and further described as follows:

Commencing at the intersection of the south line of said Southwest One Quarter (SW 1/4) of Section 7 with the easterly right-of-way line of the Seaboard Coastline Railroad; thence N00°19'03"W along said easterly right-of-way line for 1,787.87 feet to the southwest corner of "Parcel J"; thence continue N00°19'03"W for 194.00 feet; thence N89°28'56"E for 450.00 feet to the westerly right-of-way line of Metro Parkway (100 feet wide); thence S89°28'56"W (retracing the previous call) for 12.50 feet to the <u>Point of Beginning</u>; thence continue S89°28'56"W for 6.00 feet; thence S00°19'03"E for 65.80 feet; thence S89°40'57"W for 27.00 feet; thence S00°19'03"E for 20.00 feet; thence N89°40'57"E for 27.00 feet; thence S00°19'03"E for 108.20 feet to the southerly line of said "Parcel J"; thence N89°28'56"E along said southerly line for 6.00 feet; thence N00°19'03"W parallel with and 12.50 feet westerly of the west right-of-way line of said Metro Parkway for 194.00 feet to the <u>Point of Beginning</u>.

Containing 1,704 square feet, more or less.

Bearings are assumed based on the westerly right-of-way line of said Metro Parkway as bearing S00°19'03"E.

Subject to easements, restrictions, reservations and rights-of-way of record (recorded and unrecorded, written and unwritten).

Bean, Whitaker, Lutz & Kareh, Inc. (LB 4919)

Scott C. Whitaker, P.S.M. 4324

ASSOCIATES: H.FRANKLIN FORAN, PE T. DEAN MARTIN, PE GHARLES D. KNIGHT, PSM TRACY N. BEAN, AICP

32319

WILLIAM E. BEAN, PSM, CHAIRMAN

SCOTT C. WHITAKER, PSM, PRESIDENT

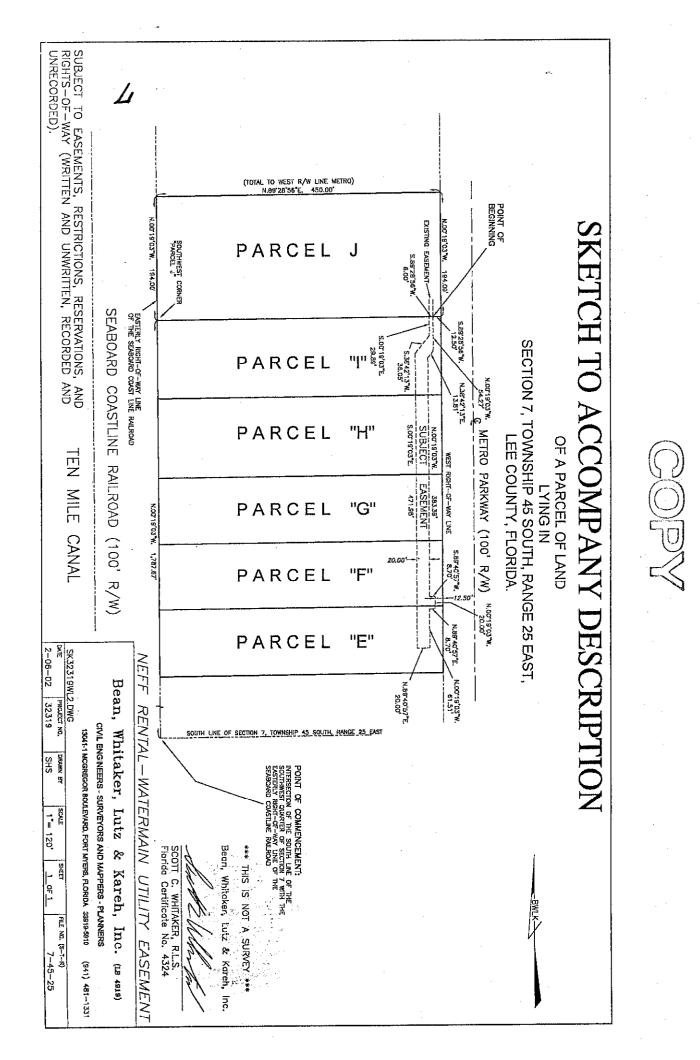
AHMAD R. KAREH, PE, MSCE, VICE PRESIDENT

PRINCIPALS:

JOSEPH L. LUTZ, PSM.

12/13/00

CIVIL ENGINEERS - SURVEYORS AND MAPPERS - PLANNERS



	(C(D))	7
	(PLEASE READ INSTRUCTIONS ON THE BACK OF	REAL PROPERTY ACCEPTABLE THIS FORM BEFORE COMPLETING)
1.	Parcel Identification Number (If Parcel ID not available	ping, enter numbers as shown below.
	please call County Property 0745250000040230 AND 0250 Appraiser's Office) →	Property was improved
2.	Mark (x) all Multi-parcel Transaction is a split that apply transaction? → Image: Constant (College) X Constant (College) G & M ESTATES USA INC Image: College) X	with building(s) at time of sale/transfer?
3.	Grantor (Seller): Grant HOTATES OSA THO Last 6530 HIGHCROFT DRIVE, NAPLES FL 34119	Corporate Name (if applicable)
_	LEE CO. BD. OF COUNTY COMMISSIONERS	State Zip Code Phone No.
4.	Grantee (Buyer): Last First MI P. O. BOX 398, FT. MYERS FL 33902	Corporate Name (if applicable) (239) 479–8181
5.		State Zip Code Phone No.
-	Month Day Year (Round to the nearest dollar.)	County Code Located In 4 6 County Code (County Codes on Reverse
6.	Type of Document Contract/Agreement X Other 7. Are any mortgages on th outstanding mortgage bases Warranty Quit Claim EASEMENT (Round to the nearest dollar.) \$	
8.	To the best of your knowledge, were there unusual circumstances or conditions to the sale such as: Forced sale by court order? Foreclosure pending? Distress Sale? Title defects? Co Sale of a partial or undivided interest? Related to seller by blood or marriage.	
9.		pes of financing:
	Conventional Seller Provided Contract for Deed	Other
10.	Institutional/ Property Type: Residential Commercial Industrial Agricultural Miscellaneous Mark (x) all that apply	Government Vacant Acreage Timeshare
	i. To the best of your knowledge, was personal property included in the sale/transfer? If "Yes", please state the amount attributable to the personal property. (Round to the nearest dollar.)	
	 Amount of Documentary Stamp Tax If <u>no tax</u> is due in number 12, is deed exempt from Documentary Stamp Tax under 8. 201.021 	
	Under penalties of perjury, I declare that I have read the foregoing return and that/the fa than the taxpayer, his/her declaration is based on all information of which hyper has an	adts stated in it are true. If prepared by someone other
	Signature of Grantor or Grantee or Agent	DateDateDate
_	WARNING: FAILURE TO FILE THIS RETURN OR ALTERNATIVE FORM APPROVED BY THE DEPARTMENT OF F OTHER PENALTY IMPOSED BY THE REVENUE LAW OF FLORIDA.	REVENUE SHALL RESULT IN A PENALTY OF \$25.00 IN ADDITION TO ANY
	(To be completed by the Clerk of the Circuit Court's Office)	Clerks Date Stamp
(O. R. Book	
Pa	and Page Number	,
F	File Number	
Da	Pate Recorded Month Day Year	
14.0.11		CANARY COPY TO PROPERTY APPRAISER

WHITE COPY TO DEPARTMENT OF REVENUE OFFICE

÷.,

CANARY COPY TO PROPERTY APPRAISER



TO: LEE COUNTY FINANCE DEPARTMENT

FROM:	UTILITIES	ENGINEERING
FNUW.		

O. R. COPIES _____

CASE #/INDEX FEE ____

DESCRIPTION OF SERVICE _____

AMOUNT OF FEE INCURRED \$ _____

PLAT COPIES

(Department)

SUE GULLEDGE

A. AUTHORIZATION:

This transmittal authorizes the <u>UTIL</u> . ENGINEERING	
office to incur expenses for filing/records against:	ARK AND NEFF RENTAL, PHASE I & II (EASEMENT)
ORIGINAL EASEMENT TO MINUTES AFTER RECORDING WITH COPY TO SUE GULLEDGE, UTILITIES	, <u>Fue</u> Gulledge Ste GULLERGE Signature Authorization
B. SERVICE RECEIVED: RECORDING	

(date)

(DEPUTY CLERK)

(CUSTOMER) (DEPT.) THIS FORM GOES TO CASHIER WITH REGULAR RECEIPT ATTACHED

C. INVOICE INFORMATION: (FOR CLERK'S DEPARTMENT ONLY)

REC'D _____

ENTERED _____

CUST. # _____

INV. # _____

PLEASE REMIT TO: Clerk's Accounting P.O. BOX 2396 FORT MYERS, FLORIDA 33902-2396 White - FINANCE Yellow - DEPT FISCAL OFFICER Pink - CLERK'S OFFICE