### LEE COUNTY BOARD OF COUNTY COMMISSIONERS AGENDA ITEM SUMMARY BLUE SHEET NO:20020245

### **1. REQUESTED MOTION:**

U

ACTION REQUESTED: Accept a Petition VAC2002-00008 to vacate the south 30' of a 40' Buffer and Drainage easement located along the north side of lots 7 through 22, of Wellington Subdivision, Ft. Myers, FL, on Winkler Road, south of Gladiolus, according to the plat thereof as recorded in Plat Book 62, Pages 56 through 58 of the Public Records of Lee County, Florida, less and except the east 15' and the west 20', and adopt a Resolution setting a Public Hearing for <u>5:00</u> p.m. on the <u>11th</u> day of <u>June</u>, 2002.

WHY ACTION IS NECESSARY: Vacates the easement on the north side of the residential lots, to allow for expansion of the said lots to build pools. This easement was formerly part of the I.D.D. Canal vacated per resolution 91-03-34. This will not be necessary to accommodate future drainage.

WHAT THE ACTION ACCOMPLISHES: Sets the time and date of the Public Hearing.

2. DEPARTMENTAL COMMISSION DIST		<u>.Y:</u>	C	4B	<u>3. MEETING DATE:</u> 05-14-2	2002
4. AGENDA <u>X</u> CONSENT ADMINISTRATIVE APPE ALS PUBLIC TIME REQUIRED:	(Specify) STA ORI X ADI	REMENT/ VIUTE DINANCE MIN. CODI HER	/PURPOSE	<u>.</u>	6. REQUESTOR OF INF A. COMMISSIONER B. DEPARTMENT C. DIVISION Development Se BY Peter J. Eckenrode, Director	
7. BACKGROUND:						
The complete Petition to	Vacate was s	ubmitted by	Mr. Claude	Blacington.		
LOCATION: TheBuffe Fl., according to the plat 03, Township 46, Range	r and Drainas thereof as rec 24, less and e	ge Easement corded in Pla xcept the eas	is located al t Book 62, F st 15' and the	ong the north side of lo ages 56 through 58 of t west 20' thereof. Proje	ts 7 through 22, of Wellington Subdiv he Public Records of Lee County, Flo ct is located on Winkler Road, south o	ision, Ft. Myers, rida, Section of Gladiolus.
Documentation pertainir	ng to this Peti	tion to Vaca	te is available	e for viewing at the Off	ice of Lee Cares.	
There are no objections t	to this Petition	n to Vacate.	Staff recom	mends the scheduling c	f the Public Hearing.	
Attached to this Blue she	eet is the Petit	ion to Vacat	e, the Resolu	ntion to set the Public H	Jearing, and the Notice of Public Hear	ing.
8.MANAGEMENT RE	ECOMMEN	DATIONS				
		.•				
			<u>9. RECO</u>	MMENDED APPRO	<u>VAL</u>	
A Department Director	B Purchasing or Contracts	C Human Rel.	D Other	E County Attorney	County Administration	G County Manager
Many 67655	N⁄A	N/A		A MARINE	29/02 10 0 4 30/02 11.30 01	108 4-3000
10. COMMISSION AC APPROVED	receivi Ti <u>on</u> ;jnty 4:	ADMIN.	0	TRECAR.	RECVO. 713102- by CO. ATTY.	
DEFERRED OTHER		ADMIN. DED TO:		by co. ATTY.	CO. AYTY. FORMARDED TO:	
	8\blueshnet	0 100		Devel Sucs	FORMARDED TO:	

415102

### **PETITION TO VACATE**

Case Number: VAC2002-00008

Petitioner(s), <u>See attached sheet for list of all Petitioners</u> requests the Board of County Commissioners of Lee County, Florida, to grant this Petition to Vacate and states as follows:

1. Petitioner(s) mailing address, <u>See attached</u>

2. In accordance with Florida Statute (F.S.) Chapter 177 and Lee County Administrative Code (LCAC) 13-1, Petitioner desires to vacate the public's interest in the easement, plat or portion of a plat legally described in the attached Exhibit "A".

3. A sketch showing the area the Petitioner desires to vacate is attached as Exhibit "B".

- 4. Proof Petitioner paid all applicable state and county taxes is attached as Exhibit "C".
- 5. Petitioner is fee simple title holder to the underlying land sought to be vacated.
- 6. Petitioner did provide notice to all affected property owners concerning the intent of this Petition in accordance with the LCAC 13-1.

7. In accordance with letters of review and recommendation provided by various governmental and utility entities, it is apparent if the Board grants the Petitioner's request, it will not affect the ownership or right of convenient access of persons owning other parts of the subdivision.

Wherefore, Petitioner respectfully requests the Board of County Commissioners adopt A a Resolution granting the Petition to Vacate.

By:

Respectfully Submitted.

Petitioner Signature David Edwards 16524 Wellington Lakes Cir.,Lot 7 Ft. Myers, FL 33908 Printed Name

Petitionel Signature Emily W. Edwards 16524 Wellington Lakes Cir.,Lot 7 Ft. Myers, FL 33908 Printed Name

U:\200203\VAC20020.000\8\13-1PET.WPD

Page 1 of 4

By: By: Petitioner Signature Petitioner Signature Gary P. Deluccca Laura L. Delucca 16528 Wellington Lakes Cir.,Lot 8 16528 Wellington Lakes Cir.,Lot 8 Ft. Myers, FL 33908 Ft. Myers, FL 33908 Printed Name **Printed Name** -um By: By: Petitioner Signature etitioner Signature Robert L. Tressel Tasha N. Tressel 16532 Wellington Lakes Cir.,Lot 9 16532 Wellington Lakes Cir.,Lot 9 Ft. Myers, FL 33908 Ft. Myers, FL 33908 Printed Name **Printed Name** By: By: Petitioner Signature Petitioner Signature Herbert Fo Howard Lillian M. Howard 16536 Wellington Lakes Cir.,Lot 10 16536 Wellington Lakes Cir.,Lot 10 Ft. Myers, FL 33908 ( Ft. Myers) FL 33908 Printed Name Printed Name-> By: By: Petitioner Signature Petitioner Signature Vincent J. Serrone Linda Serrone 16540 Wellington Lakes Cir.,Lot 16540 Wellington Lakes Cir ..Lot 1 Ft. Myers, FL 33908 Ft. Myers, FL 33908 Printed Name Printed Name T. MUAN By: MATY By: Petitioner Signature Petitioner Signature Michael E. Music Christine P. Music 16544 Wellington Lakes Cir.,Lot 12 6544 Wellington Lakes Cir.,Lot 12 **Printed Name** Printed Name for Godser By: By: 1 ALA in the second Petitioner Signature **Petitioner Signature** Anna K. Sexton Kevin Godsea 16548 Wellington Lakes Cir.,Lot 13 16548 Wellington Lakes Cir.,Lot 13 Ft. Myers, FL 33908 Ft. Mvers. FL 33908 Printed Name Printed Name

U:\200203\VAC20020.000\8\13-1PET.WPD

Page 2 of 4

Kutham M. Swiatek By: By: mana an Petitioner Signature Petitioner Signature Norman J. Swiatek Ruthann M. Swiatek 16552 Wellington Lakes Cir.,Lot 14 16552 Wellington Lakes Cir.,Lot 14 Ft. Myers, FL 33908 Ft. Myers, FL 33908 Printed Name Printed Name Vuly OH By: By: Petitioner Signature Petitioner Signature Kelly Jo Obrien PASTORE 16556 Wellington Lakes Cir .. Lot 15 Ft. Myers. FL 33908 **Printed Name** Printed Name By: Dam E. By: Petitioner Signature Petitioner Signatu Garv Éugene Toops Regina Toops 16560 Wellington Lakes Cir .. Lot 16 16560 Wellington Lakes Cir. Lot 16 Ft. Myers, FL 33908 Ft. Myers, FL 33908 Printed Name Printed Name Verdall Imchon By: Bv: Petitioner Signature Petitioner Signature Wendell J. McComb M. Marilou McComb 16564 Wellington Lakes Cir.,Lot 17 16564 Wellington Lakes Cir.,Lot 1 Ft. Myers, FL 33908 Ft. Myers, FL 33908 Printed Name Printed Name Ernest #1 By: By: Vo bee. Petitioner Signature Pétitioner Signature Ernest Carpenter Roberta Carpenter 16568 Wellington Lakes Cir.,Lot 18 16568 Wellington Lakes Cir.,Lot 18 Ft. Myers, FL 33908 Ft. Myers, FL 33908 Printed Name Printed Name Charles Withoush By: By: Petitioner Signature Petitioner Signature Charles Witkoeski Angie Witkoeski 16572 Wellington Lakes Cir., Lot 19 16572 Wellington Lakes Cir. Lot 19 Ft. Myers, FL 33908 Ft. Myers, FL 33908 Printed Name Printed Name

U:\200203\VAC20020.000\8\13-1PET.WPD.

Page 3 of 4

By: By: Petitioner Signature Petitioner Signature Frederick J. Tyson Shirley J. Tyson 16576 Wellington Lakes Cir.,Lot 20 16576 Wellington Lakes Cir.,Lot 20 Ft. Myers, FL 33908 Ft. Myers, FL 33908 Printed Name Printed Name andreem Bleeckington Claude Blackington By: Bγ: Petitioner Signature Petitioner Signature Claude Blackington Sandra Blackington 16580 Wellington Lakes Cir., Lot 21 16580 Wellington LaKes Cir.,Lot 21 Ft. Myers, FL 33908 Ft., Myers, FL 33908 Printed Name Printed Name By: By: Petitioner Signature Petitioner Signature Esposito Antonio Kathleen Milovich 16584 Wellington Lakes Cir., Lot 22 16584 Wellington Lakes Cir ., Lot 22 Ft. Myers, FL 33908 Ft. Myers, FL 33908 Printed Name **Printed Name** 1 -1 W  $\mathbb{R}$ 000000

EMERGENCY ACCESS EASEMENT BRACKEN WAY STACHORN WAY HASE II FERNWALK - PHASE I PLAT BOOK 56 PAGE 49-50 GE 79-80 ١. BLOCK A 29 30 31 32 33 34 35 36 37 N.89'41'53"E. 1272.68' 30' I.D.D. CANAL "P" VACATED PER RESOLUTION 91-03-34 unicon 4-10-97 Survey plat Acints Enophermin SEWMD Permit 36-03293-P See Mork white tissue drainog<sup>12</sup>

NW 1/4 SW 1/4 LESS EAST 50'



### WELLINGTON HOMEOWNERS ASSOCIATION EASEMENT VACATION ESCROW RECORD - LOTS 7 - 22

		3/29/01		Easement
		survey	In favor	escrow
Lot no.		returned	of vacation	monry
7	David & Emily Edwards	yes	yes	\$ 75.00
	16524 Wellington Lakes Circle			
8	Gary & LauraDeLucca	yes	yes	75.00
	16528 Wellington Lakes Circle			
9	Robert & TashaTressel	yes	yes	80.00
	16532 Wellington Lakes Circle			
10	Herbert & Lillian Howard	yes	yes	75.00
	16536 Wellington Lakes Circle			
11	Vincent & Linda Serrone	yes	yes	75.00
	16540 Wellington Lakes Circle		,,,,,,,,,,,,,,,,,,,,,,,,,,,,,,,,,,,,,,,	
12	Michael & Cristine Music	yes	yes	75.00
	16544 Wellington Lakes Circle	r -		
13	Kevin & Anne Godsea	yes	yes	75.00
	16548 Wellington Lakes Circle		,	
14	Norman & Ruthann Swiatek	yes	yes	75.00
	16552 Wellington Lakes Circle			
15	Kelly Pastore	no	yes by	75.00
	16556 Wellington Lakes Circle		sending \$	10,00
16	Gary & Regina Toops	yes	yes	75.00
	16560 Wellington Lakes Circle		,	14100
17	Wendell & Marilou McComb	yes	yes	75.00
	16564 Wellington Lakes Circle			,,,,,,
18	Ernest & Roberta Carpenter	yes	yes	75.00
	16568 Wellington Lakes Circle		500	, 5.00
19	Colonial Homes	no	agreed with	75.00
	16572 Wellington Lakes Circle		majority	,,,,,,,,,,,,,,,,,,,,,,,,,,,,,,,,,,,,,,,
20	Frederick & Shirley Tyson	yes	yes	75.00
	16576 Wellington Lakes Circle	,	J 00	75.00
21	Claude & Sandra Blackington	yes	yes	75.00
	16580 Wellington Lakes Circle	,	,	75.00
22	Antonio Exposito & Kathleen Milovich	yes	yes	75.00
	16584 Wellington Lakes Circle	,	903	75.00

Total escrow money collected \$ 1,205.00

Searching the Real Estate Tax Roll for Account "0346240600000070" has returned 3 records.

Page 1 of 1

For a DETAIL explanation of a specific property displayed, Click on the underlined Account numbers in the column on the left of the table.

### FOR A DEFINITION OF THE ABBREVIATION IN THE TAX STATUS COLUMN, CLICK ON LEGEND.

Account	Tax Year	Owner Name and Address	Legal Description	Tax Status Legend	Prior Year(s) Taxes Due
03-46-24-06-00000.0070	1999	EDWARDS DAVID S + EMILY W 16524 WELLINGTON LAKES CIR FORT MYERS FL 33908 USA	WELLINGTON PB 62 PGS 56-58 LOT 7	PAID	Click here for outstanding taxes
03-46-24-06-00000.0070	2000	EDWARDS DAVID S + EMILY W 16524 WELLINGTON LAKES CIR FORT MYERS FL 33908 USA	WELLINGTON PB 62 PGS 56-58 LOT 7	PAID	Click here for outstanding taxes
03-46-24-06-00000.0070	2001	EDWARDS DAVID S + EMILY W 16524 WELLINGTON LAKES CIR FORT MYERS FL 33908 USA	WELLINGTON PB 62 PGS 56-58 LOT 7	PAID	Click here for outstanding taxes

### **PRINTING INSTRUCTIONS:**

http://www.leetc.com/Taxes/TaxRollSearchResults.asp

### Searching the Real Estate Tax Roll for Account "0346240600000080" has returned 3 records.

### Page 1 of 1

For a DETAIL explanation of a specific property displayed, Click on the underlined Account numbers in the column on the left of the table.

### FOR A DEFINITION OF THE ABBREVIATION IN THE TAX STATUS COLUMN, CLICK ON LEGEND.

Account	Tax Year	Owner Name and Address	Legal Description	Tax Status Legend	Prior Year(s) Taxes Due
03-46-24-06-00000.0080	1999	DELUCCA GARY P + LAURA L 16528 WELLINGTON LAKES CIR FORT MYERS FL 33908 USA	WELLINGTON PB 62 PGS 56-58 LOT 8	PAID	<u>Click here</u> for outstanding taxes
03-46-24-06-00000.0080		DELUCCA GARY P + LAURA L 16528 WELLINGTON LAKES CIR FORT MYERS FL 33908 USA	WELLINGTON PB 62 PGS 56-58 LOT 8	PAID	Click here for outstanding taxes
03-46-24-06-00000.0080	2001	IFODT MVERS FL 33008	WELLINGTON PB 62 PGS 56-58 LOT 8	PAID	Click here for outstanding taxes

### **PRINTING INSTRUCTIONS:**

3

1/21/02

EXHIBI

## Searching the Real Estate Tax Roll for Account "034624060000000000" has returned 3 records.

### Page 1 of 1

For a DETAIL explanation of a specific property displayed, Click on the underlined Account numbers in the column on the left of the table.

Ì

# FOR A DEFINITION OF THE ABBREVIATION IN THE TAX STATUS COLUMN, CLICK ON LEGEND.

E-J LIBIHX3

Account	Tax Year	Owner Name and Address	Legal Description Legend Tax Status Prior Year(s) Legend Taxes Due	Tax Status Legend	Prior Year(s) Taxes Due
03-46-24-06-00000.0090	1999	TRESSEL ROBERT L + TASHA N 16532 WELLINGTON LAKES CIR FORT MYERS FL 33908 USA	WELLINGTON PB 62 PGS 56-58 LOT 9	PAID	<u>Click here</u> <u>for</u> <u>outstanding</u> <u>taxes</u>
03-46-24-06-00000.0090	2000	TRESSEL ROBERT L + TASHA N 16532 WELLINGTON LAKES CIR FORT MYERS FL 33908 USA WELLINGTON LAKES CIR PB 62 PGS 56-58 LOT 9	WELLINGTON PB 62 PGS 56-58 LOT 9	PAID	Click here for outstanding taxes
03-46-24-06-00000.0090	2001	TRESSEL ROBERT L + TASHA N 16532 WELLINGTON LAKES CIR FORT MYERS FL 33908 USA	WELLINGTON PB 62 PGS 56-58 LOT 9	PAID	Click here for outstanding taxes

### Searching the Real Estate Tax Roll for Account "03462406000000100" has returned 3 records.

### Page 1 of 1

For a DETAIL explanation of a specific property displayed, Click on the underlined Account numbers in the column on the left of the table.

### FOR A DEFINITION OF THE ABBREVIATION IN THE TAX STATUS COLUMN, CLICK ON LEGEND.

Account	Tax Year	Owner Name and Address	Legal Description	Tax Status Legend	Prior Year(s) Taxes Due
03-46-24-06-00000.0100	1999	I6536 WELLINGTON LAKES CIR	WELLINGTON PB 62 PGS 56-58 LOT 10	PAID	Click here for outstanding taxes
03-46-24-06-00000.0100	2000		WELLINGTON PB 62 PGS 56-58 LOT 10	PAID	Click here for outstanding taxes
03-46-24-06-00000.0100	2001		WELLINGTON PB 62 PGS 56-58 LOT 10	PAID	Click here for outstanding taxes

## Searching the Real Estate Tax Roll for Account "0346240600000110" has returned 3 records.

### Page 1 of 1

For a DETAIL explanation of a specific property displayed, Click on the underlined Account numbers in the column on the left of the table. 2

# FOR A DEFINITION OF THE ABBREVIATION IN THE TAX STATUS COLUMN, CLICK ON LEGEND.

Account	Tax Year	<b>Owner Name and Address</b>	Legal DescriptionTax StatusPrior Year(s)LegendTaxes Due	Tax Status Legend	Prior Year(s) Taxes Due
03-46-24-06-00000.0110	1999	NEVEL BRIAN R + JANET L 16540 WELLINGTON LAKES CIR FORT MYERS FL 33908 USA WELLINGTON PB 62 PGS 56-58 LOT 11	WELLINGTON PB 62 PGS 56-58 LOT 11	DAID	Click here for outstanding taxes
03-46-24-06-00000.0110	2000	RYAN ANGELA J + DANIEL J 16540 WELLINGTON LAKES CIR FORT MYERS FL 33908 USA	WELLINGTON PB 62 PGS 56-58 LOT 11	PAID	Click here for outstanding taxes
03-46-24-06-00000.0110	2001	SERRONE VINCENT J + LINDA 16540 WELLINGTON LAKES CIR FORT MYERS FL 33908 USA	WELLINGTON PB 62 PGS 56-58 LOT 11	PAID	Click here for outstanding taxes

)

S.J LIBIHX3

### Page 1 of 2

### TAXES TAX ROLL SEARCH RESULTS

### Searching the Real Estate Tax Roll for Account "03462406000000120" has returned 3 records.

Page 1 of 1

For a DETAIL explanation of a specific property displayed, Click on the underlined Account numbers in the column on the left of the table.

### FOR A DEFINITION OF THE ABBREVIATION IN THE TAX STATUS COLUMN, CLICK ON LEGEND.

Account	Tax Year	Owner Name and Address	Legal Description	Tax Status Legend	Prior Year(s) Taxcs Due
03-46-24-06-00000.0120	1999 ·	FORT MYERS FL 33908	PB 62 PGS 56-58 LOT 12	PAID	Click here for outstanding taxes
03-46-24-06-00000.0120	L 2000 L	MUSIC MICHAEL E + CHRISTINE P 16544 WELLINGTON LAKES CIR FORT MYERS FL 33908 USA	WELLINGTON PB 62 PGS 56-58 LOT 12	PAID	Click here for outstanding taxes
03-46-24-06-00000.0120	2001	IFURI MIYERS EC 3390X J	WELLINGTON PB 62 PGS 56-58 LOT 12	PAID	Click here for outstanding taxes

### **PRINTING INSTRUCTIONS:**

らい

### Searching the Real Estate Tax Roll for Account "0346240600000130" has returned 3 records.

### Page 1 of 1

For a DETAIL explanation of a specific property displayed, Click on the underlined Account numbers in the column on the left of the table.

### FOR A DEFINITION OF THE ABBREVIATION IN THE TAX STATUS COLUMN, CLICK ON LEGEND.

Account	Tax Year	Owner Name and Address	Legal Description	Tax Status Legend	Prior Year(s) Taxes Due
03-46-24-06-00000.0130	. 1999	9311 COLLEGE PKWY STE I FT MVERS FL 33919	WELLINGTON PB 62 PGS 56-58 LOT 13	PAID	Click here for outstanding taxes
03-46-24-06-00000.0130	2000	16548 WELLINGTON LAKES CIR	WELLINGTON PB 62 PGS 56-58 LOT 13	PAID	Click here for outstanding taxes
03-46-24-06-00000.0130	2001	SEXTON ANNA K + 16548 WELLINGTON LAKES CIR FORT MYERS FL 33908 USA	WELLINGTON PB 62 PGS 56-58 LOT 13	PAID	Click here for outstanding taxes

### **PRINTING INSTRUCTIONS:**

http://www.leetc.com/Taxes/TaxRollSearchResults.asp

EXHIBIT C.7

### Searching the Real Estate Tax Roll for Account "0346240600000140" has returned 3 records.

### Page 1 of 1

For a DETAIL explanation of a specific property displayed, Click on the underlined Account numbers in the column on the left of the table.

### FOR A DEFINITION OF THE ABBREVIATION IN THE TAX STATUS COLUMN, CLICK ON LEGEND.

Account	Tax Year	Owner Name and Address	Legal Description	Tax Status Legend	Prior Year(s) Taxes Due
03-46-24-06-00000.0140	1999	FT MYERS FL 33919 USA	WELLINGTON PB 62 PGS 56-58 LOT 14	PAID	Click here for outstanding taxes
03-46-24-06-00000.0140	2000	USA	PB 62 PGS 56-58 Lot 14	PAID	Click here for outstanding taxes
03-46-24-06-00000.0140	2001	SWIATEK NORMAN J + RUTHANN M 16552 WELLINGTON LAKES CIR FORT MYERS FL 33908 USA	WELLINGTON PB 62 PGS 56-58 LOT 14	PAID	Click here for outstanding taxes

ts
sul
Re
C.
arcl
se Se
_
Ξ
2
24
Tax
H
Ity
H
no
Ū.
5
ခ
بد

۰,

### TAX ROLL SEARCH RESULTS

## Searching the Real Estate Tax Roll for Account "03462406000000150" has returned 3 records.

### Page 1 of 1

For a DETAIL explanation of a specific property displayed, Click on the underlined Account numbers in the column on the left of the table. j

# FOR A DEFINITION OF THE ABBREVIATION IN THE TAX STATUS COLUMN, CLICK ON LEGEND.

LIGIAX

6-2

Account	Tax Year	Owner Name and Address	Legal DescriptionTax StatusPrior Year(s)Legal DescriptionLegendTaxes Due	Tax Status Legend	Prior Year(s Taxes Due
03-46-24-06-00000.0150	, 1999	OBRIEN KELLY JO 16556 WELLINGTON LAKES CIR FORT MYERS FL 33908 USA LOT 15	WELLINGTON PB 62 PGS 56-58 LOT 15	PAID	Click here for outstanding taxes
03-46-24-06-00000.0150	2000	OBRIEN KELLY JO 16556 WELLINGTON LAKES CIR FORT MYERS FL 33908 USA LOT 15	WELLINGTON PB 62 PGS 56-58 LOT 15	PAID	Click here for outstanding taxes
03-46-24-06-00000.0150	2001	OBRIEN KELLY JO 16556 WELLINGTON LAKES CIR FORT MYERS FL 33908 USA	WELLINGTON PB 62 PGS 56-58 LOT 15	PAID	Click here for outstanding taxes

Ì

### Searching the Real Estate Tax Roll for Account "0346240600000160" has returned 3 records.

### Page 1 of 1

For a DETAIL explanation of a specific property displayed, Click on the underlined Account numbers in the column on the left of the table.

### FOR A DEFINITION OF THE ABBREVIATION IN THE TAX STATUS COLUMN, CLICK ON LEGEND.

Account	Tax Year	Owner Name and Address	Legal Description	Tax Status <u>Legend</u>	Prior Year(s) Taxes Due
03-46-24-06-00000.0160	]	TOOPS GARY EUGENE + 16560 WELLINGTON LAKES CIR FORT MYERS FL 33908 USA	WELLINGTON PB 62 PGS 56-58 LOT 16	PAID	Click here for outstanding taxes
03-46-24-06-00000.0160	2000	16560 WELLINGTON LAKES CIR	WELLINGTON PB 62 PGS 56-58 LOT 16	PAID	Click here for outstanding taxes
03-46-24-06-00000.0160	2001	TOOPS GARY EUGENE + 16560 WELLINGTON LAKES CIR FORT MYERS FL 33908 USA	WELLINGTON PB 62 PGS 56-58 LOT 16	PAID	Click here for outstanding taxes

Searching the Real Estate Tax Roll for Account "0346240600000170" has returned 3 records.

### Page 1 of 1

For a DETAIL explanation of a specific property displayed, Click on the underlined Account numbers in the column on the left of the table.

### FOR A DEFINITION OF THE ABBREVIATION IN THE TAX STATUS COLUMN, CLICK ON LEGEND.

Account	Tax Year	Owner Name and Address	Legal Description	Tax Status Legend	Prior Year(s) Taxes Due
03-46-24-06-00000.0170			WELLINGTON PB 62 PGS 56-58 LOT 17	PAID	Click here for outstanding taxes
03-46-24-06-00000.0170	2000	IFURT MYERS HE 3390X	WELLINGTON PB 62 PGS 56-58 LOT 17	PAID	Click here for outstanding taxes
03-46-24-06-00000.0170	2001		WELLINGTON PB 62 PGS 56-58 LOT 17	PAID	Click here for outstanding taxes

### Searching the Real Estate Tax Roll for Account "0346240600000180" has returned 3 records.

### Page 1 of 1

For a DETAIL explanation of a specific property displayed, Click on the underlined Account numbers in the column on the left of the table.

### FOR A DEFINITION OF THE ABBREVIATION IN THE TAX STATUS COLUMN, CLICK ON LEGEND.

Account	Tax Year		Legal Description	Tax Status Legend	Prior Year(s) Taxes Due
03-46-24-06-00000.0180	1999	USA	PB 62 PGS 56-58 Lot 18	PAID	Click here for outstanding taxes
03-46-24-06-00000.0180	2000	CARPENTER ERNEST + ROBERTA 14 BIRCH TREE LANE SPARTA NJ 07871 USA	PB 62 PGS 56-58 Lot 18	PAID	Click here for outstanding taxes
03-46-24-06-00000.0180	2001	CARPENTER ERNEST + ROBERTA 14 BIRCH TREE LANE SPARTA NJ 07871 USA	WELLINGTON PB 62 PGS 56-58 LOT 18	PAID	Click here for outstanding taxes

### **PRINTING INSTRUCTIONS:**

http://www.leetc.com/Taxes/TaxRollSearchResults.asp

## Searching the Real Estate Tax Roll for Account "03462406000000190" has returned 3 records.

Page 1 of 1

For a DETAIL explanation of a specific property displayed, Click on the underlined Account numbers in the column on the left of the table. Ż

# FOR A DEFINITION OF THE ABBREVIATION IN THE TAX STATUS COLUMN, CLICK ON LEGEND.

E1-

2

Account	Tax Year	x Year Owner Name and Address	Legal Description	ف	Iax StatusPrior Year(s)LegendTaxes Due
03-46-24-06-00000.0190	1999	NOVA CAPITAL L P 9311 COLLEGE PKWY STE 1 FT MYERS FL 33919 USA	WELLINGTON PB 62 PGS 56-58 LOT 19	PAID	Click here for outstanding taxes
03-46-24-06-00000.0190	÷ 2000	COLONIAL HOMES INC 12631 WESTLINKS DR #1 FT MYERS FL 33913	WELLINGTON PB 62 PGS 56-58 LOT 19	PAID	Click here for outstanding taxes
03-46-24-06-00000.0190	2001	COLONIAL HOMES INC 12631 WESTLINKS DR #1 FT MYERS FL 33913 USA	WELLINGTON PB 62 PGS 56-58 LOT 19	PAID	Click here for outstanding taxes
		but a destruction of the second se			

)

1191473

Chuck + Angie Withowski 16572 Wellington lakes Citcle PRINTING INSTRUCTIONS: Just in Chuck + Angit Nove 16572 welling

http://www.leetc.com/Taxes/TaxRollSearchResults.asp -

**د** ر ک

N

XHIBI

### TAXES TAX ROLL SEARCH RESULTS

### Searching the Real Estate Tax Roll for Account "03462406000000200" has returned 3 records.

### Page 1 of 1

For a DETAIL explanation of a specific property displayed, Click on the underlined Account numbers in the column on the left of the table.

### FOR A DEFINITION OF THE ABBREVIATION IN THE TAX STATUS COLUMN, CLICK ON LEGEND.

Account	Tax Year	Owner Name and Address	Legal Description	Tax Status <u>Legend</u>	Prior Year(s) Taxes Duc
03-46-24-06-00000.0200	1999		WELLINGTON PB 62 PGS 56-58 LOT 20	PAID	Click here for outstanding taxes
03-46-24-06-00000.0200	2000	TYSON FREDERICK J + SHIRLEY J 16576 WELLINGTON LAKES CIR FORT MYERS FL 33908 USA	WELLINGTON PB 62 PGS 56-58 LOT 20	PAID	Click here for outstanding taxes
03-46-24-06-00000.0200	9 2401 1	TYSON FREDERICK J + SHIRLEY J 16576 WELLINGTON LAKES CIR FORT MYERS FL 33908 USA	WELLINGTON PB 62 PGS 56-58 LOT 20	PAID	Click here for outstanding taxes

### **PRINTING INSTRUCTIONS:**

http://www.leetc.com/Taxes/TaxRollSearchResults.asp

1/21/02

Lee County Tax Roll Search Results

Page 1 of 2

### TAX ROLL SEARCH RESULTS

## Searching the Real Estate Tax Roll for Account "03462406000000210" has returned 3 records.

### Page 1 of 1

For a DETAIL explanation of a specific property displayed, Click on the underlined Account numbers in the column on the left of the table. )

# FOR A DEFINITION OF THE ABBREVIATION IN THE TAX STATUS COLUMN, CLICK ON LEGEND.

51-2

Account	Tax Year	Owner Name and Address	Legal DescriptionTax StatusPrior Year(s)Legal DescriptionLegendTaxes Due	Tax Status Legend	Prior Year(s) Taxes Due
03-46-24-06-00000.0210	1999	BLACKINGTON CLAUDE + SANDRA 16580 WELLINGTON LAKES CIR FORT MYERS FL 33908 USA	WELLINGTON PB 62 PGS 56-58 LOT 21	PAID	Click here for outstanding taxes
03-46-24-06-00000.0210	2000	BLACKINGTON CLAUDE + SANDRA 16580 WELLINGTON LAKES CIR FORT MYERS FL 33908 USA	WELLINGTON PB 62 PGS 56-58 LOT 21	PAJD	Click here for outstanding taxes
03-46-24-06-00000.0210	2001	BLACKINGTON CLAUDE + SANDRA 16580 WELLINGTON LAKES CIR FORT MYERS FL 33908 USA	WELLINGTON PB 62 PGS 56-58 LOT 21	PAID	Click here for outstanding taxes

Y

L TØI AX3

### **PRINTING INSTRUCTIONS:**

http://www.leetc.com/Taxes/TaxRollSearchResults.asp

Searching the Real Estate Tax Roll for Account "0346240600000220" has returned 3 records.

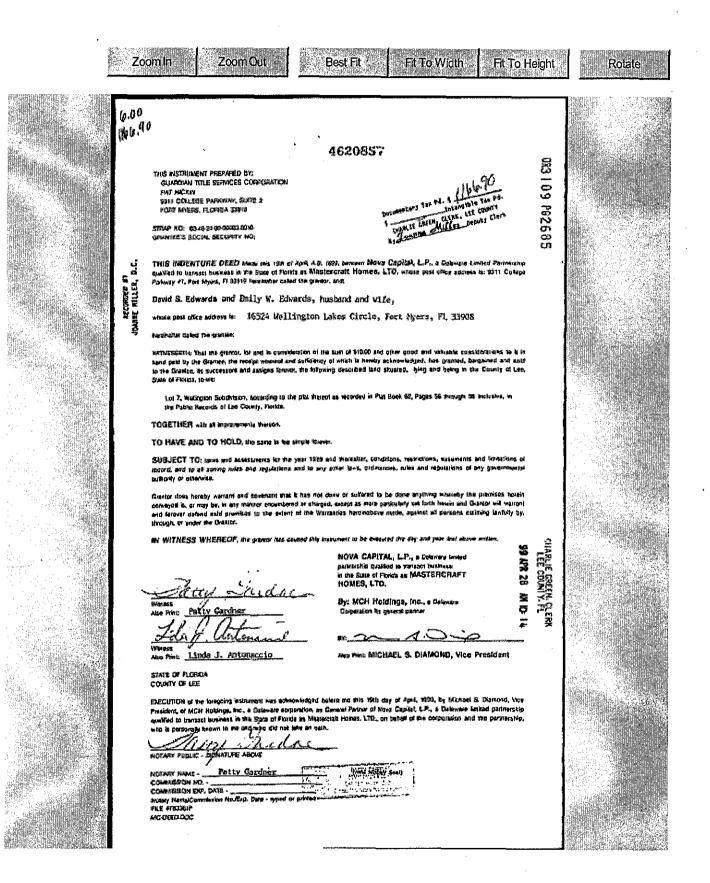
### Page 1 of 1

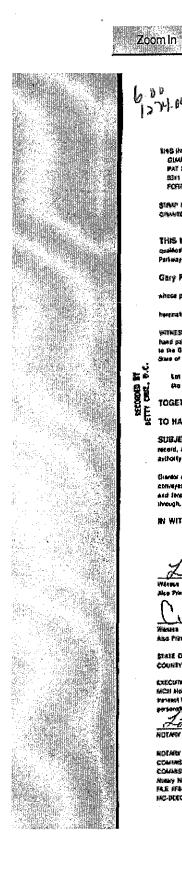
For a DETAIL explanation of a specific property displayed, Click on the underlined Account numbers in the column on the left of the table.

### FOR A DEFINITION OF THE ABBREVIATION IN THE TAX STATUS COLUMN, CLICK ON LEGEND.

Account	Tax Year	Owner Name and Address	Legal Description	Tax Status Legend	Prior Year(s) Taxes Due
03-46-24-06-00000.0220	1000	ESPOSITO ANTONIO J + 16584 WELLINGTON LAKES CIR FORT MYERS FL 33908 USA	WELLINGTON PB 62 PGS 56-58 LOT 22	PAID	Click here for outstanding taxes
03-46-24-06-00000.0220	2000	15584 WELLINGTON LAKES CIR	WELLINGTON PB 62 PGS 56-58 LOT 22	PAID	Click here for outstanding taxes
03-46-24-06-00000.0220	2001	ESPOSITO ANTONIO J + 16584 WELLINGTON LAKES CIR FORT MYERS FL 33908 USA	WELLINGTON PB 62 PGS 56-58 LOT 22	PAID	Click here for outstanding taxes

XHIBI





Smin     Zoom Out     Best Fit     Fit To Width     Fit To Height     Rotal       Or J. B.J.     A673447     No. 1000000000000000000000000000000000000			Page 2
AG7344'7       AG7344'7         Nest indiminant the statements of CORPORTION part of the state	om In Zoom Out	Best Fit. Fit To Width Fit To Heig	ght
<ul> <li>Disconstart 7 No. 74.1.1.1.1.1.1.1.1.1.1.1.1.1.1.1.1.1.1.1</li></ul>	) <sup>U</sup> '}- 6 <sup>U</sup>	•	83
Builded for otherwise         Classic days housy means and concerned that is has not dark to a sufficial to the dark anything when by the positive human and change anything the water is the water and the provided and dark anything when by the positive human and the provided and dark anything human and darks with how and the provided and dark anything human and darks anything human and darks any human anything human and darks with how and the provided and anything human anything human and darks anything human anything human anything human and darks anything human anything h	SUMPLIES THE SERVICES CORPORATION PAT NECON BUT COUNTERE PARKWAY, SUME & FORF MICHS, FLORIDA 33318 STRUP RO: 04-45-24-00-00000000 GRAMMERGE SOCKL SECURITY NO. THISS INDENTURE DEED Made the Driel qualities is parened busines in the State of Park qualities is parened busines in the State of Park parinage FL, Feit Myers, FL 22010 howers the Con- minose press offices and LAWFO L. Dollards whose press offices and the State of Park Parinage FL, Feit Myers, FL 22010 howers the Con- whose press offices and the State of Park hand paid by the Gusters, for MAT in coaside hand paid by the Gusters, for MAT in coaside to Parket, force of the Courter, Florida. TO HAVE AND TO MOLD, we save in Sec SUBJECT TO; takes and and consent MAT extinated does have by warrant and consent MAT extinated to all gravities and regulation to and foreaser, defand said provides and regulation to and foreaser defand said provides in the united through, or under the Gravitie. NY WITNESS WHEREOF, the provider has coa- MAT CO INCOMERCIAL Company warrant and consent MAT MATERS TABLE OF INCOMERCIAL Company warrant and consent MAT MATERS WHEREOF, the provider has coa MATT CO INCOMERCIAL Company warrant and consent MAT MATERS THE FERDING of the state of Parties in the united through, or under the Gravities MATT CO INCOMERCIAL COMERCIAL COMERCIAL MATERS MATT CO INCOMERCIAL COMERCIAL COMERCIAL MATERS AND CO INCOMERCIAL COMERCIAL COMERCIAL MATERS AND CO INCOMERCIAL COMERCIAL COMERCIAL MATERS MATT CO INCOMERCIAL COMERCIAL COMERCIAL MATERS MATT CO INCOMERCIAL COMERCIAL COMERCIAL MATERS AND CO INCOMERCIAL COMERCIAL MATERS AND COMERCIAL COMERCIAL COMERCIAL	bolomertery fan Jel 2017 1000     bolomertery fan Jel 2017     bolomertery fan Jel 2010     bolomertery fan Jel 2017     bolom	

Zoc	om In Zoom Out	Best Fit Fit To Width Fit To	Height	Rotate
Pot	5			
- Pat	۶° ر	4034593		
<b>[</b> 4'	THE MEDINENT PREPARED IN	2003000		
	Buardon The Services Corporation Pat Hickn Sett College Parsway, Sume 2	979.30	an	
	PCAT INTERS, FLORIDA 32113	Decomptions for ed. 5 -1 17-30 Interglate Tex Pd. Childle Heats Cleak, Life County	l CSU	
	STRUP NO: 03-15-24-02-000030010 GRANTER'S SOCIAL SECURITY NO:	3/ Belly Cur Sepety Clark	38	
	THIS MUCHTURE DEED Mass the 300 of galled in tarant builtes in the flux of Fell Padany 41, Fad Mysis, It 22111 have able	: Apra, A.O. 1969, Echronom Novos Cappilasi, L.P., a Datamara Lincina Partners 24 au Maniterectadi Morchan, LTD, whose post often address in: 5311 Gow d Da genera, anti:	6 6	
	Robert L. Trossel, a Married Man, jo	ined by his spouse, TASHA NIDUAN-TRESSEL,		
	whose post office address is: 16532 Well	ington Lokos Circle, Fort Hyers, FL 33908		
	inatestate creation and the statistics			
	tand poid by the Risrian, we seeight whereast line	which of the sum of \$20,00 and other good and which's constroations to a d sufficiency of which is newby scheckfedged, hen gravited, baygained and s c, are following described and situated, firing and keing in the County of L	idi -	
	Let 9. Weiligton Subdivision, according to the she Public Records of Lee County, Pierida.	n plurthemed as recorded in Plur Block 52. Pages 56 through 58 inclusive, in		
20 <b>2</b> 4	TOGETHER was at improvements preven.			
RECORDED 1 REFTT CRUZ,	TO HAVE AND TO HOLD, the same in No.			
	necord, and to all aming miles and regulations - automic or attention.	yszer 1939 and Aensalter, constitions, analytickons, edustriens and hestalians and to any other laws, andmandes, rules and regulations of any governmen	691	
	converged as, or may be, in any manual associations	e may not done to suffering to be done anything wheeld the prantiles from of an sharper, except as where performing the book banks and Grander will work of the Warrends Reconstrate media, apaints all perforts claiming leading a G	nt 17 *	
	IN WITNESS WHEREOF, #+ gramme has the	used is instrument to be executed the day and year list show without a		
	Matty Chudre	used its instantial to be executed the day and year but show written. NOVA CAPITAL, L.P., a Determine Evand permutation qualified to transmit business in the Supe of Florida as MASTERICRAFT HOMES, LTD. By: MCH Holdings, Inc., a Osteware	GIARLIE (ITREN, DLEAK	
1.5 m	Within Potty Gardner	By: MCH Holdings, Inc., a Ostraso Copyratios is garani pansar		
	Ida d. automina	man Ailio		
	Abs Frit: Linda J. Antonsccio	Ano Prat MICHAEL S. DIAMOND, Vice President		
	STATE OF FLORIDA COLUMTY OF LEE			
	President, of MCH Heldings, Inc., a Celemine corp.	principal below me this 2014 day of April, 1909, by Michael E. Dismond, Vi preview, as Bernew Parlier of Hone Capital, L.P., a Delaware instad parameter a las interactive Hones, LTD, an bahail of the composition and the parameter afe an oala	(v)	
Î.	NOTARY PLALE - SCHATTARE ABONE	And Mill Martine Martine Contraction		
40 -	Notary Name - Pally Gardiner Commission NO	Affen sarring fait and the same fait and the same		
	hinary Hamiltonnission No.230. Date - typed or Find officiants	privates	:	
	MC-DEED.DOG			

. 1

[Next Lower Parcel Number | Next Higher Parcel Number | Display Building Permits on this Parcel | Display Tax Bills on this Parcel ]

HOWARD HERBERT JR. + LILLIAN M 16536 WELLINGTON LAKES CIR FORT MYERS FL 33908 Taxing District 110 - COUNTY/IONA MCGREGOR FIN Property Values Just 137,430 Assessed 137,430 Assessed SOH 132,640 Taxable 107,640 Building 109,430	Site Ad RE Homeste	ddress 16 Fc	ort Myers,	56-58 LLINGTO , FL 3390	08	P PHO AKES CIF	hoto to da Code	Date: 1/2	25/200	2	
110 - COUNTY/IONA MCGREGOR FIJProperty ValuesJust137,430Assessed137,430Assessed SOH132,640Taxable107,640Building109,430	RE Homeste	ddress Fc	ort Myers,	, FL 3390	08	DOR (	Code	© Lee County Property Appraiser Photo Date: 1/25/2002 PHOTO DATED AFTER 2001 ROLL AKES CIR DOR Code			
110 - COUNTY/IONA MCGREGOR FIJProperty ValuesJust137,430Assessed137,430Assessed SOH132,640Taxable107,640Building109,430	Homeste			NGLE F	AMII						
Property Values           Just         137,430           Assessed         137,430           Assessed SOH         132,640           Taxable         107,640           Building         109,430	Homeste			NGLE FA	AMIL	LY RESID					
Just       137,430         Assessed       137,430         Assessed SOH       132,640         Taxable       107,640         Building       109,430			mptions				ENTI	IAL			
Assessed         137,430           Assessed SOH         132,640           Taxable         107,640           Building         109,430		ad	<b>.</b>				D	imensio	ns		
Assessed SOH         132,640           Taxable         107,640           Building         109,430		<i>,</i> <u>,</u>		25,	,000	Measurem	ent U	nits		LT	
Taxable         107,640           Building         109,430	Agricult	ural			0	Number of	Unit	ts		1.00	
Building 109,430	Widow				0	Frontage				0	
	Widower	r			0 Depth					0	
T and 20 000	Disabilit	ty			0	Bedrooms			3		
Land 28,000	Wholly				0	Bathrooms			2		
Building Extra Features 350	Energy				0 Total Sq. Ft.					3,148	
Land Extra Features 0	SOH Dif	fference		4,	,790	Year Built		· · · · ·		1999	
		Sales Tr	ransactio	ns							
Sale Price Date		OR B	ook/Page	<u> </u>	[ <b>rans</b> ]	nsaction Type		Vacant/Improv		oroved	
151,100 4/21/1999	9	311	2/2721			09			I		
1,000,000 11/17/199	)7	<u>288</u>	39/3418			01			V		
726,200 6/1/1990		215	56/3535			01			V		
100 12/1/1988	8	<u>203</u>	<u>33/4678</u>			01			<u> </u>		
	Solid	Waste (G	Garbage)	Roll Dat	a						
Solid Waste District		Roll T	ype		(	Category	Uni	t/Area	Tax .	Amount	
001 - Service Area 1 - Fort Myers Beach				Category				1		189.33	

Lee County Property Appraiser - Online Parcel Inquiry

### Property Data for Parcel 03-46-24-06-00000.0110

[ Next Lower Parcel Number | Next Higher Parcel Number | Display Building Permits on this Parcel | Display Tax Bills on this Parcel ]

Owner	of Record			Legal D	escri	ption	]]	mag	e of Stru	icture		
SERRONE VINCENT J + 16540 WELLINGTON LA FORT MYERS FL 33908			PB	ELLING 62 PGS 0T 11			©Lee P		ty Proper Date: 2/2			
		Site A		540 WEI ort Myers,			AKES CIR					
Taxi	ng District						DORC					
110 - COUNTY/IONA MC	GREGOR F	RE		01 - SI	NGL	E FAMI	LY RESIDI	ENTI	AL			
Property Value	es		Exen	nptions					imensior	15		
Just	120,410	Homeste	ad				Measurem				LT	
Assessed	120,410	Agricult	ural			0	Number of	Unit	S		1.00	
Assessed SOH	120,410	Widow					Frontage				0	
Taxable	95,410	Widowe	r			0 Depth					0	
Building	91,680	Disabilit	y				Bedrooms				3	
Land	28,730	Wholly				0					2	
Building Extra Features	0	Energy					Total Sq. F				2,644	
Land Extra Features	730	SOH Di	fference			0	Year Built		1999			
			Sales Tr	ansactio	ns							
Sale Price	Date		OR B	ook/Page		Transactio		action Type		Vacant/Imp		
170,000	10/2/200	)1	<u>349</u>	<u>5/1087</u>			06			I		
162,000	8/22/200	)0	<u>329</u>	<u>4/3401</u>			06			I		
138,100	3/4/199	9	308	<u>6/1723</u>			09			I		
1,000,000	11/17/19	97	288	<u>9/3418</u>			01			V		
726,200	6/1/199	0	215	6/3535			01			V		
100	12/1/198	38	<u>203</u>	3/4678			01			V		
		Solid	l Waste (G	arbage)	Roll	Data						
Solid Waste District			Roll T	уре			Category	Uni	it/Area	Tax	Amount	
					. –		ļ	1	1	ł		

[Next Dower Parcel Number | Next Higher Parcel Number | Display Building Permits on this Parcel | Display Tax Bills on this Parcel ]

OWNERSHIP, LEGAL, SALES AND DISTRICT DATA ARE FROM THE CURRENT DATABASE. LAND, BUILDING, VALUE AND EXEMPTION DATA ARE FROM THE 2001 ROLL.

Owne	er of Record			Legal I	)escr	iption		Imag	ge of Str	ucture		
MUSIC MICHAEL E + 1 16544 WELLINGTON I FORT MYERS FL 3390	AKES CIR		P	WELLINGTON PB 62 PGS 56-58 LOT 12								
		Site A		5544 WE ort Myers			LAKES CI	R				
Ta	xing District					······	DOR	Code				
110 - COUNTY/IONA N		IRE		01 - SI	NGL	E FAM	ILY RESID	ENT	IAL			
Property Val	ues		Exe	mptions				D	imensio	ns	:	
Just		Homest	ead			25,000	Measurem	nent U	Jnits		LT	
Assessed	125,190	Agricult	ural			0	Number o	f Uni	ts		1.00	
Assessed SOH	121,000	Widow				0	Frontage				0	
Taxable	96,000	Widowe	r			0	Depth				0	
Building	97,190	Disabili	ty			0	Bedrooms				3	
Land	28,000	Wholly					Bathroom	Bathrooms			2	
Building Extra Features	0	Energy				0 Total Sq. Ft.				2,848		
Land Extra Features	0	SOH Di	fference			4,190	Year Built	t		÷	1999	
		i	Sales Ti	ransactio	ns							
Sale Price	Date		OR B	ook/Page	•	Trai	isaction Ty	ре	Vaca	nt/Imj	proved	
138,600	5/14/199	9	312	2 <u>0/942</u>			09			I		
1,000,000	11/17/199	97	<u>288</u>	<u>9/3418</u> .			01	·		v		
726,200	6/1/1990	)	215	6/3535			01			V		
100	12/1/198	8	<u>203</u>	<u>3/4678</u>			01			V		
	·····	Solid	Waste (G	arbage)	Roll	Data						
Solid Waste District			Roll T	уре			Category	Uni	t/Area	Tax	Amount	
001 - Service Area 1 - Fo	ort Myers Beach	n Area	R - Res	sidential	Categ	ory			1		189.33	
			Land Tra	cts/Land	Use							
1	·····				11				Г' <u>''''</u>			

http://www.property-appraiser.lee.fl.us/Scripts/PropertyQuery.asp?FolioID=10446744

[Next Lower Parcel Number | Next Higher Parcel Number | Display Building Permits on this Parcel | Display Tax Bills on this Parcel ]

Ownei	of Record	·····		Legal Desci	ription		Image of Structure				
SEXTON ANNA K + GODSEA KEVIN G J/T 16548 WELLINGTON L FORT MYERS FL 33908	P	VELLINGTON B 62 PGS 56- OT 13		© Lee County Property Appraiser Photo Date: 3/20/2001 PHOTO DATED AFTER 2001 ROLL							
Site Address 16548 WELLINGTON LAKES CIR Fort Myers, FL 33908											
Taxing District DOR Code											
110 - COUNTY/IONA MCGREGOR FIRE				01 - SINGLE FAMILY RESIDENTIAL							
Property Values H				mptions			D	imensio	ns		
Just	138,180	Homest	tead	· · · · · · · · · · · · · · · · · · ·		Measuren	nent U	Inits		LT	
Assessed	138,180	Agricul	tural		(	) Number o	f Uni	ts		1.00	
Assessed SOH	138,180	Widow			(	) Frontage				0	
Taxable	138,180	Widow	er		0 Depth					0	
Building		Disabili	<u> </u>		0 Bedrooms					3	
Land		Wholly				Bathroom				2	
Building Extra Features		Energy			0 Total Sq. Ft.						
Land Extra Features	0	SOH D	ifference			) Year Built	1t 2000			2000	
			Sales T	ransactions							
Sale Price	Date			ook/Page	Tra	nsaction Ty	pe	Vaca	.nt/Imp	oroved	
169,100	6/12/200			<u>67/34</u>		09			I	<del></del>	
1,000,000	11/17/19			<u>9/3418</u>		01			V		
726,200	6/1/199			6/3535	l	01					
100	12/1/198			3/4678		01			V		
Solid Waste (Garbage) Roll Data											
	Solid Waste District Rol				l Type Residential Category			t/Area	Tax.	Amount	
Solid Waste District 001 - Service Area 1 - For						Category				189.33	

[Next Lower Parcel Number | Next Higher Parcel Number | Display Building Permits on this Parcel | Display Tax Bills on this Parcel ]

### OWNERSHIP, LEGAL, SALES AND DISTRICT DATA ARE FROM THE CURRENT DATABASE. LAND, BUILDING, VALUE AND EXEMPTION DATA ARE FROM THE 2001 ROLL.

110 - COUNTY/IONA MCGRE	S CIR District		P L	WELLING PB 62 PGS OT 14 6552 WEI	56-3				nty Prope	<b>S</b> Priv App	naiser 1		
110 - COUNTY/IONA MCGRE		Site A	ddress [1]	6552 WEI			PH(	© Lee County Property Appraiser Photo Date: 3/20/2001 PHOTO DATED AFTER 2001 ROLL					
110 - COUNTY/IONA MCGRE				on wrycis,	, FL :	16553 WELLINGTON LAKES OT							
Property Values	EGOR FI	Taxing District				DOR Code							
		110 - COUNTY/IONA MCGREGOR FIRE				E FAM	LY RESI	ENT	IAL				
Just 1	Property Values E							D	imensio	ons			
	136,210	Homeste	ead			25,000	Measuren	nent T	Jnits		LT		
Assessed 1	136,210	Agricult	ural			0	Number o	f Uni	ts		1.00		
Assessed SOH 1	136,210	Widow				0	Frontage				0		
Taxable 1	111,210	Widowe	r			0	Depth				0		
Building 10	108,210	Disabilit	ty			0	Bedrooms	3			3		
Land	28,000	Wholly				0	Bathrooms				2		
	15,160					0	Total Sq.			3,928			
Land Extra Features	0	SOH Di	fference			0	Year Buil	t			2000		
			Sales Ti	ransaction	15								
Sale Price	Date	[	OR B	ook/Page		Tran	nsaction Type		Vacant/Improved		proved		
	1/5/2000	)		7/1673			09			Ĩ			
	1/17/199			<u>89/3418</u>			01			v			
	6/1/1990			6/3535			01			V	]		
100 12	12/1/1988	8	203	3/4678			01			V			
		Solid	Waste (G	arbage) I	Roll I	Data							
Solid Waste District			Roll T	Туре			Category	Uni	t/Area	rea Tax Amount			
001 - Service Area 1 - Fort Myers	rs Beach	Area	R - Res	sidential C	ory			1	1 189.33				

http://www.property-appraiser.lee.fl.us/Scripts/PropertyQuery.asp?FolioID=10446746 4/29/2002

[ Next Lower Parcel Number | Next Higher Parcel Number | Display Building Permits on this Parcel | Display Tax Bills on this Parcel ]

Owner	r of Record			Legal I	iption		Image of Structure				
OBRIEN KELLY JO 16556 WELLINGTON LAKES CIR FORT MYERS FL 33908				/ELLING B 62 PGS OT 15		lee County Property Appraiser → Photo Date: 2/21/2000					
		Site A	ddress   10 Fe	16556 WELLINGTON LAKES CIR Fort Myers, FL 33908							
Ta	xing District	, , , , , , , , , , , , , , , , , , ,					DOR	Code			
110 - COUNTY/IONA MCGREGOR FIRE 01 - SINGLE FAMILY RESIDENTIAL											
Property Val	Exe	xemptions Dimensions									
Just	139,000	139,000 Homestead				25,000	Measurem	ent U	nits		LT
Assessed	139,000	Agricult	ural			0 Number of			s		1.00
Assessed SOH	139,000	Widow				0	Frontage				0
Taxable	114,000	Widower	r			0	Depth				0
Building	111,000	Disabilit	у			0	Bedrooms				3
Land	28,000	Wholly				0	Bathroom	S			2
Building Extra Features	0	Energy				0	Total Sq. 1	Total Sq. Ft.			3,144
Land Extra Features	0	SOH Dif	fference			0	Ycar Built	t			1999
			Sales T	ransactio	ns						:
Sale Price	Date		OR B	ook/Pag	e	Trar	saction Ty	pe	Vaca	nt/Imj	proved
153,600	5/14/199	9	311	9/3625			09			I	
1,000,000	11/17/199	97	<u>288</u>	<u> 39/3418</u>			01			v	
726,200	6/1/1990	5 C	215	56/3535			01			v	
100	12/1/198	8	<u>203</u>	<u>33/4678</u>			01			V	
		Solid	Waste (C	Farbage)	Roll	Data					
Solid Waste District			Roll T	ype			Category	Uni	t/Area	Tax	Amount
001 - Service Area 1 - Fo	rt Myers Beach	1 Area	R - Re	sidential	Categ	gory			1		189.33
			Land Tra	icts/Land	l Use						
					1			11			

### Lee County Property Appraiser - Online Parcel Inquiry

### Property Data for Parcel 03-46-24-06-00000.0160

[ Next Lower Parcel Number | Next Higher Parcel Number | Display Building Permits on this Parcel | Display Tax Bills on this Parcel ]

OWNERSHIP, LEGAL, SALES AND DISTRICT DATA ARE FROM THE CURRENT DATABASE. LAND, BUILDING, VALUE AND EXEMPTION DATA ARE FROM THE 2001 ROLL.

Owne	er of Record			Legal I		Image of Structure						
TOOPS GARY EUGENE + TOOPS REGINA SAMONE H/W 16560 WELLINGTON LAKES CIR FORT MYERS FL 33908				ELLING 3 62 PGS OT 16	Photo Date: 2/14/2000							
		Site A	ddress 16 Fo	16560 WELLINGTON LAKES CIR Fort Myers, FL 33908								
T	axing District						DOR	Code				
110 - COUNTY/IONA M	ACGREGOR F	IRE		01 - SINGLE FAMILY RESIDENTIAL								
Property Val	lues		Exen	cemptions Dimensions								
Just	138,320	Homeste	ead		2.5	5,000	Measuren	nent (	Inits		LT	
Assessed	138,320	Agricult	ural			0 Number of Uni			ts		1.00	
Assessed SOH	138,320	Widow				0	Frontage				0	
Taxable	113,320	Widowe	r			0	Depth		_		0	
Building	110,320	Disabili	ty			0 Bedrooms					3	
Land	28,000	Wholly				0 Bathrooms				2		
Building Extra Features	0	Energy				0 Total Sq. Ft.				3,200		
Land Extra Features	0	SOH Di	fference			0	0 Year Built			1999		
			Sales Tr	ansaction	ns							
Sale Price	Date		OR Bo	ok/Page		Trans	saction Ty	Type Vacant/Improved			proved	
150,500	5/28/199	9	<u>3124</u>	1/2748			09			Ι	· · · -	
1,000,000	11/17/199	97	2889	<u>)/3418</u>			01			v		
726,200	6/1/1990	)	<u>2156</u>	5/3535			01			v		
100	12/1/198	8	2033	8/4 <u>678</u>			01			V		
		Solid	Waste (Ga	arbage) l	Roll Da	ita						
Solid Waste District			Roll Ty	ре			Category	Uni	t/Area	t/Area Tax Amount		
001 - Service Area 1 - Fo	ort Myers Beach	Area	R - Res	idential C	ategory	y			1		189.33	
			Land Trac	ts/Land	Use							
r <u> </u>								1				

http://www.property-appraiser.lee.fl.us/Scripts/PropertyQuery.asp?FolioID=10446748 4/29/2002

[Next Lower Parcel Number | Next Higher Parcel Number | Display Building Permits on this Parcel | Display Tax Bills on this Parcel ]

Owner	of Record			Legal I	iption		Image of Structure					
MCCOMB WENDELL J + M MARILOU 16564 WELLINGTON LAKES CIR FORT MYERS FL 33908				WELLING PB 62 PGS LOT 17		Better County Property Appraiser Photo Date: 2/21/2000						
		Site Ad		16564 WELLINGTON LAKES CIP							· · · · · · · · · · · · · · · · · · ·	
Tax	ing District						DOR	Code				
110 - COUNTY/IONA M	CGREGOR F	IRE		01 - SI	NGL	E FAM	ILY RESID	ENT	IAL			
Property Valu	Exe	xemptions Dimensions										
Just	122,550	Homestea	ıd			25,000 Measurement U			Inits		LT	
Assessed	122,550	Agricultu	ral		0 Number of U			f Uni	ts		1.00	
Assessed SOH	118,500	Widow				C	Frontage				0	
Taxable	93,500	Widower				C	Depth				0	
Building	94,550	Disability	•			0 Bedrooms					3	
Land	28,000	Wholly				0 Bathrooms				2		
Building Extra Features	0	Energy				C	0 Total Sq. Ft.					
Land Extra Features	0	SOH Diff	erence			4,050 Year Built						
			Sales T	ransactio	ns							
Sale Price	Date		ORE	Book/Page	,	Trai	saction Ty	pe	Vaca	nt/Imj	proved	
149,000	7/22/199	9	<u>31</u>	49/447			09			I		
1,000,000	11/17/199	97	28	<u>89/3418</u>			01			V		
726,200	6/1/1990	)	21:	56/3535			01			V		
100	12/1/198	8	20	<u>33/4678</u>			01			V		
		Solid V	Waste (O	Garbage)	Roll	Data						
Solid Waste District			Roll T	Гуре			Category	Uni	t/Area	Tax	Amount	
001 - Service Area 1 - For	t Myers Beach	Area	R - Re	esidential (	Categ	gory	· · · · · · · · · · · · · · · · · · ·		1		189.33	
		L	and Tra	acts/Land	Use							
r <u> </u>	······			<u></u>	11			· · · · · ·				

[Next Lower Parcel Number | Next Higher Parcel Number | Display Building Permits on this Parcel | Display Tax Bills on this Parcel ]

Owne	er of Record			Le	gal Descr	iption		Image of Structure			
CARPENTER ERNEST + ROBERTA 14 BIRCH TREE LANE SPARTA NJ 07871				WELLINGTON PB 62 PGS 56-58 LOT 18					l		
		Site A			WELLIN Iyers, FL		LAKES C	IR			
Ta	xing District						DOR	Code			]
110 - COUNTY/IONA N	ACGREGOR F	IRE		01	I - SINGL	E FAN	IILY RESI	DENT	IAL		
Property Val	Property Values					Dimensions					
Just	112,660	Homest	ead				0 Measurer	nent l	Jnits		LT
Assessed	112,660	Agricul	tural				0 Number	of Uni	ts		1.00
Assessed SOH	112,660	Widow					0 Frontage				0
Taxable	112,660	Widowe	er				Depth				0
Building	84,660	Disabili	ty			0 Bedrooms					3
Land	28,000	Wholly				0 Bathrooms					2
Building Extra Features	0	Energy	<u></u>			0 Total Sq. Ft.				2,478	
Land Extra Features	0	SOH D	ifference			0 Year Built			1999		1999
			Sales [	Transa	actions						]
Sale Price	Date		OR	Book/I	Page	Tra	nsaction Ty	pe	Vaca	nt/Imp	roved
149,000	9/30/199	9	31	174/17	12		09			I	
1,000,000	11/17/19	97	28	889/34	18		01			v	
726,200	6/1/1990	)	21	156/353	35		01			v	
100	12/1/198	8	20	033/46	78		01			V	
		Solid	l Waste (	Garba	age) Roll 1	Data					
Solid Waste District			Roll	Туре			Category	Uni	t/Area	Tax	Amount
001 - Service Area 1 - Fo	rt Myers Beach	ı Area	R - R	esiden	tial Categ	ory			1		189.33
			Land Tr	racts/L	and Use						
<u></u>		·····						i			

[ Next Lower Parcel Number | Next Higher Parcel Number | Display Building Permits on this Parcel | Display Tax Bills on this Parcel ]

Owner	of Record			Legal Description				Image of Structure			
WITKOESKI CHARLES L 16572 WELLINGTON LAI FORT MYERS FL 33908		AM		PB 62	WELLINGTON (Not Presently Availab PB 62 PGS 56-58 LOT 19					ilable)	
		Sit	te Address	s 16572 WELLINGTON LAKES CIR Fort Myers, FL 33908							
Taxir	g District			DOR Code							
110 - COUNTY/IONA MC	GREGOR F	IRE		00 - VACANT RESIDENTIAL							
Property Values			Exen	nptions				I	Dimensio	ns	
Just	28,000	Homeste	ad			0	Measuren	nent	Units		LT
Assessed	28,000	Agricult	ural			0	Number o	f Un	uits		1.00
Assessed SOH	28,000	Widow				0	Frontage				0
Taxable	<u> </u>	Widower				0	Depth				0
Building		Disabilit	у			┛╠═╍┛	Bedrooms				
Land	28,000	Wholly				0	Bathroom	S			
Building Extra Features	0					┉┤╞╼══┤	Total Sq.				
Land Extra Features 0 SOH Difference						0	Year Buil	t			
Sales Transactions											
Sale Price	Date		OR Bo	ok/Page		Transaction Type			Vaca	nt/Imp	roved
218,500	1/23/200		<u>3575</u>	5/1705		09			I		
1,428,000	12/25/20			2/2881		02					
1,000,000	11/17/199			<u>/3418</u>		01					
726,200	6/1/199	╒╤┄╌╌╌╴┥┝╴		5/3535		01			V		
100	12/1/198	8	2033	/4678			01			V	
		Solid `	Waste (Ga		Roll D						
Solid Waste District	· · · · · · · · · · · · · · · · · · ·		Roll Ty	<u></u>			Category	Un	it/Area	Tax A	
001 - Service Area 1 - Fort N	Iyers Beach	n Area	R - Resi	dential C	atego	ory		<u> </u>	1		189.33
			land Trac								
	Description	l =			Use (					Units	
Single Family Residential	······································					1	.00			1	.00 Lot
Storm Surge Catego	rv			F	lood	Insurat	ice (FIRM	)			
	- 3	Rate (			muni	┉┉┉┉┉	Panel		ersion	I	Date
Tropical Storm		A12:E	EL10	125124 0325 C 11					0492		

#### Property Data for Parcel 03-46-24-06-00000.0200

[Next Lower Parcel Number | Next Higher Parcel Number | Display Building Permits on this Parcel | Display Tax Bills on this Parcel ]

OWNERSHIP, LEGAL, SALES AND DISTRICT DATA ARE FROM THE CURRENT DATABASE. LAND, BUILDING, VALUE AND EXEMPTION DATA ARE FROM THE 2001 ROLL.

Owne		Legal I	iption		Image of Structure									
TYSON FREDERICK J + SHIRLEY J 16576 WELLINGTON LAKES CIR FORT MYERS FL 33908				VELLING B 62 PGS OT 20			County Property Appraiser Photo Date: 2/14/2000							
	Site Address					16576 WELLINGTON LAKES CIR								
Ta	xing District						DOR	Code						
110 - COUNTY/IONA M		IRE		01 - SINGLE FAMILY RESIDENTIAL										
Property Val	Exe	mptions				Dimensions								
Just		138,110 Homestead				25,000	Measurement Units				LT			
Assessed	138,110	Agricult	ıral			0 Number of			S	1.00				
Assessed SOH	133,250	133,250 Widow			0			Frontage						
Taxable	108,250	108,250 Widower			0						0			
Building	110,110	110,110 Disability			0]				-		3			
Land	28,000	Wholly				0	Bathroom	s			2			
Building Extra Features	0	Energy	<u></u>			0	Total Sq. 1	Total Sq. Ft. 3,			3,153			
Land Extra Features	0	SOH Dif	ference			4,860	Year Built	:			1999			
			Sales T	ransactio	ns									
Sale Price	Date		OR B	Book/Page Transaction Type Vacant/Imp				proved						
166,700	9/8/1999		<u>316</u>	5/4139			09		I					
1,000,000	11/17/199	97	288	<u>89/3418</u>		01			v					
726,200	6/1/1990			6/3535			01		v					
100	12/1/198	8	<u>203</u>	3/4678			01		. <u>v</u>		]			
		Solid	Waste (G	arbage)	Roll	Data								
Solid Waste District	уре		Category Unit/Area Ta			Tax	Amount							
001 - Service Area 1 - Fo	rt Myers Beach	ı Area	R - Re	sidential (	Categ	ory			1	L	189.33			
		Ι	Land Tra	cts/Land	Use		· · · · · · · · · · · · · · · · · · ·							

#### Property Data for Parcel 03-46-24-06-00000.0210

[ Next Lower Parcel Number | Next Higher Parcel Number | Display Building Permits on this Parcel | Display Tax Bills on this Parcel ]

OWNERSHIP, LEGAL, SALES AND DISTRICT DATA ARE FROM THE CURRENT DATABASE. LAND, BUILDING, VALUE AND EXEMPTION DATA ARE FROM THE 2001 ROLL.

Owner of Record				Legal Description					Image of Structure					
BLACKINGTON CLAUDE + SANDRA 16580 WELLINGTON LAKES CIR FORT MYERS FL 33908				WELLINGTON PB 62 PGS 56-58 LOT 21					Photo Date: 2/14/2000					
	Address	16580 WELLINGTON LAKES CIR Fort Myers, FL 33908												
Ta	axing District			DOR Code										
110 - COUNTY/IONA N	MCGREGOR F	IRE		01 - SINGLE FAMILY RESIDENTIAL										
Property Values				xemptions				Dimensions						
Just	130,020	130,020 Homestead			25,000			0 М	Measurement Units				LT	
Assessed	130,020	Agricul	tural			0			Number of Units				1.00	
Assessed SOH	121,000	Widow			0			Frontage				0		
Taxable	96,000	Widowe		0			0 D	cpth				0		
Building	95,020	Disabili	ty			0			edrooms	3			3	
Land	35,000	Wholly					0 Ba	athroom	IS			2		
Building Extra Features	0	Energy		0			0 Tc	Total Sq. Ft.				2,750		
Land Extra Features	0	SOH Di	fference				9,02	0 Ye	ear Buil	t			1999	
			Sales	Tra	nsactio	ns								
Sale Price	Date		OR	Boo	k/Page		Tra	nsac	tion Ty	pe	Vaca	.nt/Imj	Improved	
154,500	8/12/199	9	3	156/	5/1651			(	)9		I			
1,000,000	11/17/199	97	889/	9/3418			(	01		v				
726,200	6/1/1990	)	156/	56/3535				01		V				
100	12/1/198	8	033/	3/4678			C	01			V			
		Solid	Waste (	(Gar	bage) l	Roll	Data							
Solid Waste District R				Туре			Cat	tegory	Uni	nit/Area Tax A		Amount		
001 - Service Area 1 - Fort Myers Beach Area					lential C	Categ	ory				1	[ <u></u>	189.33	
			Land T	racts	s/Land	Use								
					T						r			

http://www.property-appraiser.lee.fl.us/Scripts/PropertyQuery.asp?FolioID=10446753 4

# Property Data for Parcel 03-46-24-06-00000.0220

[ Next Lower Parcel Number | Next Higher Parcel Number | Display Building Permits on this Parcel | Display Tax Bills on this Parcel ]

OWNERSHIP, LEGAL, SALES AND DISTRICT DATA ARE FROM THE CURRENT DATABASE. LAND, BUILDING, VALUE AND EXEMPTION DATA ARE FROM THE 2001 ROLL.

ESPOSITO ANTONO J + MKOVICH KATHLEEN M J/T 16584 WELLINGTON LAKES CIR FORT MYERS FL 33908       WELLINGTON PB 62 PGS 56-58 LOT 22       Junt State	Own		Legal		Image of Structure										
Id584 WELLINGTON LAKES CIR Fort Myers, FL 33908         Taxing District       DOR Code         110 - COUNTY/IONA MCGREGOR FIRE       01 - SINGLE FAMILY RESIDENTIAL         Property Values       Exemptions       Dimensions         Just       150,140       Homestead       25,000       Measurement Units       LT         Assessed       150,140       Agricultural       0       Number of Units       1.00         Assessed SOH       140,080       Widow       0       Frontage       0         Building       115,140       Disability       0       Bedrooms       3         Land       35,000       Wholly       0       Bathrooms       2         Building Extra Features       0       Energy       0       Total Sq. Ft.       3,668         Land Extra Features       0       SOH Difference       10,060       Year Built       1999         Sales Transactions         Sale Price       Date       OR Book/Page       Transaction Type       Vacant/Improved         170,000       9/24/1999       3172/974       09       I       1         1,000,000       11/17/1997       2889/3418       01       V       1         1,000,000       1	MIKOVICH KATHLE 16584 WELLINGTON		PB 62 PG			i	County Property Appraiser								
I10 - COUNTY/IONA MCGREGOR FIRE         01 - SINGLE FAMILY RESIDENTIAL           Property Values         Exemptions         Dimensions           Just         150,140         Homestead         25,000         Measurement Units         LT           Assessed         150,140         Agricultural         0         Number of Units         1.00           Assessed SOH         140,080         Widow         0         Frontage         0           Taxable         115,040         Building         115,140         Disability         0         Bedrooms         3           Land         35,000         Wholly         0         Bathrooms         2         3,668           Land Extra Features         0         SOH Difference         10,060         Year Built         1999           Indextra Features         0         SOH Difference         10,060         Year Built         1999           Indextra Features         0         SOH Difference         10,060         Year Built         1999           Indextra Features         0         SOH Difference         10,060         Year Built         1           100         9/24/1999         3172/974         09         1         1           100         1/1/1997	·	ddress 1 F	16584 WELLINGTON LAKES CIR												
Property ValuesExemptionsDimensionsJust150,140Homestead25,000Measurement UnitsLTAssessed150,140Agricultural0Number of Units1.00Assessed SOH140,080Widow0Frontage0Taxable115,080Widower0Depth0Building115,140Disability0Bedrooms3Land35,000Wholly0Bathrooms2Building Extra Features0Energy0Total Sq. Ft.3,668Land Extra Features0SOH Difference10,060Year Built1999Sale PriceDateOR Book/PageTransaction TypeVacant/Improved170,0009/24/19993172/97409111,000,00011/17/19972889/341801V110012/1/19882033/467801V100Solid Waste DistrictRoll TypeCategoryUnit/AreaTax Amount001 - Service Area 1 - Fort Myers Beach AreaR - Residential Category1189.33	T	Taxing District						DOR Code							
Just         150,140         Homestead         25,000         Measurement Units         LT           Assessed         150,140         Agricultural         0         Number of Units         1.00           Assessed SOH         140,080         Widow         0         Frontage         0           Taxable         115,080         Widower         0         Depth         0           Building         115,140         Disability         0         Bedrooms         3           Land         35,000         Wholly         0         Bathrooms         2           Building Extra Features         0         Energy         0         Total Sq. Ft.         3,668           Land Extra Features         0         SOH Difference         10,060         Year Built         1999           Image: Sale Price         Date         OR Book/Page         Transaction Type         Vacant/Improved           170,000         9/24/1999         3172/974         09         I         1           1,000,000         11/17/1997         2889/3418         01         V         1           100         12/1/198         2033/4678         01         V         1           100         12/1/198         203	110 - COUNTY/IONA I		01 - SINGLE FAMILY RESIDENTIAL												
Assessed       150,140       Agricultural       0       Number of Units       1.00         Assessed SOH       140,080       Widow       0       Frontage       0         Taxable       115,080       Widower       0       Depth       0         Building       115,140       Disability       0       Bedrooms       3         Land       35,000       Wholly       0       Bathrooms       2         Building Extra Features       0       Energy       0       Total Sq. Ft.       3,668         Land Extra Features       0       SOH Difference       10,060       Year Built       1999         Sales Transactions         Sale Price       Date       OR Book/Page       Transaction Type       Vacant/Improved         170,000       9/24/1999       3172/974       09       1       1         1,000,000       11/17/1997       2889/3418       01       V       1         1,000,000       11/17/1997       2889/3418       01       V       1         100       12/1/1988       2033/4678       01       V       1         100       12/1/1988       2033/4678       01       V       1       189.33     <	Property Va	Exe	emptions			Dimensions									
Assessed SOH       140,080       Widow       0       Frontage       0         Taxable       115,080       Widower       0       Depth       0         Building       115,140       Disability       0       Bedrooms       3         Land       35,000       Wholly       0       Bathrooms       2         Building Extra Features       0       Energy       0       Total Sq. Ft.       3,668         Land Extra Features       0       SOH Difference       10,060       Year Built       1999         Sale Price       Date       OR Book/Page       Transaction Type       Vacant/Improved         170,000       9/24/1999       3172/974       09       1       1         1,000,000       11/17/1997       2889/3418       01       V       V         726,200       6/1/1990       2156/3535       01       V       V         100       12/1/1988       2033/4678       01       V       V         Solid Waste (Garbage) Roll Data         Solid Waste District       Roll Type       Category       Unit/Area       Tax Amount         001 - Service Area 1 - Fort Myers Beach Area       R - Residential Category       1       189.33<	Just	150,140	150,140 Homestead			25,000			Measurement Units						
Taxable       115,080       Widower       0       Depth       0         Building       115,140       Disability       0       Bedrooms       3         Land       35,000       Wholly       0       Bathrooms       2         Building Extra Features       0       Energy       0       Total Sq. Ft.       3,668         Land Extra Features       0       SOH Difference       10,060       Year Built       1999         Sales Transactions         Sale Price       Date       OR Book/Page       Transaction Type       Vacant/Improved         170,000       9/24/1999       3172/974       09       1       1         1,000,000       11/17/1997       2889/3418       01       V       1         100       12/1/1988       2033/4678       01       V       1         Solid Waste (Garbage) Roll Data         Solid Waste District       Roll Type       Category       Unit/Area       Tax Amount         001 - Service Area 1 - Fort Myers Beach Area       R - Residential Category       1       189.33	Assessed	150,140	Agricult	ural		0 1			Number of Units						
Building         115,140         Disability         0         Bedrooms         3           Land         35,000         Wholly         0         Bathrooms         2           Building Extra Features         0         Energy         0         Total Sq. Ft.         3,668           Land Extra Features         0         SOH Difference         10,060         Year Built         1999           Sales Transactions           Sale Price         Date         OR Book/Page         Transaction Type         Vacant/Improved           170,000         9/24/1999         3172/974         09         1         1           1,000,000         11/17/1997         2889/3418         01         V         V           726,200         6/1/1990         2156/3535         01         V         V           100         12/1/1988         2033/4678         01         V         V           Solid Waste District         Roll Type         Category         Unit/Area         Tax Amount           001 - Service Area 1 - Fort Myers Beach Area         R - Residential Category         1         189.33	Assessed SOH	d SOH 140,080 Widow			0			Frontage	Frontage						
Land         35,000         Wholly         0         Bathrooms         2           Building Extra Features         0         Energy         0         Total Sq. Ft.         3,668           Land Extra Features         0         SOH Difference         10,060         Year Built         1999           Sale Price         Date         OR Book/Page         Transaction Type         Vacant/Improved           170,000         9/24/1999         3172/974         09         1           1,000,000         11/17/1997         2889/3418         01         V           726,200         6/1/1990         2156/3535         01         V           100         12/1/1988         2033/4678         01         V           Solid Waste District         Roll Type         Category         Unit/Area         Tax Amount           001 - Service Area 1 - Fort Myers Beach Area         R - Residential Category         1         189.33	Taxable 115,080 Widower						Depth				0				
Building Extra Features         O         Energy         O         Total Sq. Ft.         3,668         3,6	Building	ng 115,140 Disability			0			Bedroom	S			3			
Land Extra Features         0         SOH Difference         10,060         Year Built         1999           Sale Price         Date         OR Book/Page         Transaction Type         Vacant/Improved           170,000         9/24/1999         3172/974         09         I           1,000,000         11/17/1997         2889/3418         01         V           726,200         6/1/1990         2156/3535         01         V           100         12/1/1988         2033/4678         01         V           Solid Waste District         Roll Type         Category         Unit/Area         Tax Amount           001 - Service Area 1 - Fort Myers Beach Area         R - Residential Category         1         189.33	Land	35,000	Wholly				(	0 Bathrooms				2			
Sales Transactions         Transaction Type         Vacant/Improved           170,000         9/24/1999         3172/974         09         I           1,000,000         11/17/1997         2889/3418         01         V           726,200         6/1/1990         2156/3535         01         V           100         12/1/1988         2033/4678         01         V           Solid Waste (Garbage) Roll Data         Solid Waste Oistrict         Roll Type         Category         Unit/Area         Tax Amount           001 - Service Area 1 - Fort Myers Beach Area         R - Residential Category         1         189.33	Building Extra Features	0	Energy				(	Total Sq. Ft. 3,				3,668			
Sale Price         Date         OR Book/Page         Transaction Type         Vacant/Improved           170,000         9/24/1999         3172/974         09         I           1,000,000         11/17/1997         2889/3418         01         V           726,200         6/1/1990         2156/3535         01         V           100         12/1/1988         2033/4678         01         V           Solid Waste District         Roll Type         Category         Unit/Area         Tax Amount           001 - Service Area 1 - Fort Myers Beach Area         R - Residential Category         1         189.33	Land Extra Features	0	SOH Dif	ference			10,060	50 Year Built			1999				
170,000         9/24/1999         3172/974         09         I           1,000,000         11/17/1997         2889/3418         01         V           726,200         6/1/1990         2156/3535         01         V           100         12/1/1988         2033/4678         01         V           Solid Waste (Garbage) Roll Data         Koll Type         Category         Unit/Area         Tax Amount           001 - Service Area 1 - Fort Myers Beach Area         R - Residential Category         1         189.33				Sales T	ransactio	ns									
Image: Non-openation         Image: No	Sale Price	Date		OR B	look/Page		Trai	isaction Ty	pe	Vacant/Improved					
726,200         6/1/1990         2156/3535         01         V           100         12/1/1988         2033/4678         01         V           Solid Waste (Garbage) Roll Data           Solid Waste (Garbage) Roll Data           Solid Waste District         Roll Type         Category         Unit/Area         Tax Amount           001 - Service Area 1 - Fort Myers Beach Area         R - Residential Category         1         189.33	170,000	9/24/199	9	3172/974				09	I						
100       12/1/1988       2033/4678       01       V         Solid Waste (Garbage) Roll Data         Solid Waste District       Roll Type       Category Unit/Area Tax Amount         001 - Service Area 1 - Fort Myers Beach Area       R - Residential Category       1       189.33	1,000,000	11/17/199	07	288	<u> 39/3418</u>			01			v				
Solid Waste (Garbage) Roll Data         Solid Waste District       Roll Type       Category       Unit/Area       Tax Amount         001 - Service Area 1 - Fort Myers Beach Area       R - Residential Category       1       189.33	726,200	6/1/1990		215	56/3535			01	01		V				
Solid Waste DistrictRoll TypeCategoryUnit/AreaTax Amount001 - Service Area 1 - Fort Myers Beach AreaR - Residential Category1189.33	100	12/1/198	8	<u>203</u>	33/4678			01	01		v				
OUT - Service Area 1 - Fort Myers Beach Area     R - Residential Category     1     189.33			Solid V	Waste (G	Garbage) l	Roll D	ata								
	Solid Waste District				Roll Type			Category	Uni	nit/Area Tax A		Amount			
Land Tracts/Land Use	001 - Service Area 1 - Fo	rt Myers Beach	Area	R - Re	sidential C	Catego	ry			1		189.33			
	······································		L	and Tra	cts/Land	Use									



Florida Power & Light Company 15834 Winkler Road Fort Myers, FL 33908

October 31, 2001

Claude Blackington Wellington Community Homeowners Association 16580 Wellington Lakes Cir Ft Myers, FL 33908

RE: Vacation of platted drainage easement on Lots 7 through 22

Dear Mr. Blackington:

Florida Power & Light Company has no objection to the vacation of the 30' platted drainage easement in the North section of Lots 7 through 22 less the East 15' of the Wellington subdivision as recorded in Plat Book 62, Page 56 & 57 of the Public Records of Lee County, Florida.

According to the Plat of Wellington, there is also a 15' buffer and drainage easement along the East side of the subdivision, including the East 15' of lot 7. Florida Power & Light Company has overhead facilities installed in this easement and does not want this portion of Lot 7 to be vacated.

If you have any questions please contact me at 415-1318.

Sincerely,

Nathan Sederstrom



Box 370 Fort Myers, Florida 33902-0370

j,

October 22, 2001

Wellington Homeowner's Association

Claude Blackington 16580 Wellington Lakes Circle Fort Myers, Florida 33908

RE: Vacation of the South 30' of an Existing 40' Easement Strap #03 46 24 00 00003.0010 - Rear of Lots 7-22

Dear Mr. Blackington:

Sprint-Florida Incorporated has reviewed the request for the above referenced information. Based on the review of the request, we do not have any objections to vacating the south 30' of the existing 40' easement as shown in the above description.

If you should have any questions or require additional information, please give me a call at (941) 336-2030.

Sincerely, Sprint-Florida Incorporated

Jach H. Mitchell

Jack H. Mitchell Network Engineer I

cc: File



**Bob Janes** District One

November 1, 2001 Douglas R. St. Cerny

District Two

Rav Judah **District Three** 

Andrew W. Coy District Four

John E. Albion District Five

Donald D. Stilwell County Manager

James G. Yaeger County Attorney

Diana M. Parker County Hearing Examiner

Claude Blackington Wellington Homeowners Association 16580 Wellington Lakes Circle Fort Myers, FL 33908

SUBJECT: REVIEW AND RECOMMENDATION VACATION OF PLATTED DRAINAGE EASEMENT WELLINGTON – LOTS 7-22 SECTION 03, TOWNSHIP 46, RANGE 24

Dear Mr. Blackington:

Lee County Utilities has no objection to the proposed vacation of the existing 40 foot wide drainage easement located along the rear of lots 7-22, Wellington as recorded in Plat Book 62, pages 56-58 of Lee County Public Records.

Writer's Direct Dial Number 941)479-8181

Even though the area in question is located within Lee County Utilities' service area, we have no potable water or sanitary sewer facilities within the area to be vacated as described in the information you provided to Lee County Utilities on November 1, 2001.

If you should have any questions, or require further assistance, please do not hesitate to contact our office at 479-8531.

Sincerely,

LEE COUNTY UTILITIES

Terry A. Kelley Utilities Engineering Technician III Utilities Engineering Division

Hand-delivered

S:\UTILS\Engr\TAK\LETTERS\VAC\FY 2001\Blackington, C - Wellington Homeowners Association - Drainage Easement.doc

301 Tower Road Naples, FL 34113 Collier: 941-732-3834 Lee: 941-432-1801 FAX: 941-992-1289



October 31, 2001

Mr. Claude Blackington Wellington Homeowners association 16580 Wellington Lakes Circle Fort Myers, Florida 33908

Re: Vacation of the 30-foot drainage easement on the north side of Lots 7 through 22 of the Wellington Community, Lee County, Florida

Dear Mr. Blackington:

Comcast has reviewed the plans of the above referenced properties. Comcast has no conflict with the easement vacation of the 30-foot drainage easement on the north side of Lots 7 through 22 of the Wellington Community, Lee County, Florida.

If I can be of any additional information regarding this project, please do not hesitate to call me.

Sincerely,

Gene Howell

Gene Howell Construction Manager

GH/whs



Bob Janes District One

Douglas R. St. Cerny March 12, 2002 District Two

Ray Judah District Three

Andrew W. Coy District Four

John E. Albion District Five

Donald D. Stilwell County Manager

James G. Yaeger County Attorney

Diana M. Parker County Hearing Examinør Re: VAC2002-00008 Dear Mr. Blackington:

Mr. Claude Blackington

Wellington Lakes Circle

Fort Myers, Florida 33908

16580 Wellington Lakes Circle

**Research Committee** 

You indicated that in an effort to add footage to the existing lots 7 - 22, and protect your homes from the large trees, these platted easements prohibit the construction of your proposed site plans. Based on a review of the information provided and our subsequent research, this office has no objection to the proposed vacation.

Sincerely,

DEPARTMENT OF COMMUNITY DEVELOPMENT Development Services Division

Peter J. Eckenrode Director

PJE/sam

U:\200203\VAC20020.000\8\reviewandrec.wpd

Writer's Direct Dial Number



Bob Janes District One

Douglas R. St. Cerny November 1, 2001 District Two

Ray Judah District Three

Andrew W. Coy District Four Eart N

John E. Albion District Five

Donald D. Stilwell County Manager

James G. Yaeger County Attorney

Diana M. Parker County Hearing Examiner Claude Blackington 16580 Wellington Lake Circle Fort Myers, FL 33908

SUBJECT: PETITION TO VACATE 30 FOOT DRAINAGE/UTILITY EASEMENT Lots 7 thru 22, Wellington Subdivision

(941) 479-8132

Writer's Direct Dial Number;

Dear Mr. Blackington:

Based on the review of the documents submitted with your request, Lee County Division of Natural Resources has no objection to that proposed.

Should you have any questions, please call me at the above telephone number.

Sincerely,

ENVIRONMENTAL SERVICES DEPARTMENT

Bradley S. Vance O Professional Engineer II Natural Resources Division

cc: Don Blackburn, Development Services Joan Henry, County Attorney Office Margaret Lawson, LCDOT Roland Ottolini, P.E., NRD



Bob Janes District One

December 14, 2001

Douglas R. St. Cerny District Two

Ray Judah District Three

Andrew W. Coy District Four

John E. Albion District Five

Donald D. Stilwell **F** County Manager

James G. Yaeger County Attorney

Diana M. Parker County Hearing Examiner

ThreeMr. Claude BlackingtonW. CoyWellington Homeowners AssociationFour16580 Wellington Lakes CircleAlbionFort Myers, FL 33908

RE: Petition to Vacate: The South 30 feet of a 40 foot Buffer and Drainage Easement along the north side of Lots 7 through 22, Wellington Subdivision

Dear Mr. Blackington:

Lee County Department of Transportation has reviewed your request to vacate the above described easement recorded in Plat Book 62, pages 56 through 58. DOT has no facilities within the easement and does not maintain it. Furthermore, the roads and drainage within Wellington are not county maintained.

Therefore, DOT offers no objection tot his petition to vacate as proposed.

Very truly yours,

DEPARTMENT OF TRANSPORTATION

Margaret Lawson Right-of-way Supervisor

MAL/mlb

cc: Peter Eckenrode, Development Services Director Roland Ott9lini, Natural Resources Director Petition to Vacate File

\LCFNW04\DATA\SHARED\DOT\DOCUMENT\Petition To Vacate\2001\wellington subdivision easement.doc

P.O. Box 398, Fort Myers, Florida 33902-0398 (941) 335-2111 Internet address http://www.lee-county.com AN EQUAL OPPORTUNITY AFFIRMATIVE ACTION EMPLOYER

Hecycled Paper

479-8580

Writer's Direct Dial Number:



JEB BUSH GOVERNOR THOMAS F. BARRY, JR. SECRETARY

November 19, 2001

Claude W. Blackington Research Committee Wellington Homeowner's Association 16580 Wellington Lakes Circle Fort Myers, Florida 33908

RE: Vacation of A 30-foot Wide Drainage Easement

Dear Mr. Blackington:

Our staff has conducted a review of your request to vacate a 30-foot wide drainage easement located south of a 10-foot buffer (which is to remain) along the rear of Lots 7 - 22, inclusive, of the Wellington Subdivision, as recorded in Plat Book 62, Pages 56 - 58, Public Records of Lee County, Florida. This same area was further referenced in your letter and highlighted map of November 13, 2001.

Based on this review, we offer "No Objections" to this vacation request.

Sincerely,

James W. Dunsford, District R/W Administrator, Property Management

JWD/jwd

cc: Scott Gilbertson, P.E. - Lee County Walter McCarthy, P.E. - Lee County Joe Philips - FDOT Tom Garcia - FDOT

> District One-Right of Way Department-Property Management 801 North Broadway Avenue\*Post Office Box 1249\*Bartow, FL 33831-1249 (941)519-2413\*(941)534-7168(Fax)\*MS 1-66 WWW.UOLSEATE: ILUS



# **MEMORANDUM**

TO: Wellington Community Homeowners of Lots 7 through 22

FROM: Wellington Research Committee

SUBJECT: Informational Update Progress of Easement Vacation Proposal

DATE: October 8, 2001

а.

On September 26, 2001 an informal pre-application meeting was held at the Lee County Department of Community Development to review with the Division staff the conceptual plan for vacating the 30 foot easement in the Northeast side of the Wellington Community Rear Lots 7 through 22. The Division staff members reacted favorably and advised a field inspection.

On October 5, 2001, Jerry Murphy, Lee County Development, came to Wellington to review the property in question. His reaction to the proposal was favorable and he advised to continue the process.

The next step will be to file an application to petition the Lee County Board of Commissioners seeking their approval. It is also required that letters be sent to several governmental agencies and public utilities asking them to review the proposal and grant their approval before the application is made. Upon receipt of the letters of approval, I will then file the application to the County and send the required letters providing that the funds for the project are available.

An application fee of \$600 is required, plus additional filing fees. We are fortunate to have the assistance of a resident, Tom Murphy, land surveyor, to help us with this project and keep our costs to a minimum. I will be asking the Board of Directors to establish an escrow account to manage and provide an accounting of the funds. We will need a check for \$75 from each homeowner (Lots 7-22). Your check may be dropped off to Claude Blackington, 16580 Wellington Lakes Circle. Please make the check out to Wellington Homeowners Association with a note on your check that it is for the "easement escrow account."

If you have any questions, please do not hesitate to call Claude Blackington at 432-1082.

#### **MEMORANDUM**

TO: Wellington Community Homeowners of Lots 7 - 22

FROM: Wellington Research Committee

SUBJECT: Informational Update #2 Progress of Easement Vacation Proposal

DATE: November 24, 2001

I have been in personal contact with all the required governmental agencies and public utilities regarding our easement proposal. I have received responses from six agencies in letter form indicating no objection to our proposal. Two agencies still need to respond in writing to us. I have been in contact with our Wellington neighbor, Tom Murphy, land surveyor, and he has started preparing his phase of the proposal.

I want to thank those homeowners who have already submitted their escrow checks. Thirteen checks which have been received so far have been turned over to our treasurer, Dave Edwards, to open our escrow account. Homeowners who have not yet turned in their checks should mail or deliver them to Dave Edwards at 16524 Wellington Lakes Circle as soon as possible. Please make your check out to Wellington Homeowners Association in the amount of \$75.00 and indicate your lot number and that it is for the easement escrow account.

The county also requires I submit proof that all effected lot owners have their property taxes paid in full. The acceptable proof is a validated receipt from the tax collector. Cancelled checks or other forms or payment are not accepted. A validated receipt can be obtained by the individual taxpayer by contacting the Tax Collector once you are sure your taxes have been paid. I will make arrangements to collect all of the receipts for submittal at a later date. Your assistance with this requirement will help expedite our application process.

If you have any additional questions, please do not hesitate to contact Claude Blackington at 432-1082.

#### **MEMORANDUM**

TO: Wellington Community Homeowners of Lots 7 - 22

FROM: Wellington Research Committee

SUBJECT: Informational Update #3 Progress of Easement Vacation Proposal

DATE: January 3, 2002

All the required governmental agencies and public utilities have been contacted. We now have received seven favorable responses in writing indicating no objection to our proposal with one agency still needing to respond in writing. I will be meeting with Lee County Development on January 14, 2002 to review all documentation. Prior to this meeting, I would request that you submit to me your validated receipt from the Lee County Tax Collector. This will enable me to prove that all property taxes have been paid on the lots included in the proposal. Please refer to your update letter of November 24, 2001 for instructions. Your assistance with this requirement will help expedite our application process. I will leave a green container outside my front door at 16580 Wellington Lakes Circle for collecting the receipts

Dave Edwards, Homeowner Association Treasurer, reported to me that our easement escrow account is now open. Fifteen checks have been received with one check still due. Tom Murphy, our Wellington neighbor, has completed his part of our proposal and I want to thank him for sharing his time and expertise and completing this for us so quickly.

I want to thank everyone who has supported this process with their timely responses. We must all be together on this proposal for it will not go through without everyone's support and 100% participation.

If you have any additional questions, please do not hesitate to contact Claude Blackington at 432-1082.

16580 Wellington Lakes Circle (lot 21) Fort Myers, FL 33908 June 2, 2001

Mr. Gary Young President, Wellington Homeowners Association Fort Myers, FL 33908

Dear Mr. Young,

I would like to request the Board of Directors of the Wellington Homeowners Association to vote on vacating the 30 ft. drainage easement northeast side of our rear lots (Fernwalk side). The easement falls very close to some of our homes preventing expansion of any structure like a pool, fence, etc. from being erected within the drainage easement. Eliminating the drainage easement would allow more use of our back lots and would improve the value of our lots.

Respectfully submitted,

Claude W Blackington

Claude W. Blackington

# Wellington Homeowners Association +++

June 27, 2001

To Whom it May Concern:

On June 3, 2001 the homeowners of Wellington held their monthly meeting. A quorum was established with 28 homeowners in attendance.

As of the March 25, 2001 meeting, all irrigation has been turned off along the Northern perimeter and no longer the associations responsibility. Responsibility has been placed over to the homeowners.

The research committee is requesting to vacate 30 feet of the 40 foot buffer/easement along the Northern perimeter of the Wellington community. June 3, 2001 the board members voted that 30 feet of the 40 foot buffer/easement was not needed for the association and was all in favor to vacate. Gary Young (president) motioned, Tony Persichilli (director) second the motion, Regina Toops (secretary) and Dave Edwards (treasurer) voted all in favor.

Wellington Homeowners Association

Regina Toops Venh

#### WELLINGTON HOMEOWNER'S ASSOCIATION c/o Universal Vacations 7050 Winkler Road - Suite 108 Fort Myers, FL 33919

To All Concerned Agencies:

This letter is to notify you of the Wellington Homeowner's Association's intent to petition the Lee County Board of Commissioners to vacate an easement on the Northeast side of the Wellington Community at the rear of Lots 7 through 22.

To facilitate the process of this petition, we have given Claude Blackington, a Wellington resident, permission to represent the Wellington Homeowner's Association. Please provide him with all of the information necessary to proceed with this petition.

Respectfully submitted Gary Youn President

Wellington Homeowner's Association

## RESOLUTION NO. \_\_\_\_\_ TO SET PUBLIC HEARING FOR PETITION TO VACATE Case Number: VAC2002-00008

WHEREAS, a Petition to Vacate was filed with the Board of County Commissioners; and

WHEREAS, the Petitioner seeks to abandon, discontinue, close or vacate a portion of a plat, easement, parcel or right-of-way legally described in the attached Exhibit "A".

WHEREAS, under Florida Statute and the Lee County Administrative Code, the Board must hold a Public Hearing in order to grant a vacation affecting a public easement, public right-of-way or platted lands.

BE IT THEREFORE RESOLVED by the Board of County Commissioners of Lee County, Florida, as follows:

1. A Public Hearing on Petition to Vacate No. \_\_\_\_\_\_ is set for the \_\_\_\_\_\_ in the Lee County Commission Chambers.

2. A Notice of Public Hearing on this Petition to Vacate will be published in accordance with the Lee County Administrative Code.

THIS RESOLUTION passed by voice and entered into the minutes of the Board of County Commissioners of Lee County, Florida this

ATTEST: CHARLIE GREEN, CLERK

**Deputy Clerk Signature** 

Chairman Signature

Please Print Name

Please Print Name

APPROVED AS TO FORM

County Attorney Signature

**Please Print Name** 

h:\forms\vacation\resotoph.doc





VAC2002-00008

950 Encore Way · Naples, Florida 34110 · Phone: 941.254.2000 · Fax: 941.254.2099

11/30/01 HM PROECT #8200 HM REF. # B-3490

LEGAL DESCRIPTION:

THE SOUTH 30.00 FEET, OF THE NORTH 40.00 FEET, OF LOTS 7 THROUGH 22, OF WELLINGTON ACCORDING TO THE PLAT THEREOF AS RECORDED IN PLAT BOOK 62, PAGES 56 THROUGH 58 OF THE PUBLIC RECORDS OF LEE COUNTY, FLORIDA.

LESS AND EXCEPT

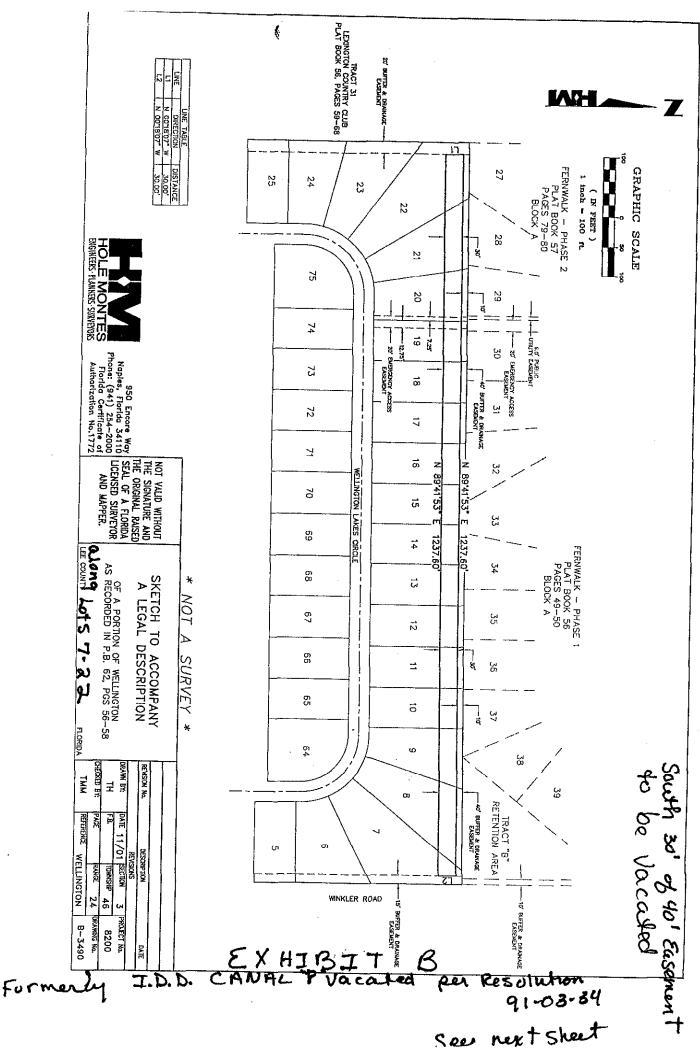
THE EAST 15.00 FEET OF LOT 7 OF WELLINGTON ACCORDING TO THE PLAT THEREOF AS RECORDED IN PLAT BOOK 62, PAGES 56 THROUGH 58 OF THE PUBLIC RECORDS OF LEE COUNTY, FLORIDA.

AND LESS AND EXCEPT

THE WEST 20.00 FEET OF LOT 22 OF WELLINGTON ACCORDING TO THE PLAT THEREOF AS RECORDED IN PLAT BOOK 62, PAGES 56 THROUGH 58 OF THE PUBLIC RECORDS OF LEE COUNTY, FLORIDA.

THIS PROPERTY SUBJECT TO EASEMENTS, RESERVATIONS OR RESTRICTIONS OF RECORD.

HOLE MONTES, INC. CERTIFICATE OF AUTHORIZATION LB #1772 Wwwwhr P.S.M. #5628 Othal THOMAS M. MURPHY STATE OF FLORIDA and any the tot



### NOTICE OF PUBLIC HEARING FOR PETITION TO VACATE

Case Number: VAC2002-00008

#### TO WHOM IT MAY CONCERN:

Notice is hereby given that on the <u>llth day of June 2002 @5:00 PM</u> in the County Commissioners' Meeting Room, Old Lee County Courthouse, 2120 Main Street, Fort Myers, Florida, the Board of County Commissioners of Lee County, Florida, will consider and take action on a Petition vacating the public's interest in the easement, plat or portion of a plat legally described in the attached Exhibit "A".

Interested parties may appear in person or through a representative and be heard with respect to the Petition to Vacate.

Anyone wishing to appeal the decision made by the Board with respect to any matter considered at this meeting will need a record of the proceeding for such appeal, and may need a verbatim record, to include all testimony and evidence upon which the appeal is to be based.

A copy of the Petition to Vacate is on file in the Office of the Clerk of the Circuit Court of Lee County, Florida, Minutes Office, 2115 Second Street, Fort Myers, Florida.

# SOUTH VDeputy Clerk Signature

Please Print Name

#### APPROVED AS TO FORM

County Attorney Signature

Please Print Name

h:\forms\vacation\13-1ph.doc



VAC2002-00008

950 Encore Way · Naples, Florida 34110 · Phone: 941.254.2000 · Fax: 941.254.2099

11/30/01 HM PROECT #8200 HM REF. # B-3490

LEGAL DESCRIPTION:

.e.

THE SOUTH 30.00 FEET, OF THE NORTH 40.00 FEET, OF LOTS 7 THROUGH 22, OF WELLINGTON ACCORDING TO THE PLAT THEREOF AS RECORDED IN PLAT BOOK 62, PAGES 56 THROUGH 58 OF THE PUBLIC RECORDS OF LEE COUNTY, FLORIDA.

LESS AND EXCEPT

THE EAST 15.00 FEET OF LOT 7 OF WELLINGTON ACCORDING TO THE PLAT THEREOF AS RECORDED IN PLAT BOOK 62, PAGES 56 THROUGH 58 OF THE PUBLIC RECORDS OF LEE COUNTY, FLORIDA.

AND LESS AND EXCEPT

THE WEST 20.00 FEET OF LOT 22 OF WELLINGTON ACCORDING TO THE PLAT THEREOF AS RECORDED IN PLAT BOOK 62, PAGES 56 THROUGH 58 OF THE PUBLIC RECORDS OF LEE COUNTY, FLORIDA.

THIS PROPERTY SUBJECT TO EASEMENTS, RESERVATIONS OR RESTRICTIONS OF RECORD.

HOLE MONTES, INC. CERTIFICATE OF AUTHORIZATION LB #1772 k<sub>o</sub> 4 Murph BY P.S.M. #5628 mat THOMÁS M. MURPHY STATE OF FLORIDA and a contraction



VAC2002-00008

950 Encore Way · Naples, Florida 34110 · Phone: 941.254.2000 · Fax: 941.254.2099

11/30/01 HM PROECT #8200 HM REF, # B-3490

LEGAL DESCRIPTION:

THE SOUTH 30.00 FEET, OF THE NORTH 40.00 FEET, OF LOTS 7 THROUGH 22, OF WELLINGTON ACCORDING TO THE PLAT THEREOF AS RECORDED IN PLAT BOOK 62, PAGES 56 THROUGH 58 OF THE PUBLIC RECORDS OF LEE COUNTY, FLORIDA.

LESS AND EXCEPT

THE EAST 15.00 FEET OF LOT 7 OF WELLINGTON ACCORDING TO THE PLAT THEREOF AS RECORDED IN PLAT BOOK 62, PAGES 56 THROUGH 58 OF THE PUBLIC RECORDS OF LEE COUNTY, FLORIDA.

AND LESS AND EXCEPT

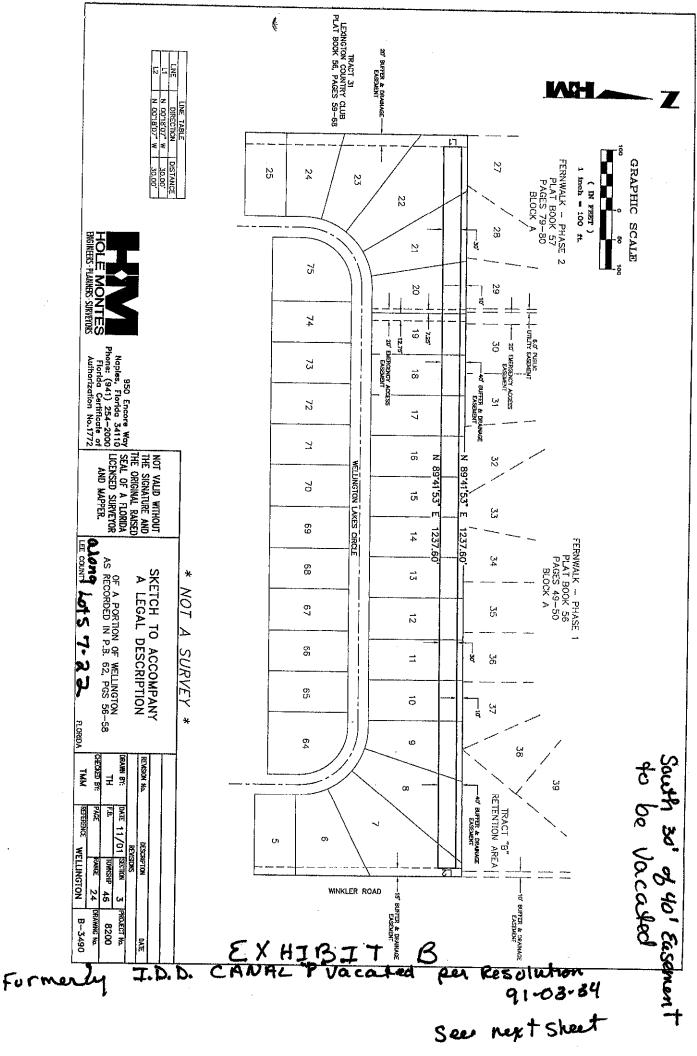
THE WEST 20.00 FEET OF LOT 22 OF WELLINGTON ACCORDING TO THE PLAT THEREOF AS RECORDED IN PLAT BOOK 62, PAGES 56 THROUGH 58 OF THE PUBLIC RECORDS OF LEE COUNTY, FLORIDA.

THIS PROPERTY SUBJECT TO EASEMENTS, RESERVATIONS OR RESTRICTIONS OF RECORD.

HOLE MONTES, INC. CERTIFICATE OF AUTHORIZATION LB #1772 Wwwen P.S.M. #5628 STATE OF FLORIDA THOMAS M. MURPHY

# EXHIBIT F

U:\8200\M-Miscellaneous\WELLINGTON\EASE.DOC



I,