3	Lee County Board Of C Agenda Iten		Blue Sheet No	. 20020185
1. REQUESTED MOTION:	Agenda Hen	· Surrents J	araste Manuel I (U	
ACTION REQUESTED: Adopt a Resolution Walter Hagen Ct.) as recorded in Plat B	on on Petition VAC2001 Book 34, Page 13, in the	-00063 to Vacate a Public Records of	a portion of the cul-de-sac Lee County, Florida	for River Club Ct. (f.k.a.
WHY ACTION IS NECESSARY: To build he conditions and the rights-of-way are	nomes on the adjacent l not necessary to acco	ots. The vacation ommodate any fut	of these rights-of-way v ure traffic requirement.	vill not alter traffic
WHAT ACTION ACCOMPLISHES: Vacate	es the right-of-way.			•
2. DEPARTMENTAL CATEGORY:	04 Community Deve		3. MEETING DATE:	
COMMISSION DISTRICT #: 4		# 5	A2_	12-2002
	5:00	<u> </u>		
4. AGENDA:	5. <u>REQUIREMENT/PU</u> (Specify)	JRPOSE:	6. REQUESTOR OF INF	<u>ORMATION</u> :
CONSENT	X STATUTE	F.S. Ch. 177	A. COMMISSIONER	
ADMINISTRATIVE	ORDINANCE		B. DEPARTMENT	Community Development  Development Services
APPEALS	X ADMIN, CODE	13-1	C. DIVISION	02/20/02
X PUBLIC	OTHER		BY:	02/20/02
WALK ON TIME REQUIRED:			<u> </u>	Peter J. Eckenrode, Director
7. BACKGROUND:				
The complete Petition to Vacate was subeverly A. Dibble, Trustee. <b>LOCATION:</b> The northeastern portion Page 13, as recorded in the Official Rethe attached Exhibit "A". The site is location to the page 13 south, Range 25 East.	of the River Club Court cords of the Public Rec	(f.k.a. Walter Hage ords of Lee County	en Court) cul-de-sac as re , Florida and being more	corded in Plat Book 34, particularly described on
The portion of the cul-de-sac is no long northeasterly with a new cul-de-sac as A Perpetual Public Utility Easement Gra	recorded in Plat Book 5	9, Page 68, of the l	Public Records of Lee Co	ounty, Florida.
conjunction with this vacation, if approv		,, 200 000, 0		
Documentation pertaining to this Petitic Department.	on to Vacate is available	for viewing at the	Office of the Clerk of Circ	uit Court, Minutes
There are no objections to this Petition	to Vacate. Staff recomm	ends adoption of thi	is resolution.	
Attached to this Blue sheet is the Resolut	tion for Petition to Vacate	, Exhibit "A" – legal (	description, and Exhibit "B'	' - Sketch.
8. MANAGEMENT RECOMMENDATION	<u>s</u> :			
	9. RECOMM	ENDED APPROVAL	<u> </u>	
				G
A B C Department Purchasing Human Director or Contracts Resources	D E Other County Attorney	<u> </u>	Budges Services	County Manager
Margy N/A N/A	N/V XVV	22/02/1	OM Risk GO	ZINGZ WARRINGS
10. <u>dommission action</u> :	$\mathcal{J}_{i}$			in an Althor
DENI	CRRED	RECEIVED BY COUNTY ADM	IN. 10 3	CO. ATTY.
		COUNTY ADM		JAK Parladores i

144

;

941-694-2335 phone 941-694-2355 fax ktrask@msn.com s u r v e y o r s
Florida Licensed Business No. LB7136

5884 Enterprise Parkway Fort Myers, FL 33905

DESCRIPTION OF A PARCEL LYING IN SECTION 31, T-43-S, R-25-E, LEE COUNTY, FLORIDA.

(PARCEL A - PART OF CULDESAC)

A TRACT OR PARCEL OF LAND SITUATED IN THE STATE OF FLORIDA, COUNTY OF LEE, LYING IN SECTION 31, TOWNSHIP 43 SOUTH, RANGE 25 EAST, BEING A PART OF WALTER HAGEN COURT, N.E., (NOW KNOWN AS RIVER CLUB COURT) AS SHOWN ON THE RECORD PLAT OF RIVERBEND EAST, PLAT BOCK 34, PAGE 13, LEE COUNTY PUBLIC RECORDS AND BEING FURTHER BOUNDED AND DESCRIBED AS FOLLOWS:

COMMENCING AT THE CENTER OF CULDESAC AT THE NORTHEASTERLY END OF SAID WALTER HAGEN COURT, N.E.; THENCE N.53°40'12"W., FOR 40.00 FEET TO THE CENTERLINE OF SAID WALTER HAGEN COURT; THENCE S.36°19'48"W. ALONG SAID CENTERLINE, FOR 182.45 FEET; THENCE S.53°40'12"E., FOR 25.00 FEET TO THE SOUTHEASTERLY LINE OF SAID WALTER HAGEN COURT; THENCE N.36°19'48"E. ALONG SAID SOUTHEASTERLY LINE, FOR 41.03 FEET TO THE POINT OF BEGINNING; THENCE CONTINUE N.36°19'48"E., ALONG A PROLONGATION OF SAID SOUTHEASTERLY LINE, FOR 70.97 FEET; THENCE S.53°40'12"E., FOR 29.55 FEET TO SAID SOUTHEASTERLY LINE, BEING A POINT ON A CURVE TO THE LEFT, HAVING: A RADIUS OF 100.00 FEET, A CENTRAL ANGLE OF 45°12'33", A CHORD BEARING OF S.58°56'05"W. AND A CHORD LENGTH OF 76.87 FEET; THENCE ALONG SAID SOUTHEASTERLY LINE AND THE ARC OF SAID CURVE, AN ARC LENGTH OF 78.90 FEET TO THE POINT OF BEGINNING.

PARCEL CONTAINS 1445 SQUARE FEET OR 0.03 ACRES, MORE OR LESS.

BEARINGS ARE BASED ON THE CENTERLINE OF WALTER HAGEN COURT, N.E., AS BEARING S,36°19'48"W.

PARCEL SUBJECT TO ALL EASEMENTS, RIGHTS OF WAY AND RESTRICTIONS OF RECORD.

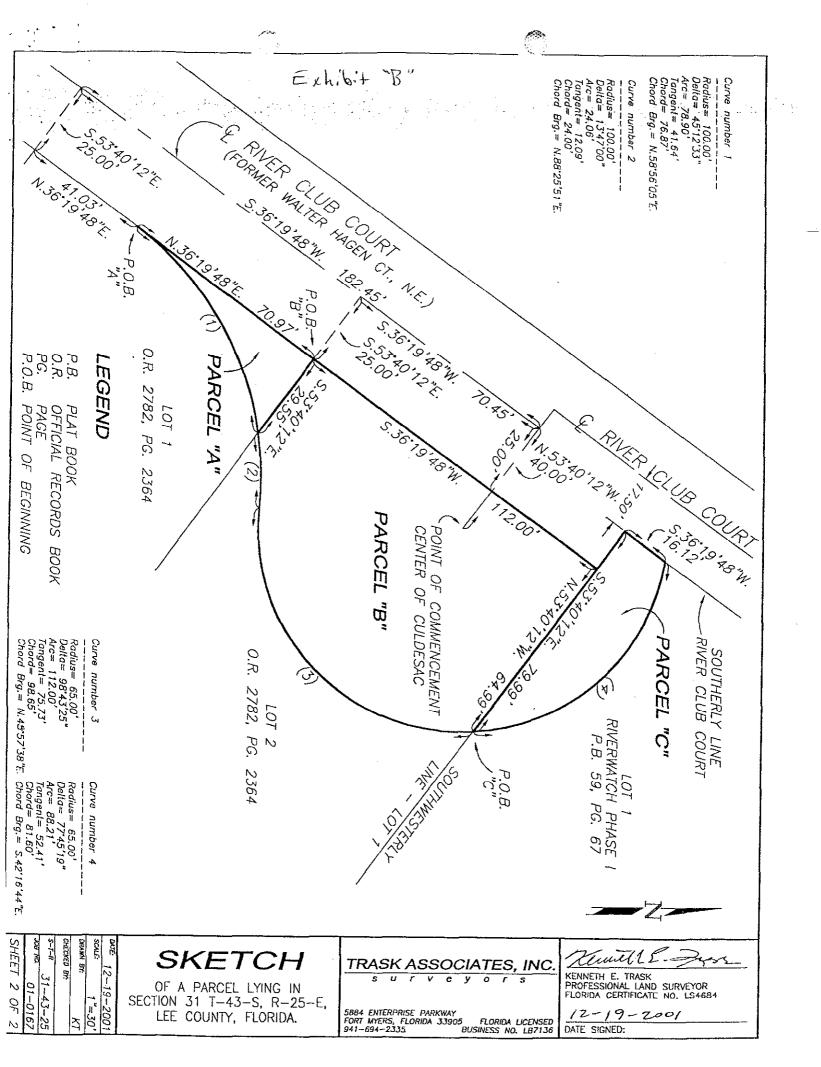
TRASK ASSOCIATES, INC.

Lewith F. Dur

**DECEMBER 19, 2001** 

KENNETH E. TRASK

PROFESSIONAL LAND SURVEYOR FLORIDA LICENSE NO. LS4684



941–694–2335 phone 941–694–2355 fax 'ktrask@msn.com

#### surveyors

Florida Licensed Business No. LB7136

5884 Enterprise Parkway Fort Myers, FL 33905

DESCRIPTION OF A PARCEL LYING IN SECTION 31, T-43-S, R-25-E, LEE COUNTY, FLORIDA.

(PARCEL B - PART OF CULDESAC)

A TRACT OR PARCEL OF LAND SITUATED IN THE STATE OF FLORIDA, COUNTY OF LEE, LYING IN SECTION 31, TOWNSHIP 43 SOUTH, RANGE 25 EAST, BEING A PART OF WALTER HAGEN COURT, N.E. (NOW KNOWN AS RIVER CLUB COURT), AS SHOWN ON THE RECORD PLAT OF RIVERBEND EAST, PLAT BOOK 34, PAGE 13, LEE COUNTY PUBLIC RECORDS AND BEING FURTHER BOUNDED AND DESCRIBED AS FOLLOWS:

COMMENCING AT THE CENTER OF CULDESAC AT THE NORTHEASTERLY END OF SAID WALTER HAGEN COURT, N.E.; THENCE N.53°40'12"W., FOR 40.00 FEET TO THE CENTERLINE OF SAID WALTER HAGEN COURT; THENCE S.36°19'48"W. ALONG SAID CENTERLINE, FOR 70.45 FEET; THENCE S.53°40'12"E., FOR 25.00 FEET TO THE POINT OF BEGINNING; THENCE CONTINUE S.53°40'12"E., FOR 29.55 FEET TO THE SOUTHEASTERLY LINE OF SAID WALTER HAGEN COURT, BEING A POINT ON A CURVE TO THE RIGHT, HAVING: A RADIUS OF 100.00 FEET, A CENTRAL ANGLE OF 13°47'00", A CHORD BEARING OF N.88°25'51"E. AND A CHORD LENGTH OF 24.00 FEET: THENCE ALONG SAID SOUTHEASTERLY LINE AND THE ARC OF SAID CURVE, AN ARC LENGTH OF 24.06 FEET TO THE POINT OF REVERSE CURVATURE OF A CURVE TO THE LEFT, HAVING: A RADIUS OF 65,00 FEET, A CENTRAL ANGLE OF 98°43'25", A CHORD BEARING OF N.45°57'38"E. AND A CHORD LENGTH OF 98.65 FEET; THENCE ALONG SAID SOUTHEASTERLY LINE AND THE ARC OF SAID CURVE, AN ARC LENGTH OF 112.00 FEET TO THE END OF SAID CURVE AND TO A SOUTHWESTERLY CORNER OF LOT 1, RIVERWATCH PHASE I, PLAT BOOK 59, PAGE 68, SAID LEE COUNTY PUBLIC RECORDS; THENCE N.53°40'12"W. ALONG A NORTHWESTERLY PROLONGATION OF THE SOUTHWESTERLY LINE OF SAID LOT 1, FOR 64.99 FEET; THENCE S.36°19'48"W., PARALLEL WITH AND 25:00 FEET SOUTHEASTERLY OF (AS MEASURED ON A PERPENDICULAR) SAID CENTERLINE OF WALTER HAGEN COURT, FOR 112.00 FEET TO THE POINT OF BEGINNING.

PARCEL CONTAINS 7634 SQUARE FEET OR 0.18 ACRES, MORE OR LESS.

BEARINGS ARE BASED ON THE CENTERLINE OF WALTER HAGEN COURT, N.E., AS BEARING S.36°19'48"W.

PARCEL SUBJECT TO ALL EASEMENTS, RIGHTS OF WAY AND RESTRICTIONS OF RECORD.

TRASK ASSOCIATES, INC.

**DECEMBER 19, 2001** 

KENNETH E. TRASK

PROFESSIONAL LAND SURVEYOR FLORIDA LICENSE NO. LS4684

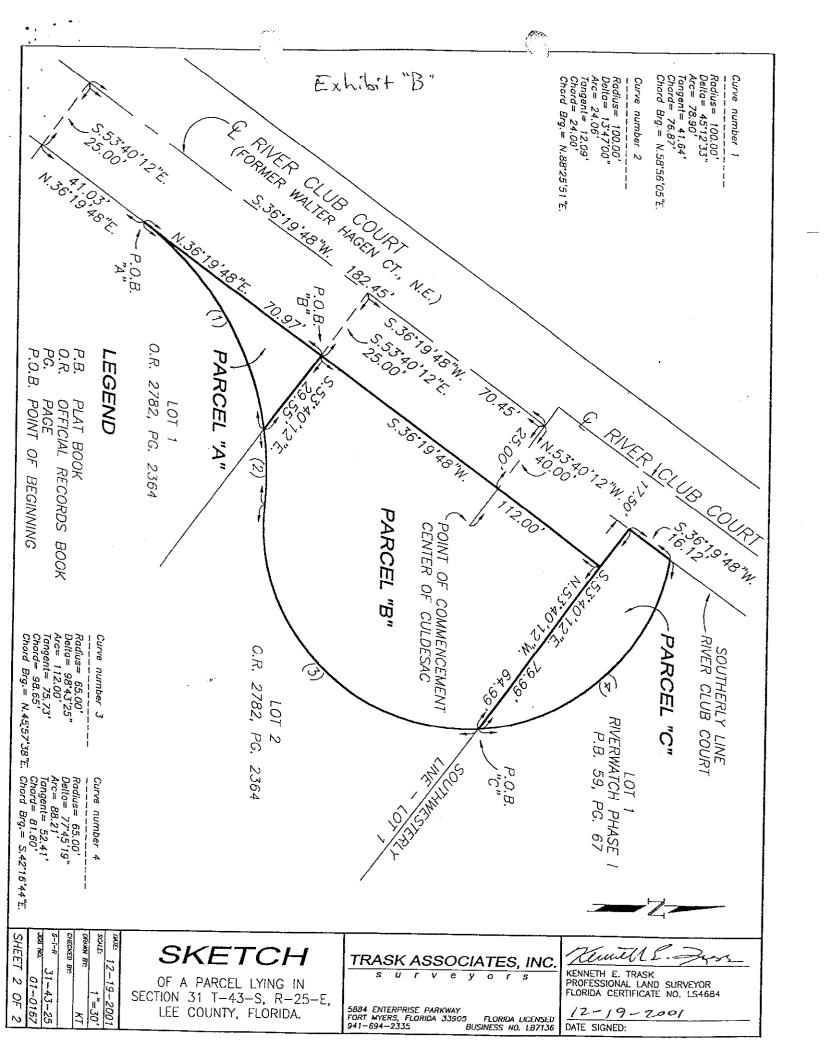


Exhibit "A"

941-694-2335 phone 941-694-2355 fax ktrask@msn.com

#### surveyors

Florida Licensed Business No. LB7136

5884 Enterprise Parkway Fort Myers, FL 33905

DESCRIPTION OF A PARCEL LYING IN SECTION 31, T-43-S, R-25-E, LEE COUNTY, FLORIDA.

(PARCEL C - PART OF CULDESAC)

A TRACT OR PARCEL OF LAND SITUATED IN THE STATE OF FLORIDA, COUNTY OF LEE, LYING IN SECTION 31, TOWNSHIP 43 SOUTH, RANGE 25 EAST, BEING A PART OF WALTER HAGEN COURT, N.E. (NOW KNOWN AS RIVER CLUB COURT), AS SHOWN ON THE RECORD PLAT OF RIVERBEND EAST, PLAT BOOK 34, PAGE 13, LEE COUNTY PUBLIC RECORDS AND BEING FURTHER BOUNDED AND DESCRIBED AS FOLLOWS:

COMMENCING AT THE CENTER OF CULDESAC AT THE NORTHEASTERLY END OF SAID WALTER HAGEN COURT, N.E.; THENCE N.86°35'56"E. FOR 65.00 FEET TO THE CORNER OF LOT 1, RIVERWATCH PHASE I, PLAT BOOK 59, PAGE 68, SAID LEE COUNTY PUBLIC RECORDS, AT THE NORTHWESTERLY END OF THE SOUTHWESTERLY LINE OF SAID LOT 1; THENCE N.53°40'12"W. ALONG A PROLONGATION OF SAID SOUTHWESTERLY LINE OF LOT 1, FOR 79.99 FEET; THENCE N.36°19'48"E. ALONG A PROLONGATION OF THE SOUTHERLY LINE OF RIVER CLUB COURT, AS SHOWN ON THE RECORD PLAT OF SAID RIVERWATCH PHASE I, FOR 16.12 FEET TO THE WESTERLYMOST CORNER OF SAID LOT 1, BEING A POINT ON SAID CULDESAC, AND A CURVE TO THE RIGHT, HAVING: A RADIUS OF 65.00 FEET, A CENTRAL ANGLE OF 77°45'19", A CHORD BEARING OF S.42°16'44"E. AND A CHORD LENGTH OF 81.60 FEET; THENCE ALONG THE EASTERLY END OF SAID CULDESAC AND THE ARC OF SAID CURVE, AN ARC LENGTH OF 88.21 FEET TO THE POINT OF BEGINNING.

PARCEL CONTAINS 1447 SQUARE FEET OR 0.03 ACRES, MORE OR LESS.

BEARINGS ARE BASED ON THE CENTERLINE OF WALTER HAGEN COURT, N.E., AS BEARING S.36°19'48"W.

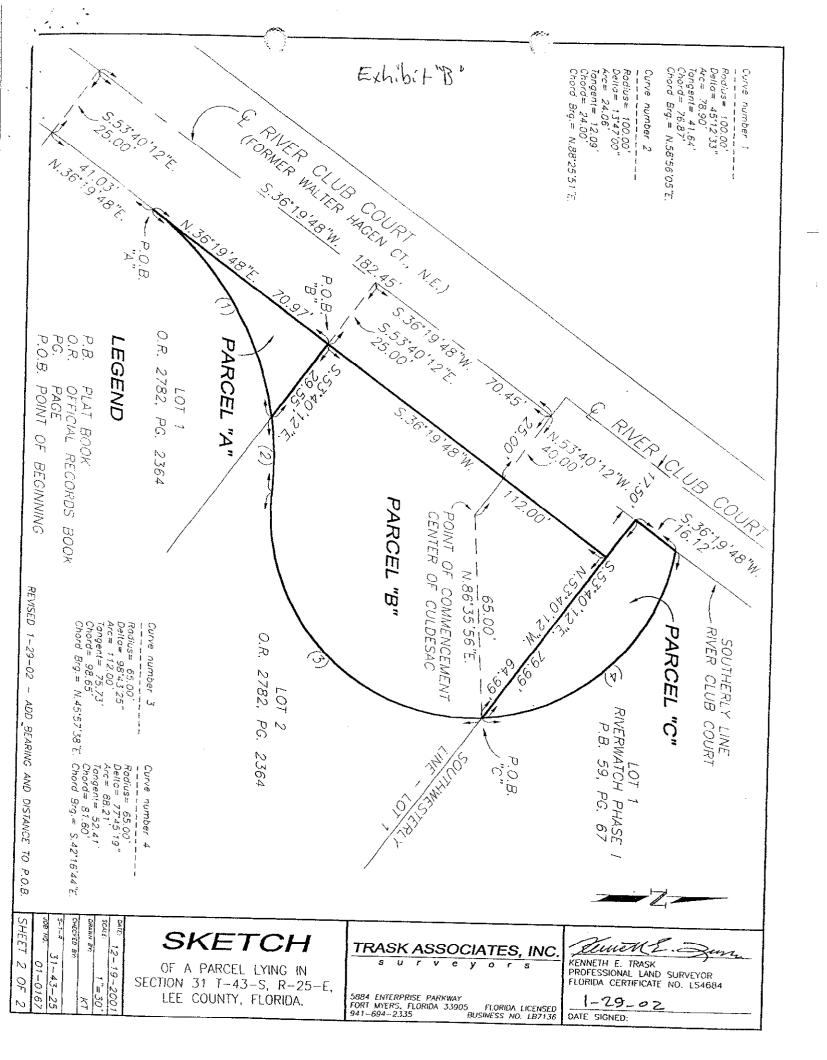
PARCEL SUBJECT TO ALL EASEMENTS, RIGHTS OF WAY AND RESTRICTIONS OF RECORD.

TRASK ASSOCIATES, INC.

JANUARY 29, 2001

KENNETH E. TRASK

PROFESSIONAL LAND SURVEYOR



#### THIS INSTRUMENT PREPARED BY:

Department of Community Development Development Services Division 1500 Monroe Street Fort Myers Florida 33901

R	ES	റ	1 1	П	Γľ <i>(</i>	71	l l	J١	$\cap$
	LU	v	_,	_		~ "	. 1	ч,	◡.

### FOR PETITION TO VACATE

Case Number: VAC2001-00063

WHEREAS, Petitioner Thomas Hoolihan of Seago Group Inc., Raymond F. Dibble, Trustee, and Beverly A. Dibble, Trustee in accordance with Florida Statute (F.S.) Chapter 177 and Lee County Administrative Code (LCAC) 13-1, filed a Petition to Vacate the public's interest in the easement, plat or portion of a plat legally described in the attached Exhibit "A"; and

WHEREAS, the Board of County Commissioners of Lee County, Florida held a Public Hearing on this Petition to Vacate on the March 12, 2002 at 5:00 p.m. ; and

WHEREAS, a legally sufficient Affidavit of Publication regarding the Notice of Public Hearing on this Petition to Vacate was entered into the minutes of the County Commission Meeting; and

WHEREAS, the Petitioner(s) has fee simple title ownership to the underlying land sought to be vacated; and

WHEREAS, the Petitioner(s) has provided proof that all applicable state and county taxes have been paid; and

WHEREAS, Petitioner(s) did provide notice to all affected property owners concerning the intent of the Petition to Vacate in accordance with LCAC 13-1; and

WHEREAS, the letters of review and recommendation provided by the various governmental and utility entities indicate that granting the Petition to Vacate will not affect the ownership or right of convenient access of persons owning other parts of the subdivision.

NOW therefore be it resolved by the Board of County Commissioners as follows:

1.	Petition to Vacate No.	VAC2001-00063	_ is hereby granted.
----	------------------------	---------------	----------------------

- 2. The public's interest in the easement, plat or portion of a plat legally described in Exhibit "A" and graphically depicted in the sketch attached as Exhibit "B" is hereby vacated.
- 3. This Resolution will become effective upon recording of a fully executed copy in the public records of Lee County, Florida.

This Resolution passed by voice and entered into the minutes of the Board of County Commissioners of Lee County, Florida, this \_\_\_\_\_\_ **BOARD OF COUNTY COMMISSIONERS** CHARLIE GREEN, CLERK OF LEE COUNTY, FLORIDA Deputy Clerk Signature Chairman Signature APPROVED AS TO FORM County Attorney Signature

Please Print Name

941-694-2335 phone 941-694-2355 fax ktrask@msn.com

#### surveyors

Florida Licensed Business No. LB7136

5884 Enterprise Parkway Fort Myers, FL 33905

DESCRIPTION OF A PARCEL LYING IN SECTION 31, T-43-S, R-25-E, LEE COUNTY, FLORIDA.

(PARCEL A - PART OF CULDESAC)

A TRACT OR PARCEL OF LAND SITUATED IN THE STATE OF FLORIDA, COUNTY OF LEE, LYING IN SECTION 31, TOWNSHIP 43 SOUTH, RANGE 25 EAST, BEING A PART OF WALTER HAGEN COURT, N.E., (NOW KNOWN AS RIVER CLUB COURT) AS SHOWN ON THE RECORD PLAT OF RIVERBEND EAST, PLAT BOCK 34, PAGE 13, LEE COUNTY PUBLIC RECORDS AND BEING FURTHER BOUNDED AND DESCRIBED AS FOLLOWS:

COMMENCING AT THE CENTER OF CULDESAC AT THE NORTHEASTERLY END OF SAID WALTER HAGEN COURT, N.E.; THENCE N.53°40'12"W., FOR 40.00 FEET TO THE CENTERLINE OF SAID WALTER HAGEN COURT; THENCE S.36°19'48"W. ALONG SAID CENTERLINE, FOR 182.45 FEET; THENCE S.53°40'12"E., FOR 25.00 FEET TO THE SOUTHEASTERLY LINE OF SAID WALTER HAGEN COURT; THENCE N.36°19'48"E. ALONG SAID SOUTHEASTERLY LINE, FOR 41.03 FEET TO THE POINT OF BEGINNING; THENCE CONTINUE N.36°19'48"E., ALONG A PROLONGATION OF SAID SOUTHEASTERLY LINE, FOR 70.97 FEET; THENCE S.53°40'12"E., FOR 29.55 FEET TO SAID SOUTHEASTERLY LINE, BEING A POINT ON A CURVE TO THE LEFT, HAVING: A RADIUS OF 100.00 FEET, A CENTRAL ANGLE OF 45°12'33", A CHORD BEARING OF S.58°56'05"W. AND A CHORD LENGTH OF 76.87 FEET; THENCE ALONG SAID SOUTHEASTERLY LINE AND THE ARC OF SAID CURVE, AN ARC LENGTH OF 78.90 FEET TO THE POINT OF BEGINNING.

PARCEL CONTAINS 1445 SQUARE FEET OR 0.03 ACRES, MORE OR LESS.

BEARINGS ARE BASED ON THE CENTERLINE OF WALTER HAGEN COURT, N.E., AS BEARING S.36°19'48"W.

PARCEL SUBJECT TO ALL EASEMENTS, RIGHTS OF WAY AND RESTRICTIONS OF RECORD.

TRASK ASSOCIATES, INC.

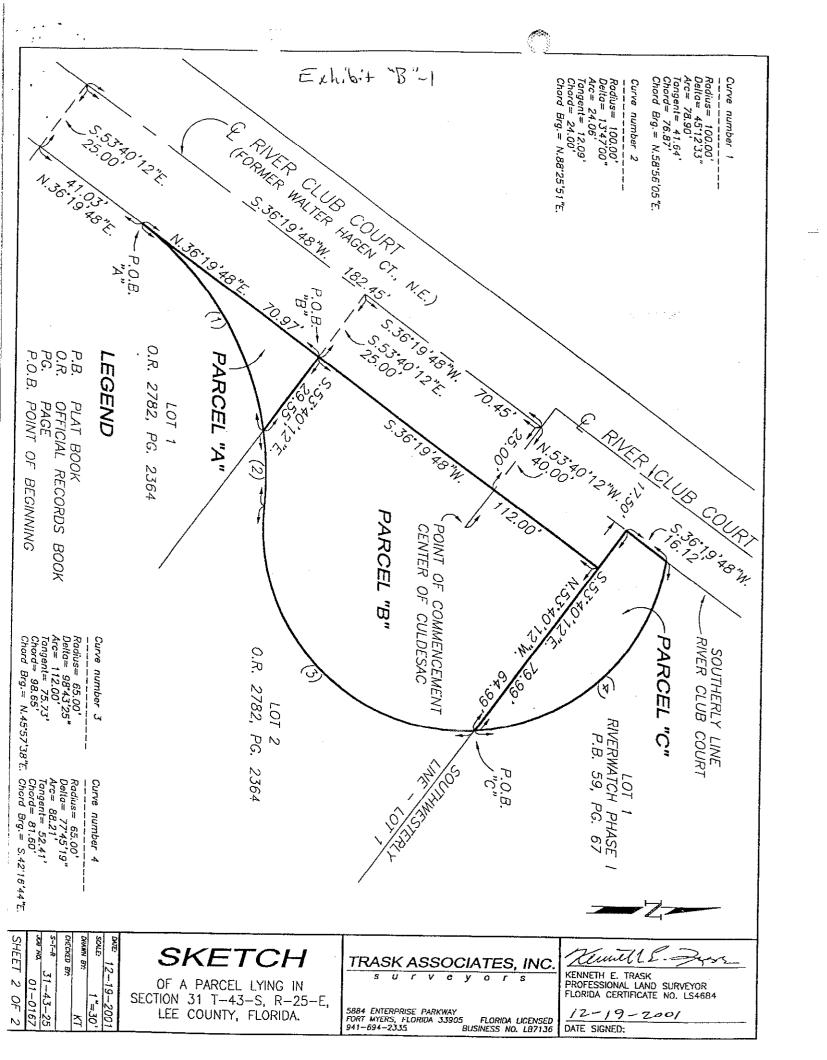
**DECEMBER 19, 2001** 

KENNETH E. TRASK

PROFESSIONAL LAND SURVEYOR

FLORIDA LICENSE NO. LS4684

Tennetr f. Jan



941-694-2335 phone 941-694-2355 fax ktrask@msn.com

#### surveyors

Florida Licensed Business No. LB7136

5884 Enterprise Parkway Fort Myers, FL 33905

DESCRIPTION OF A PARCEL LYING IN SECTION 31, T-43-S, R-25-E, LEE COUNTY, FLORIDA.

(PARCEL B - PART OF CULDESAC)

A TRACT OR PARCEL OF LAND SITUATED IN THE STATE OF FLORIDA, COUNTY OF LEE, LYING IN SECTION 31, TOWNSHIP 43 SOUTH, RANGE 25 EAST, BEING A PART OF WALTER HAGEN COURT, N.E. (NOW KNOWN AS RIVER CLUB COURT), AS SHOWN ON THE RECORD PLAT OF RIVERBEND EAST, PLAT BOOK 34, PAGE 13, LEE COUNTY PUBLIC RECORDS AND BEING FURTHER BOUNDED AND DESCRIBED AS FOLLOWS:

COMMENCING AT THE CENTER OF CULDESAC AT THE NORTHEASTERLY END OF SAID WALTER HAGEN COURT, N.E.; THENCE N.53°40'12"W., FOR 40.00 FEET TO THE CENTERLINE OF SAID WALTER HAGEN COURT; THENCE S.36°19'48"W. ALONG SAID CENTERLINE, FOR 70.45 FEET; THENCE S.53°40'12"E., FOR 25.00 FEET TO THE POINT OF BEGINNING; THENCE CONTINUE S.53°40'12"E., FOR 29.55 FEET TO THE SOUTHEASTERLY LINE OF SAID WALTER HAGEN COURT, BEING A POINT ON A CURVE TO THE RIGHT, HAVING: A RADIUS OF 100.00 FEET, A CENTRAL ANGLE OF 13°47'00", A CHORD BEARING OF N.88°25'51"E. AND A CHORD LENGTH OF 24.00 FEET; THENCE ALONG SAID SOUTHEASTERLY LINE AND THE ARC OF SAID CURVE, AN ARC LENGTH OF 24.06 FEET TO THE POINT OF REVERSE CURVATURE OF A CURVE TO THE LEFT, HAVING: A RADIUS OF 65.00 FEET, A CENTRAL ANGLE OF 98°43'25", A CHORD BEARING OF N.45°57'38"E. AND A CHORD LENGTH OF 98.65 FEET; THENCE ALONG SAID SOUTHEASTERLY LINE AND THE ARC OF SAID CURVE, AN ARC LENGTH OF 112.00 FEET TO THE END OF SAID CURVE AND TO A SOUTHWESTERLY CORNER OF LOT 1, RIVERWATCH PHASE I, PLAT BOOK 59, PAGE 68, SAID LEE COUNTY PUBLIC RECORDS; THENCE N.53°40'12"W. ALONG A NORTHWESTERLY PROLONGATION OF SOUTHWESTERLY LINE OF SAID LOT 1, FOR 64.99 FEET; THENCE S.36°19'48"W., PARALLEL WITH AND 25.00 FEET SOUTHEASTERLY OF (AS MEASURED ON A PERPENDICULAR) SAID CENTERLINE OF WALTER HAGEN COURT, FOR 112.00 FEET TO THE POINT OF BEGINNING.

PARCEL CONTAINS 7634 SQUARE FEET OR 0.18 ACRES, MORE OR LESS.

BEARINGS ARE BASED ON THE CENTERLINE OF WALTER HAGEN COURT, N.E., AS BEARING S.36°19'48"W.

PARCEL SUBJECT TO ALL EASEMENTS, RIGHTS OF WAY AND RESTRICTIONS OF RECORD.

TRASK ASSOCIATES, INC.

**DECEMBER 19, 2001** 

KENNETH E. TRASK

PROFESSIONAL LAND SURVEYOR FLORIDA LICENSE NO. LS4684

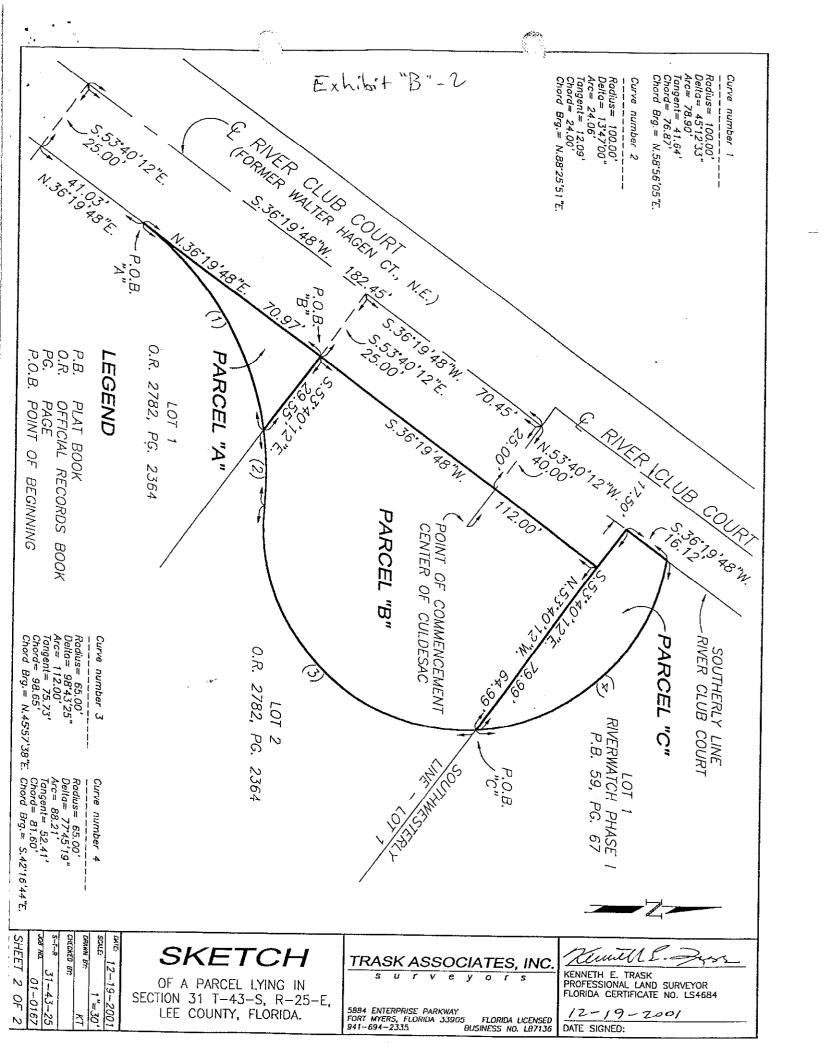


Exhibit "A"-3

941-694-2335 phone 941-694-2355 fax btrask@msn.com

#### surveyors

Florida Licensed Business No. LB7136

5884 Enterprise Parkway Fort Myers, FL 33905

DESCRIPTION OF A PARCEL LYING IN SECTION 31, T-43-S, R-25-E, LEE COUNTY, FLORIDA.

(PARCEL C - PART OF CULDESAC)

A TRACT OR PARCEL OF LAND SITUATED IN THE STATE OF FLORIDA, COUNTY OF LEE, LYING IN SECTION 31, TOWNSHIP 43 SOUTH, RANGE 25 EAST, BEING A PART OF WALTER HAGEN COURT, N.E. (NOW KNOWN AS RIVER CLUB COURT), AS SHOWN ON THE RECORD PLAT OF RIVERBEND EAST, PLAT BOOK 34, PAGE 13, LEE COUNTY PUBLIC RECORDS AND BEING FURTHER BOUNDED AND DESCRIBED AS FOLLOWS:

COMMENCING AT THE CENTER OF CULDESAC AT THE NORTHEASTERLY END OF SAID WALTER HAGEN COURT, N.E.; THENCE N.86°35'56"E. FOR 65.00 FEET TO THE CORNER OF LOT 1, RIVERWATCH PHASE I, PLAT BOOK 59, PAGE 68, SAID LEE COUNTY PUBLIC RECORDS, AT THE NORTHWESTERLY END OF THE SOUTHWESTERLY LINE OF SAID LOT 1; THENCE N.53°40'12"W. ALONG A PROLONGATION OF SAID SOUTHWESTERLY LINE OF LOT 1, FOR 79.99 FEET; THENCE N.36°19'48"E. ALONG A PROLONGATION OF THE SOUTHERLY LINE OF RIVER CLUB COURT, AS SHOWN ON THE RECORD PLAT OF SAID RIVERWATCH PHASE I, FOR 16.12 FEET TO THE WESTERLYMOST CORNER OF SAID LOT 1, BEING A POINT ON SAID CULDESAC, AND A CURVE TO THE RIGHT, HAVING: A RADIUS OF 65.00 FEET, A CENTRAL ANGLE OF 77°45'19", A CHORD BEARING OF S.42°16'44"E. AND A CHORD LENGTH OF 81.60 FEET; THENCE ALONG THE EASTERLY END OF SAID CULDESAC AND THE ARC OF SAID CURVE, AN ARC LENGTH OF 88.21 FEET TO THE POINT OF BEGINNING.

PARCEL CONTAINS 1447 SQUARE FEET OR 0.03 ACRES, MORE OR LESS.

BEARINGS ARE BASED ON THE CENTERLINE OF WALTER HAGEN COURT, N.E., AS BEARING S.36°19'48"W.

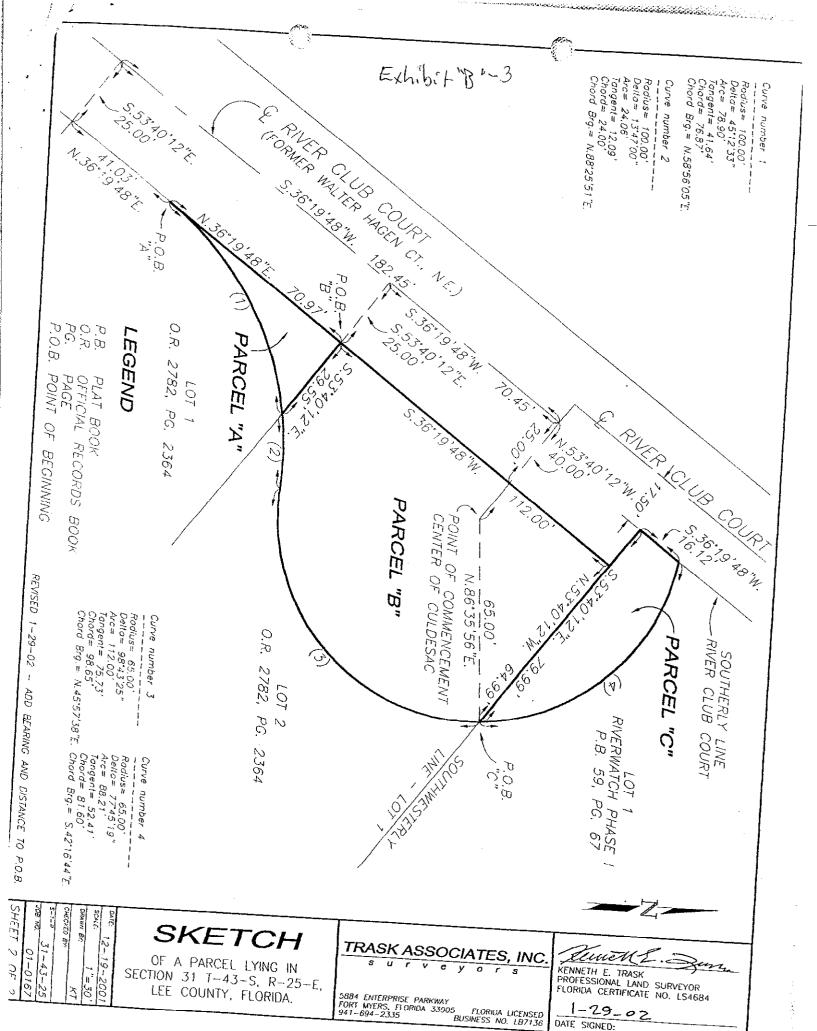
PARCEL SUBJECT TO ALL EASEMENTS, RIGHTS OF WAY AND RESTRICTIONS OF RECORD.

TRASK ASSOCIATES, INC.

JANUARY 29, 2001

KENNETH E. TRASK

PROFESSIONAL LAND SURVEYOR



## NOTICE OF RESOLUTION ADOPTION FOR PETITION TO VACATE

Case Number	: <u>VAC2001-00063</u>
TO WHOM IT MAY CONCE	RN:
Board of County Commission  The effect of this Re	ren that on the <u>12<sup>th</sup> day of March 2002 @ 5:00 p.m.</u> the ners of Lee County, Florida adopted Resolution No esolution is to vacate, abandon, close and discontinue the -of-way or portion of right-of-way legally described in the
Please Govern Yourself Acc	ordingly.
<b>`</b>	CHARLIE GREEN, CLERK
	Deputy Clerk Signature
	Please Print Name  APPROVED AS TO FORM

Please Print Name

County Attorney Signature

941-694-2335 phone 941-694-2355 fax ktrask@msn.com

### s urveyors

Florida Licensed Business No. LB7136

5884 Enterprise Parkway Fort Myers, FL 33905

DESCRIPTION OF A PARCEL LYING IN SECTION 31, T-43-S, R-25-E, LEE COUNTY, FLORIDA.

(PARCEL A - PART OF CULDESAC)

A TRACT OR PARCEL OF LAND SITUATED IN THE STATE OF FLORIDA, COUNTY OF LEE, LYING IN SECTION 31, TOWNSHIP 43 SOUTH, RANGE 25 EAST, BEING A PART OF WALTER HAGEN COURT, N.E., (NOW KNOWN AS RIVER CLUB COURT) AS SHOWN ON THE RECORD PLAT OF RIVERBEND EAST, PLAT BOCK 34, PAGE 13, LEE COUNTY PUBLIC RECORDS AND BEING FURTHER BOUNDED AND DESCRIBED AS FOLLOWS:

COMMENCING AT THE CENTER OF CULDESAC AT THE NORTHEASTERLY END OF SAID WALTER HAGEN COURT, N.E.; THENCE N.53°40'12"W., FOR 40.00 FEET TO THE CENTERLINE OF SAID WALTER HAGEN COURT; THENCE S.36°19'48"W. ALONG SAID CENTERLINE, FOR 182.45 FEET; THENCE S.53°40'12"E., FOR 25.00 FEET TO THE SOUTHEASTERLY LINE OF SAID WALTER HAGEN COURT; THENCE N.36°19'48"E. ALONG SAID SOUTHEASTERLY LINE, FOR 41.03 FEET TO THE POINT OF BEGINNING; THENCE CONTINUE N.36°19'48"E., ALONG A PROLONGATION OF SAID SOUTHEASTERLY LINE, FOR 70.97 FEET; THENCE S.53°40'12"E., FOR 29.55 FEET TO SAID SOUTHEASTERLY LINE, BEING A POINT ON A CURVE TO THE LEFT, HAVING: A RADIUS OF 100.00 FEET, A CENTRAL ANGLE OF 45°12'33", A CHORD BEARING OF S.58°56'05"W. AND A CHORD LENGTH OF 76.87 FEET; THENCE ALONG SAID SOUTHEASTERLY LINE AND THE ARC OF SAID CURVE, AN ARC LENGTH OF 78.90 FEET TO THE POINT OF BEGINNING.

PARCEL CONTAINS 1445 SQUARE FEET OR 0.03 ACRES, MORE OR LESS.

BEARINGS ARE BASED ON THE CENTERLINE OF WALTER HAGEN COURT, N.E., AS BEARING S.36°19'48"W.

PARCEL SUBJECT TO ALL EASEMENTS, RIGHTS OF WAY AND RESTRICTIONS OF RECORD.

TRASK ASSOCIATES, INC.

Lewell F. Dans

**DECEMBER 19, 2001** 

KENNETH E. TRASK

PROFESSIONAL LAND SURVEYOR

941-694-2335 phone 941-694-2355 fax ktrask@msn.com

#### s urveyors

Florida Licensed Business No. LB7136

5884 Enterprise Parkway Fort Myers, FL 33905

DESCRIPTION OF A PARCEL LYING IN SECTION 31, T-43-S, R-25-E, LEE COUNTY, FLORIDA.

(PARCEL B - PART OF CULDESAC)

A TRACT OR PARCEL OF LAND SITUATED IN THE STATE OF FLORIDA, COUNTY OF LEE, LYING IN SECTION 31, TOWNSHIP 43 SOUTH, RANGE 25 EAST, BEING A PART OF WALTER HAGEN COURT, N.E. (NOW KNOWN AS RIVER CLUB COURT), AS SHOWN ON THE RECORD PLAT OF RIVERBEND EAST, PLAT BOOK 34, PAGE 13, LEE COUNTY PUBLIC RECORDS AND BEING FURTHER BOUNDED AND DESCRIBED AS FOLLOWS:

COMMENCING AT THE CENTER OF CULDESAC AT THE NORTHEASTERLY END OF SAID WALTER HAGEN COURT, N.E.; THENCE N.53°40'12"W., FOR 40.00 FEET TO THE CENTERLINE OF SAID WALTER HAGEN COURT; THENCE S.36°19'48"W. ALONG SAID CENTERLINE, FOR 70.45 FEET; THENCE S.53°40'12"E., FOR 25.00 FEET TO THE POINT OF BEGINNING; THENCE CONTINUE S.53°40'12"E., FOR 29.55 FEET TO THE SOUTHEASTERLY LINE OF SAID WALTER HAGEN COURT, BEING A POINT ON A CURVE TO THE RIGHT, HAVING: A RADIUS OF 100.00 FEET, A CENTRAL ANGLE OF 13°47'00", A CHORD BEARING OF N.88°25'51"E. AND A CHORD LENGTH OF 24,00 FEET; THENCE ALONG SAID SOUTHEASTERLY LINE AND THE ARC OF SAID CURVE. AN ARC LENGTH OF 24.06 FEET TO THE POINT OF REVERSE CURVATURE OF A CURVE TO THE LEFT, HAVING: A RADIUS OF 65.00 FEET, A CENTRAL ANGLE OF 98°43'25", A CHORD BEARING OF N.45°57'38"E. AND A CHORD LENGTH OF 98.65 FEET; THENCE ALONG SAID SOUTHEASTERLY LINE AND THE ARC OF SAID CURVE, AN ARC LENGTH OF 112.00 FEET TO THE END OF SAID CURVE AND TO A SOUTHWESTERLY CORNER OF LOT 1. RIVERWATCH PHASE I, PLAT BOOK 59, PAGE 68, SAID LEE COUNTY PUBLIC RECORDS; THENCE N.53°40'12"W. ALONG A NORTHWESTERLY PROLONGATION OF SOUTHWESTERLY LINE OF SAID LOT 1, FOR 64.99 FEET; THENCE S.36°19'48"W., PARALLEL WITH AND 25.00 FEET SOUTHEASTERLY OF (AS MEASURED ON A PERPENDICULAR) SAID CENTERLINE OF WALTER HAGEN COURT, FOR 112.00 FEET TO THE POINT OF BEGINNING.

PARCEL CONTAINS 7634 SQUARE FEET OR 0.18 ACRES, MORE OR LESS.

BEARINGS ARE BASED ON THE CENTERLINE OF WALTER HAGEN COURT, N.E., AS BEARING S.36°19'48"W.

PARCEL SUBJECT TO ALL EASEMENTS. RIGHTS OF WAY AND RESTRICTIONS OF RECORD.

TRASK ASSOCIATES, INC.

**DECEMBER 19, 2001** 

KENNETH E. TRASK

PROFESSIONAL LAND SURVEYOR

Exhibit "A"

941-694-2335 phone 941-694-2355 fax ktrask@msn.com

#### surveyors

Florida Licensed Business No. LB7136

5884 Enterprise Parkway Fort Myers, FL 33905

DESCRIPTION OF A PARCEL LYING IN SECTION 31, T-43-S, R-25-E, LEE COUNTY, FLORIDA.

(PARCEL C - PART OF CULDESAC)

A TRACT OR PARCEL OF LAND SITUATED IN THE STATE OF FLORIDA, COUNTY OF LEE, LYING IN SECTION 31, TOWNSHIP 43 SOUTH, RANGE 25 EAST, BEING A PART OF WALTER HAGEN COURT, N.E. (NOW KNOWN AS RIVER CLUB COURT), AS SHOWN ON THE RECORD PLAT OF RIVERBEND EAST, PLAT BOOK 34, PAGE 13, LEE COUNTY PUBLIC RECORDS AND BEING FURTHER BOUNDED AND DESCRIBED AS FOLLOWS:

COMMENCING AT THE CENTER OF CULDESAC AT THE NORTHEASTERLY END OF SAID WALTER HAGEN COURT, N.E.; THENCE N.86°35'56"E. FOR 65.00 FEET TO THE CORNER OF LOT 1, RIVERWATCH PHASE I, PLAT BOOK 59, PAGE 68, SAID LEE COUNTY PUBLIC RECORDS, AT THE NORTHWESTERLY END OF THE SOUTHWESTERLY LINE OF SAID LOT 1; THENCE N.53°40'12"W. ALONG A PROLONGATION OF SAID SOUTHWESTERLY LINE OF LOT 1, FOR 79.99 FEET; THENCE N.36°19'48"E. ALONG A PROLONGATION OF THE SOUTHERLY LINE OF RIVER CLUB COURT, AS SHOWN ON THE RECORD PLAT OF SAID RIVERWATCH PHASE I, FOR 16.12 FEET TO THE WESTERLYMOST CORNER OF SAID LOT 1, BEING A POINT ON SAID CULDESAC, AND A CURVE TO THE RIGHT, HAVING: A RADIUS OF 65.00 FEET, A CENTRAL ANGLE OF 77°45'19", A CHORD BEARING OF S.42°16'44"E. AND A CHORD LENGTH OF 81.60 FEET; THENCE ALONG THE EASTERLY END OF SAID CULDESAC AND THE ARC OF SAID CURVE, AN ARC LENGTH OF 88.21 FEET TO THE POINT OF BEGINNING.

PARCEL CONTAINS 1447 SQUARE FEET OR 0.03 ACRES, MORE OR LESS.

BEARINGS ARE BASED ON THE CENTERLINE OF WALTER HAGEN COURT, N.E., AS BEARING S.36°19'48"W.

PARCEL SUBJECT TO ALL EASEMENTS, RIGHTS OF WAY AND RESTRICTIONS OF RECORD.

TRASK ASSOCIATES, INC.

**JANUARY 29, 2001** 

KENNETH E. TRASK

mitt L.

PROFESSIONAL LAND SURVEYOR