Page 1 of 4 Issue Date: February 11, 2019 Effective Date: June 25, 2019 Case No.: 19-04-0850P LOMR-APP



Federal Emergency Management Agency

Washington, D.C. 20472

LETTER OF MAP REVISION DETERMINATION DOCUMENT

COMMUNITY AND REVISION INFORMATION			PROJECT DESCRIPTION	BASIS OF REQUEST		
COMMUNITY	Lee County Florida (Unincorporated Areas)		NO PROJECT	FLOODWAY HYDRAULIC ANALYSIS UPDATED TOPOGRAPHIC DATA		
	COMMUNITY NO.: 125124					
IDENTIFIER	Talon Floodway LOMR		APPROXIMATE LATITUDE AND LONGITUDE: 26.735, -81.747 SOURCE: Precision Mapping Streets DATUM: NAD 83			
ANNOTATED MAPPING ENCLOSURE			ANNOTATED STUDY ENCLOSURES			
TYPE: FIRM*	NO.: 12071C0301F	DATE: August 28, 2008	DATE OF EFFECTIVE FLOOD INSURANCE STUDY: December 7, 2018 PROFILE: 88P FLOODWAY DATA TABLE: 11			

Enclosures reflect changes to flooding sources affected by this revision.

FLOODING SOURCE AND REVISED REACH

Trout Creek/Curry Lake Canal - from approximately 20 feet upstream of Owl Creek Drive to approximately 9,080 feet downstream of Owl Creek Drive

SUMMARY OF REVISIONS									
Flooding Source	Effective Flooding	Revised Flooding	Increases	Decreases					
Trout Creek/Curry Lake Canal	Zone AE	Zone AE	YES	YES					
	Zone X (shaded)	Zone X (shaded)	YES	YES					
	BFEs*	BFEs	YES	YES					
	Floodway	Floodway	YES	YES					
* RFFs - Rase Flood Flevations									

DETERMINATION

This document provides the determination from the Department of Homeland Security's Federal Emergency Management Agency (FEMA) regarding a request for a Letter of Map Revision (LOMR) for the area described above. Using the information submitted, we have determined that a revision to the flood hazards depicted in the Flood Insurance Study (FIS) report and National Flood Insurance Program (NFIP) map is warranted. This document revises the effective NFIP map, as indicated in the attached documentation. Please use the enclosed annotated map panels revised by this LOMR for floodplain management purposes and for all flood insurance policies and renewals in your community.

This determination is based on the flood data presently available. The enclosed documents provide additional information regarding this determination. If you have any questions about this document, please contact the FEMA Map Information eXchange toll free at 1-877-336-2627 (1-877-FEMA MAP) or by letter addressed to the LOMC Clearinghouse, 3601 Eisenhower Avenue, Suite 500, Alexandria, VA 22304-6426. Additional Information about the NFIP is available on our website at https://www.fema.gov/national-flood-insurance-program.

Patrick "Rick" F. Sacbibit, P.E., Director Engineering and Services Branch Federal Insurance and Mitigation Administration

19-04-0850P 102-I-A-C

^{*} FIRM - Flood Insurance Rate Map

Page 2 of 4 | Issue Date: February 11, 2019 | Effective Date: June 25, 2019 | Case No.: 19-04-0850P | LOMR-APP



Federal Emergency Management Agency

Washington, D.C. 20472

LETTER OF MAP REVISION DETERMINATION DOCUMENT (CONTINUED)

COMMUNITY INFORMATION

APPLICABLE NFIP REGULATIONS/COMMUNITY OBLIGATION

We have made this determination pursuant to Section 206 of the Flood Disaster Protection Act of 1973 (P.L. 93-234) and in accordance with the National Flood Insurance Act of 1968, as amended (Title XIII of the Housing and Urban Development Act of 1968, P.L. 90-448), 42 U.S.C. 4001-4128, and 44 CFR Part 65. Pursuant to Section 1361 of the National Flood Insurance Act of 1968, as amended, communities participating in the NFIP are required to adopt and enforce floodplain management regulations that meet or exceed NFIP criteria. These criteria, including adoption of the FIS report and FIRM, and the modifications made by this LOMR, are the minimum requirements for continued NFIP participation and do not supersede more stringent State/Commonwealth or local requirements to which the regulations apply.

We provide the floodway designation to your community as a tool to regulate floodplain development. Therefore, the floodway revision we have described in this letter, while acceptable to us, must also be acceptable to your community and adopted by appropriate community action, as specified in Paragraph 60.3(d) of the NFIP regulations.

COMMUNITY REMINDERS

We based this determination on the 1-percent-annual-chance flood discharges computed in the FIS for your community without considering subsequent changes in watershed characteristics that could increase flood discharges. Future development of projects upstream could cause increased flood discharges, which could cause increased flood hazards. A comprehensive restudy of your community's flood hazards would consider the cumulative effects of development on flood discharges subsequent to the publication of the FIS report for your community and could, therefore, establish greater flood hazards in this area.

Your community must regulate all proposed floodplain development and ensure that permits required by Federal and/or State/Commonwealth law have been obtained. State/Commonwealth or community officials, based on knowledge of local conditions and in the interest of safety, may set higher standards for construction or may limit development in floodplain areas. If your State/Commonwealth or community has adopted more restrictive or comprehensive floodplain management criteria, those criteria take precedence over the minimum NFIP requirements.

We will not print and distribute this LOMR to primary users, such as local insurance agents or mortgage lenders; instead, the community will serve as a repository for the new data. We encourage you to disseminate the information in this LOMR by preparing a news release for publication in your community's newspaper that describes the revision and explains how your community will provide the data and help interpret the NFIP maps. In that way, interested persons, such as property owners, insurance agents, and mortgage lenders, can benefit from the information.

This determination is based on the flood data presently available. The enclosed documents provide additional information regarding this determination. If you have any questions about this document, please contact the FEMA Map Information eXchange toll free at 1-877-336-2627 (1-877-FEMA MAP) or by letter addressed to the LOMC Clearinghouse, 3601 Eisenhower Avenue, Suite 500, Alexandria, VA 22304-6426. Additional Information about the NFIP is available on our website at https://www.fema.gov/national-flood-insurance-program.

Patrick "Rick" F. Sacbibit, P.E., Branch Chief Engineering and Services Branch

Federal Insurance and Mitigation Administration 19-04-0850P

102-I-A-

Page 3 of 4 Issue Date: February 11, 2019 Effective Date: June 25, 2019 Case No.: 19-04-0850P LOMR-APP



Federal Emergency Management Agency

Washington, D.C. 20472

LETTER OF MAP REVISION DETERMINATION DOCUMENT (CONTINUED)

We have designated a Consultation Coordination Officer (CCO) to assist your community. The CCO will be the primary liaison between your community and FEMA. For information regarding your CCO, please contact:

Mr. Jesse Munoz Director, Mitigation Division Federal Emergency Management Agency, Region IV Koger Center - Rutgers Building, 3003 Chamblee Tucker Road Atlanta, GA 30341 (770)-220-5406

STATUS OF THE COMMUNITY NFIP MAPS

We will not physically revise and republish the FIRM and FIS report for your community to reflect the modifications made by this LOMR at this time. When changes to the previously cited FIRM panel and FIS report warrant physical revision and republication in the future, we will incorporate the modifications made by this LOMR at that time.

This determination is based on the flood data presently available. The enclosed documents provide additional information regarding this determination. If you have any questions about this document, please contact the FEMA Map Information eXchange toll free at 1-877-336-2627 (1-877-FEMA MAP) or by letter addressed to the LOMC Clearinghouse, 3601 Eisenhower Avenue, Suite 500, Alexandria, VA 22304-6426. Additional Information about the NFIP is available on our website at https://www.fema.gov/national-flood-insurance-program.

Patrick "Rick" F. Sacbibit, P.E., Branch Chief Engineering and Services Branch Federal Insurance and Mitigation Administration

19-04-0850P 102-I-A-C

Page 4 of 4 | Issue Date: February 11, 2019 | Effective Date: June 25, 2019 | Case No.: 19-04-0850P | LOMR-APP



Federal Emergency Management Agency

Washington, D.C. 20472

LETTER OF MAP REVISION DETERMINATION DOCUMENT (CONTINUED)

PUBLIC NOTIFICATION OF REVISION

A notice of changes will be published in the *Federal Register*. This information also will be published in your local newspaper on or about the dates listed below, and through FEMA's Flood Hazard Mapping website at https://www.floodmaps.fema.gov/fhm/bfe_status/bfe_main.asp

LOCAL NEWSPAPER Name: The Fort Myers News-Press

Dates: February 18, 2019 and February 25, 2019

Within 90 days of the second publication in the local newspaper, any interested party may request that we reconsider this determination. Any request for reconsideration must be based on scientific or technical data. Therefore, this letter will be effective only after the 90-day appeal period has elapsed and we have resolved any appeals that we receive during this appeal period. Until this LOMR is effective, the revised flood hazard determination presented in this LOMR may be changed.

This determination is based on the flood data presently available. The enclosed documents provide additional information regarding this determination. If you have any questions about this document, please contact the FEMA Map Information eXchange toll free at 1-877-336-2627 (1-877-FEMA MAP) or by letter addressed to the LOMC Clearinghouse, 3601 Eisenhower Avenue, Suite 500, Alexandria, VA 22304-6426. Additional Information about the NFIP is available on our website at https://www.fema.gov/national-flood-insurance-program.

Patrick "Rick" F. Sacbibit, P.E., Branch Chief Engineering and Services Branch Federal Insurance and Mitigation Administration

FLOODING SOURCE		FLOODWAY			BASE FLOOD WATER SURFACE ELEVATION (FEET NAVD)			
CROSS SECTION DISTANCE ¹		WIDTH (FEET)	SECTION AREA (SQUARE FEET)	MEAN VELOCITY (FEET PER SECOND)	REGULATORY	WITHOUT FLOODWAY	WITH FLOODWAY	INCREASE
TROUT CREEK/CURRY LAKE CANAL								
Α	2,950	613	800	4.0	6.8 ²	5.3 ³	5.9	0.6
B	5,346	1, 573	741	2.2	6.8 ²	5.9 ³	6.8	0.9
С	6, 718	2,324	349	3.3	6.8 ²	6.3 ³	7.2	0.9
D	9, 344	1,202	461	1.5	6.8°	6.7 ³	7.6	0.9
E	10,800	860	752	3.8	9.3	9.3	9.5	0.2
F	15,216	1,191	4,019	1.1	11.7	11.7	12.7	1.0
G	16,366	654	2,445	1.8	12.9	12.9	13.8	0.9
Н	18,151	1,038	3,137	1.1	14.4	14.4	15.3	0.9
1	19,824	838	2,072	1.7	17.4	17.4	18.4	1.0
J	20,924	1,633	4,578	0.8	18.6	18.6	19.5	0.9
К	22,091	1,876	4,861	0.7	19.3	19.3	20.2	0.9
L	23,934	1,531	3,421	1.0	21.2	21.2	22.2	1.0
Revised Data								

¹Feet above mouth.

TABLE

FEDERAL EMERGENCY MANAGEMENT AGENCY

LEE COUNTY, FL AND INCORPORATED AREAS FLOODWAY DATA REFLECT LOMR

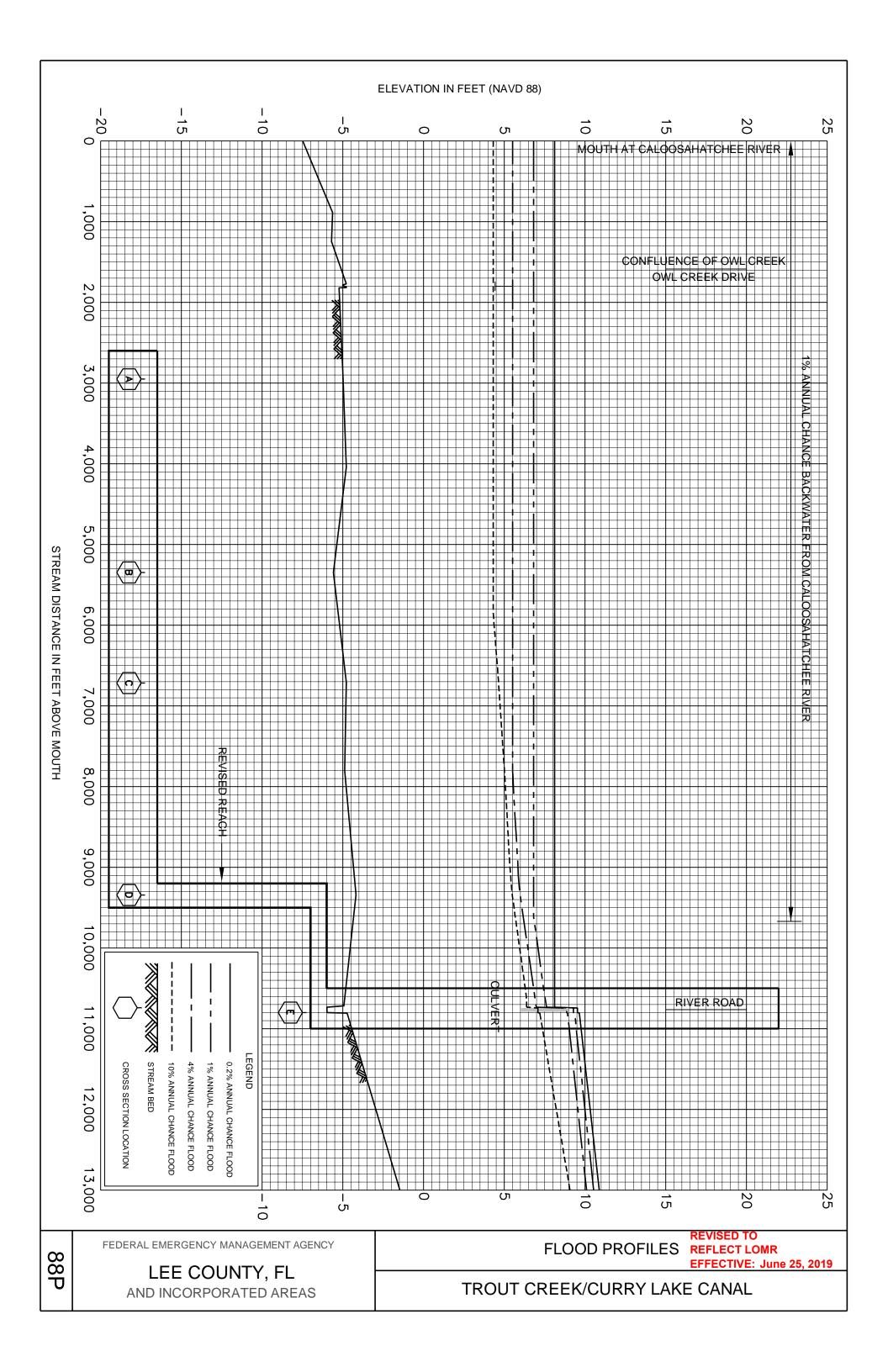
REVISED TO

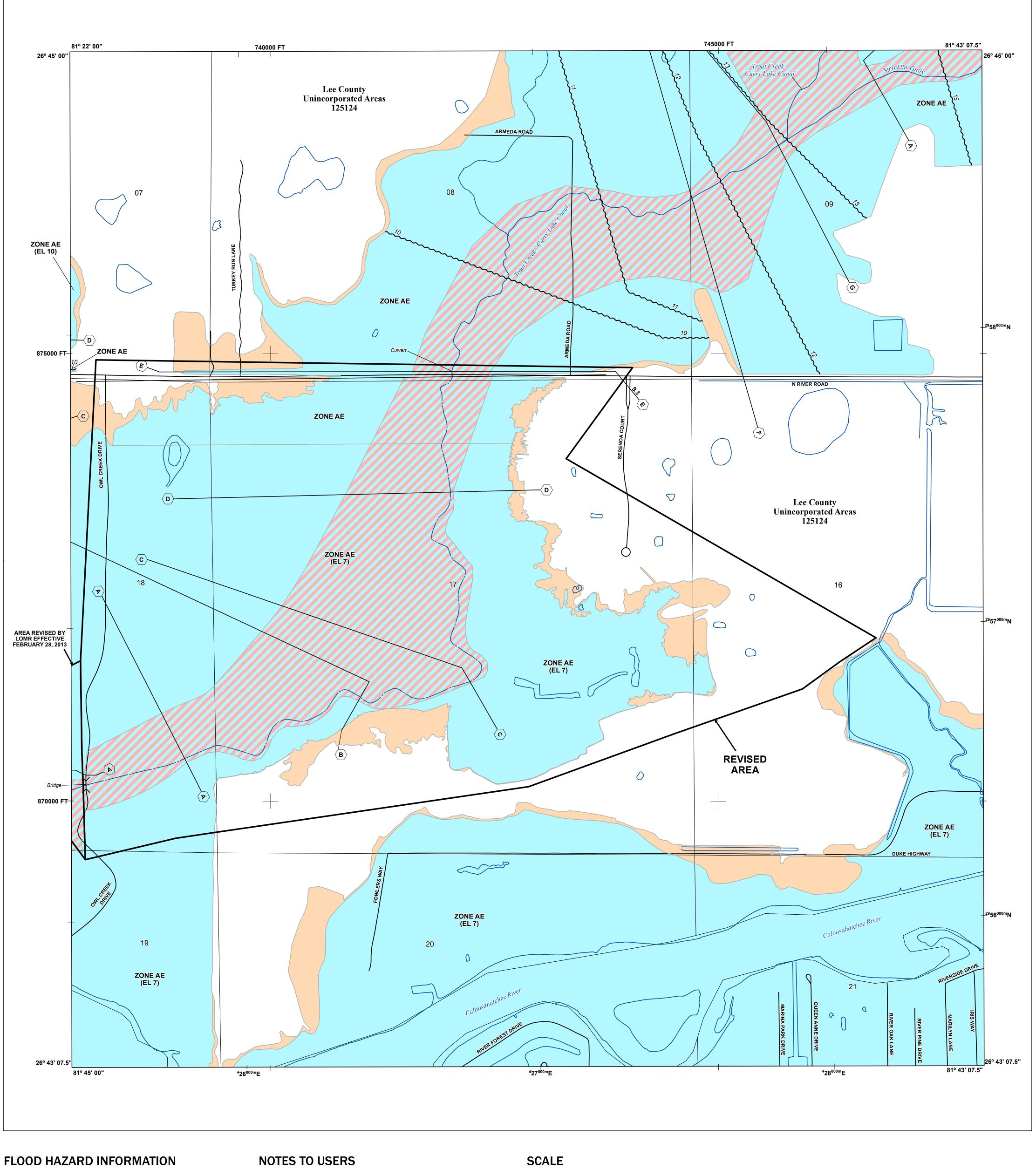
EFFECTIVE: June 25, 2019

TROUT CREEK/CURRY LAKE CANAL

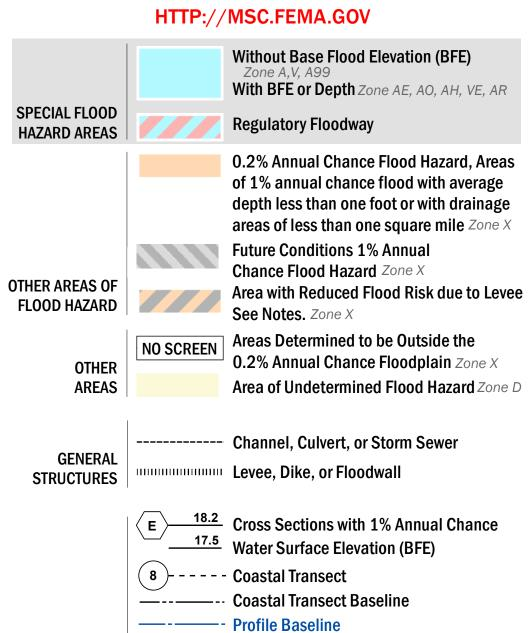
²Elevation computed without consideration of wave effects.

³Elevation computed without consideration of backwater effects from Caloosahatchee River.





SEE FIS REPORT FOR ZONE DESCRIPTIONS AND INDEX MAP THE INFORMATION DEPICTED ON THIS MAP AND SUPPORTING DOCUMENTATION ARE ALSO AVAILABLE IN DIGITAL FORMAT AT



Hydrographic Feature

Jurisdiction Boundary

----- 513 ---- Base Flood Elevation Line (BFE)

Limit of Study

OTHER

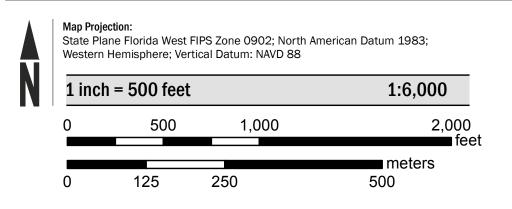
FEATURES

For information and questions about this Flood Insurance Rate Map (FIRM), available products associated with this FIRM, including historic versions, the current map date for each FIRM panel, how to order products, or the National Flood Insurance Program (NFIP) in general, please call the FEMA Map Information eXchange at 1-877-FEMA-MAP (1-877-336-2627) or visit the FEMA Flood Map Service Center website at http://msc.fema.gov. Available products may include previously issued Letters of Map Change, a Flood Insurance Study Report, and/or digital versions of this map. Many of these products can be ordered or obtained directly from the website.

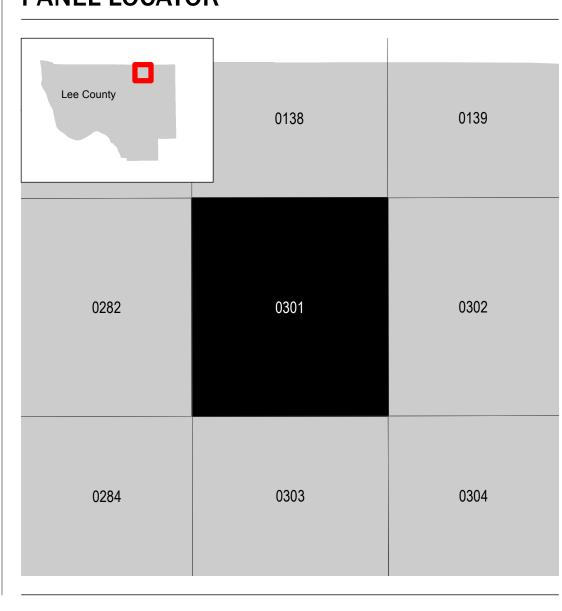
Communities annexing land on adjacent FIRM panels must obtain a current copy of the adjacent panel as well as the current FIRM Index. These may be ordered directly from the Flood Map Service Center at the number listed

For community and countywide map dates refer to the Flood Insurance Study report for this jurisdiction. To determine if flood insurance is available in the community, contact your Insurance agent or call the National Flood Insurance Program at 1-800-638-6620.

Base map information shown on this FIRM was provided in digital format by the Lee County GIS Department. The Road centerline information was constructed based on orthophotography produced at a scale of 1"=100' from aerial imagery flown in 1998 and updated using orthophotography dated 2002 and 2005. The surface water features were also constucted based on orthophotography produced at a scale of 1"=100' from aerial imagery flown in 1998.



PANEL LOCATOR



NATIONAL FLOOD INSURANCE PROGRAM FLOOD INSURANCE RATE MAP

LEE COUNTY, FLORIDA and Incorporated Areas PANEL 301 OF 685



0301

PANEL SUFFIX

Panel Contains:

Flood Insurance Program

National

SZONEX

COMMUNITY NUMBER LEE COUNTY 125124

REVISED TO REFLECT LOMR EFFECTIVE: June 25, 2019

> **VERSION NUMBER** 2.1.3.0 **MAP NUMBER** 12071C0301F **EFFECTIVE DATE**

AUGUST 28, 2008