Lee County Board Of County Commissioners Agenda Item Summary

Blue Sheet No. 20070099

1. ACTION REQUESTED/PURPOSE: Approve the Amended Resolution of Necessity for the acquisition and condemnation of parcels required for the Summerlin Road Six-Laning (Cypress Lake Drive to Boy Scout Drive), Project No. 6007.

2. WHAT ACTION ACCOMPLISHES: Allows the County to proceed with condemnation, if necessary, so these parcels can be acquired for the Summerlin Road Six-Laning Project.

3. MANAGEMENT RECOMMENDATION: Approve

| 4. Departmental Category: | 12 | AIZA | 1 | 5. Meeting | Date: FEB 0 6 2007 |
|---------------------------|------------|---------------------|---------------|-----------------|---------------------------------|
| 6. Agenda: | 7. Require | ment/Purpose: (spec | ify) | 8. Request Init | tiated: |
| Consent | X | Statute | 73,74,125,127 | Commissioner | |
| X Administrative | | Ordinance | | Department | County Attorney |
| Appeals | | Admin. <u>Code</u> | | Division | Litigation |
| Public | X | Other Resolution | 05-12-04 | By: J | ohn J. Renner |
| Walk-On | | Blue Sheet | 20051666 | | Chief Assistant County Attorney |

9. Background:

The Summerlin Road Six-Laning Project No. 6007 provides for construction of overpass intersection improvements at College Parkway, and widening the segment of Summerlin Road from Cypress Lake Drive to Boy Scout Drive, in Fort Myers, to a six-lane roadway, with sidewalks, bike paths, stormwater drainage, and utilities.

The original Resolution is being amended to reflect a change in the legal description for Parcel 216-A, and to amend the legal description and interest rights to be condemned in Parcels 216-B and 217-A, and to amend the interest rights to be condemned in Parcels 203, 304, 305, and 306.

Approval of the Amended Resolution of Necessity is required should condemnation proceedings be necessary for the acquisition of the parcels required for this project.

Attachment: Amended Resolution of Necessity

| 10. Review | 10. Review for Scheduling: | | | | | | | | |
|------------------------|-------------------------------|--------------------|--------------------|--------------------|------------------|--|----------|---------------------|------------------------------------|
| Department Director | Purchasing or Contracts | Human Resources | Other Co, Lapor | County Attorney | | Budget | Services | | County Manager/P.W. Director |
| | | | K | Them | Analyst PK123 | Risk N.K. 23 | Grants | 123 07 | Man |
| 11. Comn | nission Actio | n: | ' ' | | | ¥ | , . | | |
| | Approved | | [æ. | KALK . | REC | CEIVED BY | mp | Rec. by Co | anasamoong |
| | Deferred | | 1 1000 1 70 | WIDED T | COL | JNTY ADMIN: | | Date: 19 | 67 |
| | Denied | | | Tation. | | 9:45 | | | |
| | Other | | | CHOT | 2 | Construction of the local division of the lo | | Time: | m |
| | | | | | | UNTY ADMIN | | Forwarded | To. |
| S:\POOL\Summe | erlinRd#6007\BS- | Rsn of Nec2-Am | ended.doc (1-18- | -2007) TLM | $-\pi$ | 4.3 | 0 | <u>s Forwardeo.</u> | |
| | | | | | 1/2 | 3 to F | R | | |

RESOLUTION OF NECESSITY OF THE BOARD OF COUNTY COMMISSIONERS OF LEE COUNTY, FLORIDA

WHEREAS, The Board of County Commissioners of Lee County, Florida, has adopted Resolution of Necessity 05-12-04 authorizing the exercise of the power of eminent domain to acquire the necessary property interests to construct the Summerlin Road Six-Laning Project No. 6007, and it is necessary to acquire the subject property for this purpose, and

WHEREAS, after consideration of the availability of alternative routes, the costs of the project, environmental factors, long range area planning, and safety concerns, The Board of County Commissioners of Lee County, Florida, desires to exercise its right to condemn property for public use or purpose, and that the property to be condemned is necessary for that use.

NOW, THEREFORE, BE IT RESOLVED BY THE BOARD OF COUNTY COMMISSIONERS OF LEE COUNTY FLORIDA, that:

Lee County Resolution of Necessity 05-12-04 is amended to reflect the change in the legal description for Parcel 216-A, to amend the legal description and interest rights to be condemned for Parcels 216-B and 217-A, and to amend the interest rights to be condemned for Parcels 203, 304, 305, and 306, to reflect as follows:

Drainage Easement Interest – Parcel 203 Slope Easement Interest – Parcels 216-B and 217-A Slope, Sign, and Street Light Easement Interest – Parcels 304 and 305 Sign and Street Light Easement Interest – Parcel 306

SECTION ONE: USE, NECESSITY AND DESCRIPTION OF PROPERTY

The Board of County Commissioners finds that the fee simple rights to property described in the attached Exhibit "D", drainage easement interest in property described in Exhibit "E", slope easement interest in property described in Exhibit "F", slope, sign, and street light easement interest in property described in Exhibit "G", and sign and street light easement interest in property described in Exhibit "H" are necessary for the Summerlin Road Six-Laning Project, and are being acquired for the following specific public use or purpose:

To improve traffic flow and transportation safety by providing right-of-way for an increased traffic flow for public as well as private vehicles, and improvement of evacuation routes. Provides for overpass intersection improvements at College Parkway, and widening this segment of Summerlin Road (designated a controlled access road per Resolution No. 93-11-112, as amended), to a six-lane roadway with sidewalk, bike path, stormwater drainage, and utilities. Exhibit "D" consists of Parcel 216-A, Exhibit "E" consists of Parcel 203, Exhibit "F" consists of Parcels 216-B and 217-A, Exhibit "G" consists of Parcels 304 and 305, and Exhibit "H" consists of Parcel 306.

SECTION TWO: AUTHORITY AND ESTATE

By virtue of the authority granted to the Board of County Commissioners of Lee County by Chapters 73, 74, 125 and 127, Florida Statutes, and all other statutory or common law which grant to the Board of County Commissioners the power to institute and proceed with acquiring property under the exercise of the power of eminent domain, the Board of County Commissioners hereby authorizes and directs the County Attorney's Office to commence and prosecute any and all proceedings necessary to acquire the fee simple interest in the property described in Exhibit "D", drainage easement interest in the property described in Exhibit "E", slope easement interest in the properties described in Exhibit "F", slope, sign, and street light easement interest in the property described in Exhibit "H" for the above described public use or purpose.

Resolution of Necessity Page 3 of 3

| The foregoing Resolution was offered by Commissioner | , who moved |
|---|----------------------|
| its adoption. The motion was seconded by Commissioner | , and upon being put |
| to a vote was as follows: | |

| Robert P. Janes | |
|-----------------|--|
| Brian Bigelow | |
| Ray Judah | |
| Tammara A. Hall | |
| Franklin Mann | |
| | |

DULY PASSED AND ADOPTED this _____ day of _____, 2007.

ATTEST: CHARLIE GREEN, CLERK LEE COUNTY, FLORIDA, BY ITS BOARD OF COUNTY COMMISSIONERS

By:_____

Deputy Clerk

Chairman

APPROVED AS TO FORM:

Office of County Attorney

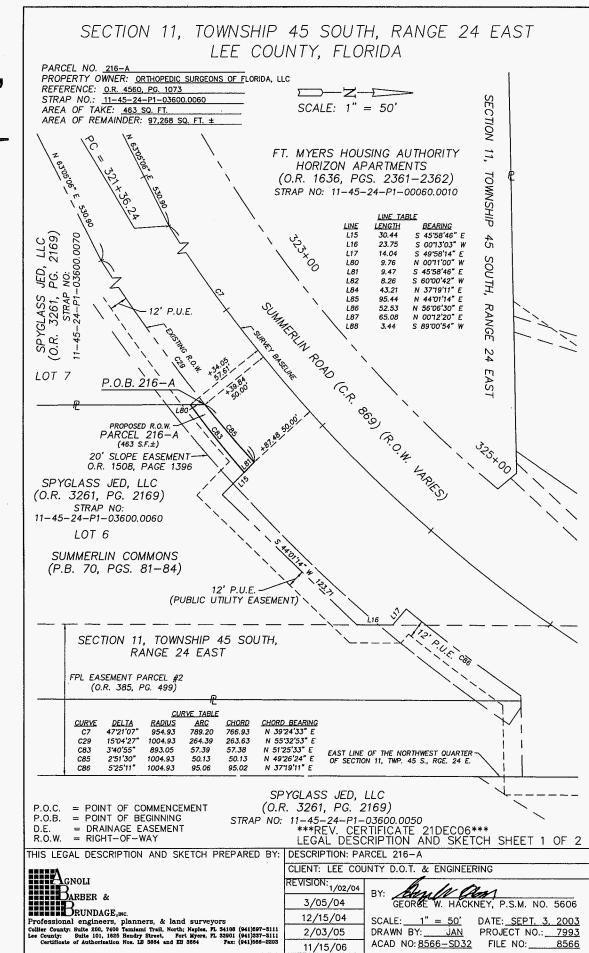


Exhibit "D" Page _____ of ____

| _ | |
|--------------------|---|
| | |
| | SECTION 11, TOWNSHIP 45 SOUTH, RANGE 24 EAST |
| Exhibit "D" | LEE COUNTY, FLORIDA |
| | |
| 2 2 2 | |
| Page <u>2_of 2</u> | |
| | |
| | LECAL DESCRIPTION OF RARCEL 216 A |
| | LEGAL DESCRIPTION OF PARCEL 216–A |
| | ALL THAT PART OF LOT 6, SUMMERLIN COMMONS, ACCORDING TO THE PLAT THEREOF AND AS RECORDED IN PLAT BOOK 70, PAGES 81 THROUGH 84, |
| | PUBLIC RECORDS OF LEE COUNTY, FLORIDA BEING MORE PARTICULARLY |
| | DESCRIBED AS FOLLOWS; |
| | BEGINNING AT THE NORTHWESTERLY CORNER OF THE AFOREMENTIONED LOT 6 SAID CORNER ALSO LYING ON THE SOUTHERLY RIGHT OF WAY LINE OF |
| | SUMMERLIN ROAD (C.R. 869) (R.O.W. VARIES) AND ALSO BEING THE BEGINNING |
| | OF A CURVE CONCAVE NORTHWESTERLY WHOSE RADIUS BEARS NORTH 39'07'51" WEST A DISTANCE OF 1004.93 FEET; |
| | THENCE NORTHEASTERLY ALONG THE ARC OF SAID CURVE AND ALONG SAID RIGHT OF WAY LINE AND ALONG THE NORTHERLY LINE OF SAID LOT 6 |
| | THROUGH A CENTRAL ANGLE OF 2'51'30" AN ARC DISTANCE OF 50.13 FEET; |
| | THENCE ALONG SAID SOUTHERLY RIGHT OF WAY LINE AND ALONG THE NORTHERLY LINE OF SAID LOT 6 SOUTH 45'58'46" EAST A DISTANCE OF 9.47 |
| | FEET TO THE BEGINNING OF A NON-TANGENT CURVE CONCAVE |
| | NORTHWESTERLY AND WHOSE RADIUS BEARS NORTH 40°24'55" WEST A DISTANCE OF 893.05 FEET; |
| | THENCE SOUTHWESTERLY ALONG THE ARC OF SAID NON-TANGENT CURVE |
| | THROUGH A CENTRAL ANGLE OF 03'40'55" AN ARC DISTANCE OF 57.39 FEET TO AN INTERSECTION WITH THE WESTERLY LINE OF THE AFOREMENTIONED LOT |
| | 6; THENCE NORTH 0"11'00" WEST ALONG THE WESTERLY LINE OF SAID LOT 6 A |
| | DISTANCE OF 9.76 FEET TO THE NORTHWEST CORNER OF SAID LOT 6 AND THE |
| | POINT OF BEGINNING OF THE PARCEL HEREIN DESCRIBED; |
| | CONTAINING 463 SQUARE FEET OF LAND MORE OR LESS; |
| | |
| | |
| | |
| | |
| | |
| | |
| | |
| | |
| | |
| | |
| | |
| | |
| | |
| | |
| | |
| | |
| | |
| | |
| | |
| | |
| | |
| | |
| | |
| | LEGAL DESCRIPTION AND SKETCH SHEET 2 OF 2 |
| | THIS LEGAL DESCRIPTION AND SKETCH PREPARED BY: DESCRIPTION: PARCEL 216-A |
| | CLIENT: LEE COUNTY D.O.T. & ENGINEERING |
| | CLIENT: LEE COUNTY D.O.T. & ENGINEERING REVISION: 1/02/04 BY: |
| | ARBER & |
| | Professional engineers, planners, & land surveyors 12/15/04 SCALF: N.T.S. DATE: SEPT. 3, 2003 |
| | Collier County: Suite 200, 7400 Teminami Trail, North; Nepler, 71, 34109 (941)597-3111 2/03/05 DRAWN BY: JAN PROJECT NO.: 7993 |
| | Certificate of Authorization Non. 18 3864 and EB 3864 Fax: (941)566-2203 11/15/06 ACAD NO: 8566-SD32 FILE NO: 8566 |

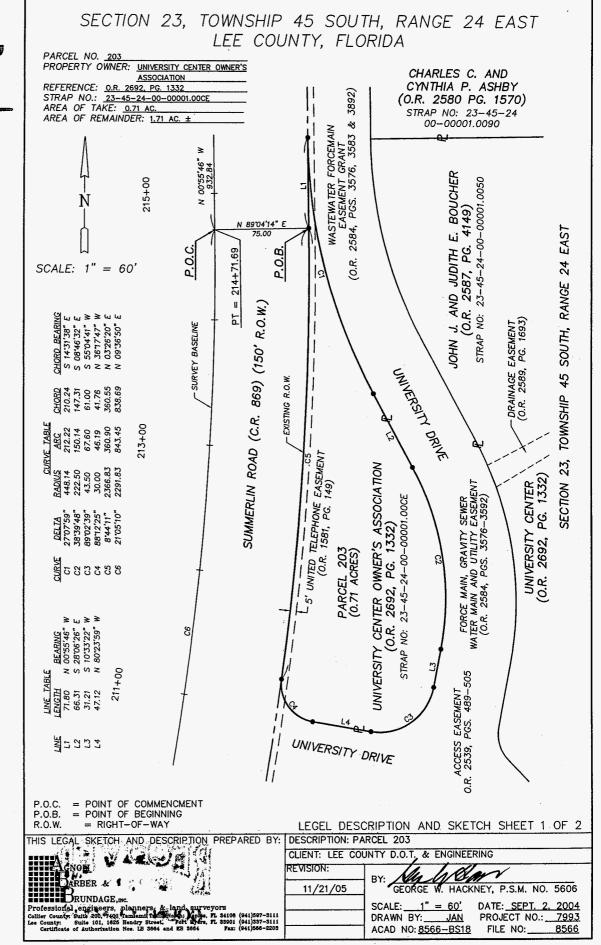


Exhibit <u>"E</u>" Page _____ of ____

| Exhibit "E" | SECTION 23, TOWNSHIP 45 SOUTH, RANGE 24 EAST LEE COUNTY, FLORIDA |
|--------------------|--|
| Page $2_{of} 2_{}$ | |
| PageOr | LEGAL DESCRIPTION OF PARCEL 203 A PARCEL OF LAND LYING IN SECTION 23, TOWNSHIP 45 SOUTH, RANGE 24 EAST, LEE COUNTY, FLORIDA, SAID PARCEL BEING THE PARCEL DESCRIBED IN OFFICIAL RECORDS BOOK 2692, PAGE 1332, PUBLIC RECORDS OF LEE COUNTY, FLORIDA AND BEING MORE PARTICULARLY DESCRIBED AS FOLLOWS; COMMENCING AT THE SUMMERLIN ROAD (C.R. 869) (150' R.O.W.) SURVEY BASELINE POINT OF TANGENCY AT STATION 214+71.69; THENCE NORTH 89'04'14' EAST ALONG A RADIAL LINE A DISTANCE OF 75.00 FEET TO AN INTERSECTION WITH THE EASTERLY RIGHT OF WAY LINE OF SAID SUMMERLIN ROAD AND THE WESTERLY LINE OF THE AGOVE MENTIONED PARCEL AND THE POINT OF BEGINNING OF THE PARCEL HEREIN BEING DESCRIBED; |
| | THENCE NORTH 0'55'46" WEST ALONG SAID EASTERLY AND WESTERLY LINES A DISTANCE OF 71.80 FEET TO THE BEGINNING OF A NON-TANGENT CURVE CONCAVE EASTERLY AND WHOSE RADIUS BEARS NORTH 89'02'41" EAST A DISTANCE OF 448.14 FEET; THENCE LEAVING SAID EASTERLY AND WESTERLY LINES SOUTHERLY AND SOUTHEASTERLY ALONG THE EASTERLY BOUNDARY OF SAID PARCEL AND ALONG THE ARC OF SAID CURVE THROUGH A CENTRAL ANGLE OF 27'07'59" AN ARC DISTANCE OF 212.22 FEET; THENCE CONTINUING ALONG SAID BOUNDARY SOUTH 28'06'26" EAST A DISTANCE OF 66.31 FEET TO THE BEGINNING OF A CURVE CONCAVE WESTERLY AND HAVING A RADIUS OF 222.50 FEET; THENCE CONTINUING ALONG SAID BOUNDARY SOUTHEASTERLY AND SOUTHERLY THENCE CONTINUING ALONG SAID BOUNDARY SOUTHEASTERLY AND SOUTHERLY ALONG THE ARC OF SAID CURVE THROUGH A CENTRAL ANGLE OF 38'39'48" AN ARC DISTANCE OF 150.14 FEET; |
| | THENCE CONTINUING ALONG SAID BOUNDARY SOUTH 10'33'22" WEST A DISTANCE OF 31.21 FEET TO THE BEGINNING OF A CURVE CONCAVE NORTHWESTERLY AND HAVING A RADIUS OF 43.50 FEET; THENCE SOUTHERLY SOUTHWESTERLY AND WESTERLY ALONG THE ARC OF SAID CURVE AND ALONG THE SOUTHERLY BOUNDARY OF SAID PARCEL THROUGH A CENTRAL ANGLE OF 89'02'39" AN ARC DISTANCE OF 67.60 FEET; THENCE CONTINUING ALONG SAID BOUNDARY NORTH 80'23'59" WEST A DISTANCE OF 47.12 FEET TO THE BEGINNING OF A CURVE CONCAVE NORTHEASTERLY AND HAVING A RADIUS OF 30.00 FEET; THENCE WESTERLY NORTHWESTERLY AND NORTHERLY ALONG THE ARC OF SAID CURVE AND ALONG SHID BOUNDARY THROUGH A CENTRAL ANGLE OF 85'12'25" AN ARC DISTANCE OF 46.19 FEET TO AN INTERSECTION WITH THE AFOREMENTIONED EASTERLY RIGHT OF WAY LINE OF SUMMERLIN ROAD AND THE BEGINNING OF A REVERSE CURVE CONCAVE WESTERLY AND HAVING A RADIUS OF 2366.83 FEET; THENCE NORTHERLY ALONG THE ARC OF SAID CURVE AND ALONG SAID EASTERLY RIGHT OF WAY LINE AND ALONG THE WESTERLY BOUNDARY OF SAID DASTERLY RIGHT OF WAY LINE AND ALONG FEET, YAND HAVING A RADIUS OF 2366.83 FEET; THENCE NORTHERLY ALONG THE ARC OF SAID CURVE AND ALONG SAID EASTERLY RIGHT OF WAY LINE AND ALONG THE WESTERLY BOUNDARY OF SAID DASTERLY RIGHT OF WAY LINE AND ALONG THE WESTERLY BOUNDARY OF SAID DASTERLY RIGHT OF WAY LINE AND ALONG THE WESTERLY BOUNDARY OF SAID DASTERLY RIGHT OF WAY LINE AND ALONG THE WESTERLY BOUNDARY OF SAID DASTERLY RIGHT OF WAY LINE AND ALONG THE WESTERLY BOUNDARY OF SAID DASTERLY RIGHT OF WAY LINE AND ALONG THE WESTERLY BOUNDARY OF SAID DASTERLY RIGHT OF WAY LINE AND ALONG THE WESTERLY BOUNDARY OF SAID DASTERLY DASTERLY ALONG THE PARCEL HEREIN DESCRIBED; |
| | CONTAINING 0.71 OF AN ACRE OF LAND MORE OR LESS; |
| | |
| | |
| | |
| | |
| | |
| | LEGEL DESCRIPTION AND SKETCH SHEET 2 OF 2 THIS, BOUNDARY SURVEY: PREPARED BY: DESCRIPTION: PARCEL 203 CLIENT: LEE COUNTY D.O.T. & ENGINEERING REVISION: BY: BY: BY: BY: BY: BY: BY: BY |
| | ARBER & GEORGE W. HACKNEY, P.S.M. NO. 5606 Professional engineers, planners, & land surveyors SCALE: N.T.S. DATE: SEPT. 2. 2004 Coller county: Builts 00, 1625 Hendry Street, Fort Kyere, FL 3500 (941)597-3111 DRAWN BY: JAN PROJECT NO.: 7993 Certificate of Authorisation Nos. LB 3664 and EB 3664 Pax: (941)666-2205 ACAD NO: 8566-BS18 |

٣

-

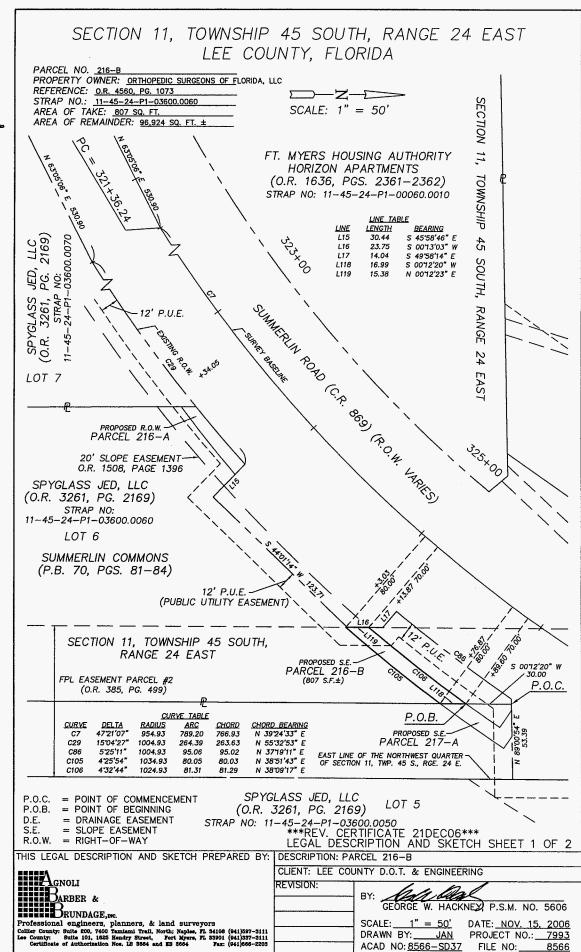
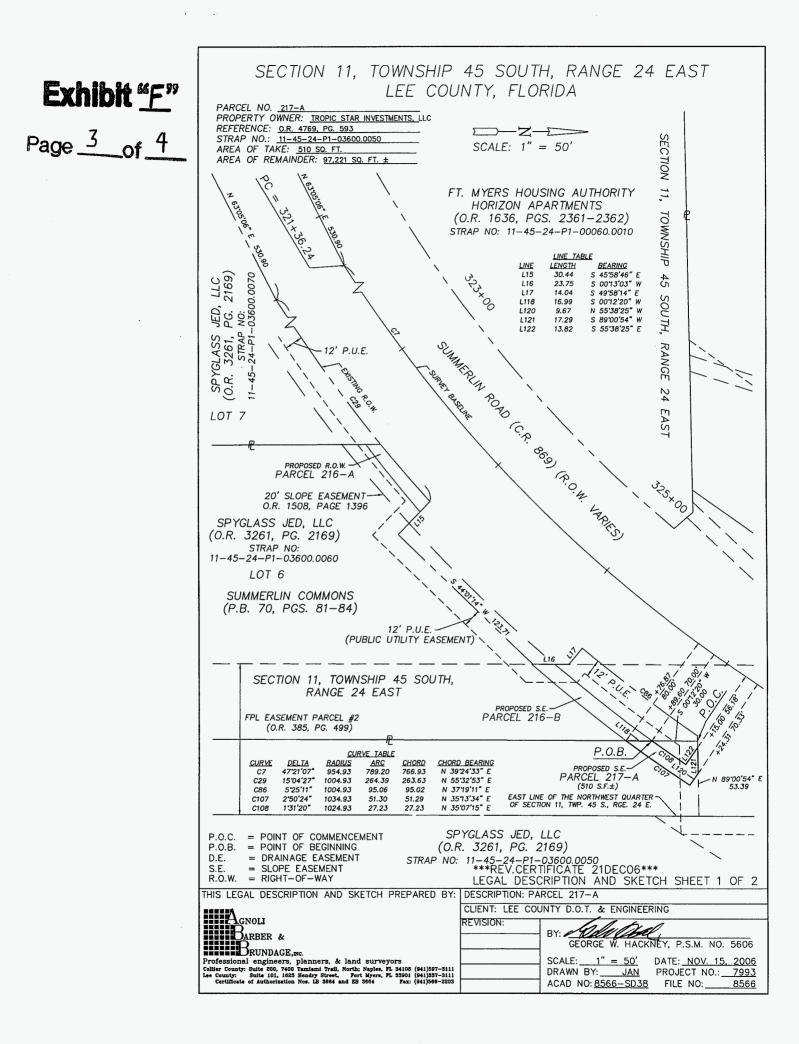
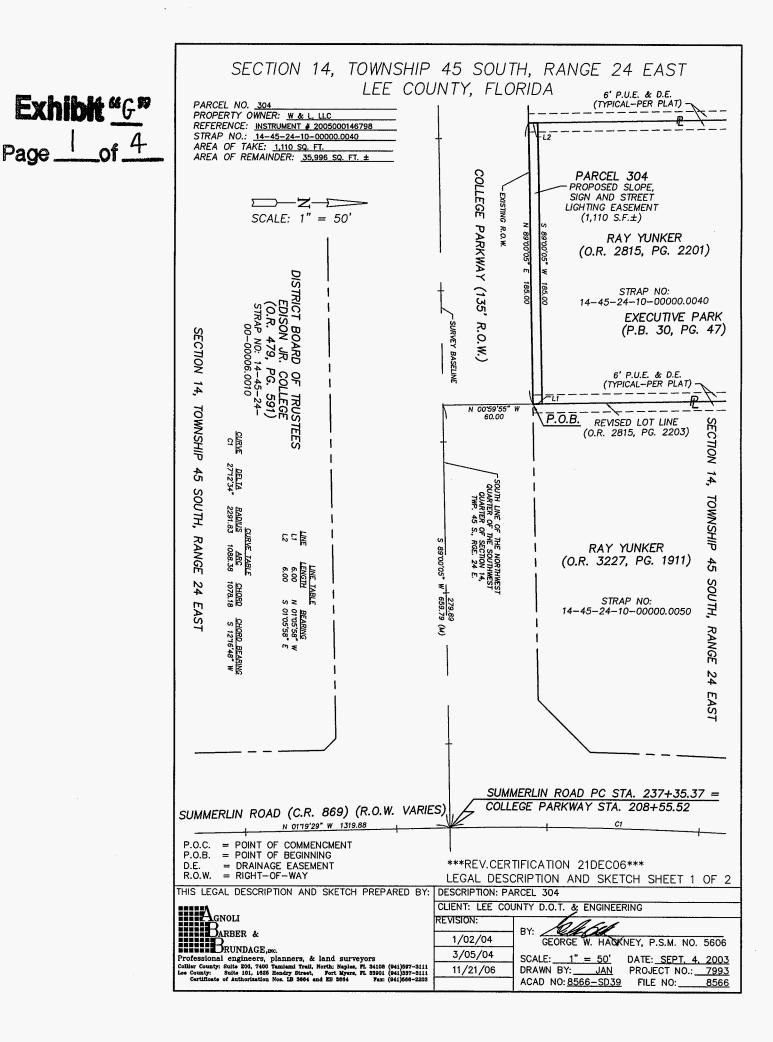


Exhibit "F" Page _____of ____

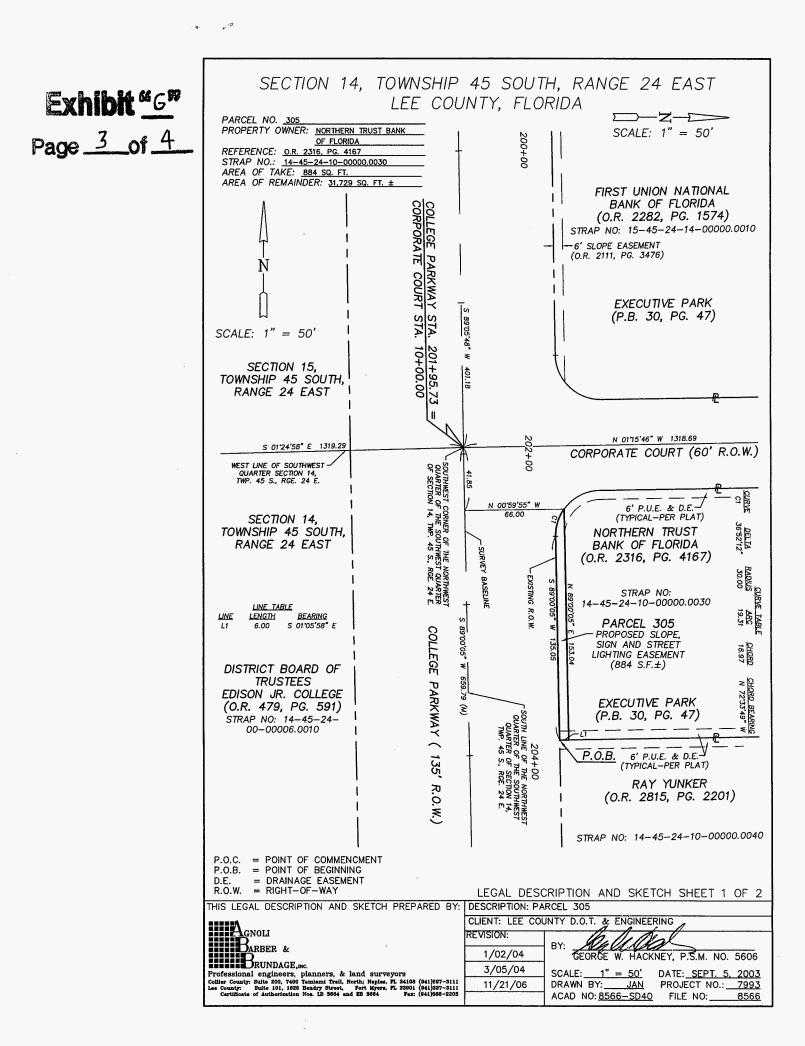
| Exhibit <u>"F</u> " | | 45 SOUTH, RANGE 24 EAST JNTY, FLORIDA | |
|---------------------|--|--|---|
| Page 2 of 4 | | | |
| | | PTION FOR PARCEL 216-B IMERLIN COMMONS, ACCORDING TO THE PLAT | |
| | THEREOF AND AS RECORDED IN | PLAT BOOK 70, PAGES 81 THROUGH 84, TY, FLORIDA BEING MORE PARTICULARLY | |
| | SAID CORNER ALSO LYING ON TH SUMMERLIN ROAD (C.R. 869) (R. ALONG THE EASTERLY LINE OF S | STERLY CORNER OF THE AFOREMENTIONED LOT 6 THE SOUTHERLY RIGHT OF WAY LINE OF R.O.W. VARIES); THENCE SOUTH 00'12'20" WEST SAID LOT 6 A DISTANCE OF 30.00 FEET TO THE ARCEL HEREIN BEING DESCRIBED; | |
| | DISTANCE OF 16.99 FEET TO AN NON-TANGENT CURVE CONCAVE BEARS NORTH 53'21'15" WEST A THENCE SOUTHWESTERLY ALONG THROUGH A CENTRAL ANGLE OF THENCE NORTH 00'12'23" EAST INTERSECTION WITH THE ARC OF NORTHWESTERLY AND WHOSE RA DISTANCE OF 1,024.93 FEET; THENCE NORTHEASTERLY ALONG THROUGH A CENTRAL ANGLE OF | G THE ARC OF SAID NON-TANGENT CURVE F 04'25'54" AN ARC DISTANCE OF 80.05 FEET; A DISTANCE OF 15.38 FEET TO AN F A NON-TANGENT CURVE CONCAVE ADIUS POINT BEARS NORTH 49'34'22" WEST A G THE ARC OF SAID NON-TANGENT CURVE F 04'32'44" AN ARC DISTANCE OF 81.31 FEET D EASTERLY LINE AND THE POINT OF BEGINNING | |
| | CONTAINING 807 SQUARE FEET O | | |
| | | | |
| | | | |
| | | | |
| | | | |
| | | | |
| | | | |
| | | LEGAL DESCRIPTION AND SKETCH SHEET 2 OF 2 | , |
| | THIS LEGAL DESCRIPTION AND SKETCH PREPARED BY: | | - |
| | 211227 | CLIENT: LEE COUNTY D.O.T. & ENGINEERING | |
| | | REVISION: BY: Coll and | |
| | Barber & Brundage, inc. | BY: GEORGE W. HACKNEY, P.S.M. NO. 5606 | |
| | Professional engineers, planners, & land surveyors | SCALE: N.T.S. DATE: NOV. 15. 2006 | |
| | Collier County: Suite 200, 7400 Tamiami Trail, North; Neples, FL 34108 (941)597-3111 Lee County: Suite 101, 1825 Hendry Street, Fort Myers, FL 33501 (941)337-3111 Certificate of Authorization Nos. LB 3664 and EB 3664 Fax: (941)566-2203 | DRAWN BY: JAN PROJECT NO .: 7993 | |



| Exhibit <u>"F"</u> | SECTION 11, TOWNSHIP 45 SOUTH, RANGE 24 EAST LEE COUNTY, FLORIDA |
|--------------------|--|
| Page 4_of 4 | |
| | LEGAL DESCRIPTION FOR PARCEL 217-A |
| | ALL THAT PART OF LOT 5, SUMMERLIN COMMONS, ACCORDING TO THE PLAT |
| | THEREOF AND AS RECORDED IN PLAT BOOK 70, PAGES 81 THROUGH 84, PUBLIC RECORDS OF LEE COUNTY, FLORIDA BEING MORE PARTICULARLY DESCRIBED AS FOLLOWS; |
| | COMMENCING AT THE NORTHWESTERLY CORNER OF THE AFOREMENTIONED LOT 5 SAID CORNER ALSO LYING ON THE SOUTHERLY RIGHT OF WAY LINE OF SUMMERLIN ROAD (C.R. 869) (R.O.W. VARIES); THENCE SOUTH 00°12'20" WEST ALONG THE WESTERLY LINE OF SAID LOT 5 A DISTANCE OF 30.00 FEET TO THE POINT OF BEGINNING OF THE PARCEL HEREIN BEING DESCRIBED; |
| | THENCE CONTINUING SOUTH 00'12'20" WEST ALONG SAID WESTERLY LINE A DISTANCE OF 16.99 FEET TO AN INTERSECTION WITH THE ARC OF A NONTANGENT CURVE CONCAVE NORTHWESTERLY AND WHOSE RADIUS POINT BEARS NORTH 53'21'15" WEST A DISTANCE OF 1,034.93 FEET; THENCE NORTHEASTERLY ALONG THE ARC OF SAID NONTANGENT CURVE THROUGH A CENTRAL ANGLE OF 02'50'24" AN ARC DISTANCE OF 51.30 FEET; THENCE NORTH 55'38'25" WEST A DISTANCE OF 9.67 FEET TO AN INTERSECTION WITH THE SOUTHERLY RIGHT OF WAY LINE OF SUMMERLIN ROAD; THENCE SOUTH 89'00'54" WEST ALONG SAID SOUTHERLY RIGHT OF WAY LINE A DISTANCE OF 17.29 FEET; |
| | THENCE LEAVING SAID SOUTHERLY RIGHT OF WAY LINE SOUTH 55'38'25" EAST A DISTANCE OF 13.82 FEET TO AN INTERSECTION WITH THE ARC OF A NON-TANGENT CURVE CONCAVE NORTHWESTERLY AND WHOSE RADIUS POINT BEARS NORTH 55'38'25" WEST A DISTANCE OF 1,024.93 FEET; THENCE SOUTHWESTERLY ALONG THE ARC OF SAID NON-TANGENT CURVE THROUGH A CENTRAL ANGLE OF 01'31'20" AN ARC DISTANCE OF 27.23 FEET TO AN INTERSECTION WITH WESTERLY LINE OF SAID LOT 5 AND THE POINT OF BEGINNING OF THE PARCEL HEREIN DESCRIBED; |
| | CONTAINING 510 SQUARE FEET OF LAND MORE OR LESS; |
| | |
| | |
| | |
| | |
| | |
| | |
| | |
| | |
| | |
| | |
| | |
| | |
| | |
| | |
| | |
| | |
| | LEGAL DESCRIPTION AND SKETCH SHEET 2 OF 2 |
| | THIS LEGAL DESCRIPTION AND SKETCH PREPARED BY: DESCRIPTION: PARCEL 217-A |
| | CLIENT: LEE COUNTY D.O.T. & ENGINEERING REVISION: |
| | DARBER & |
| | GEORGE W. HASKNEY, P.S.M. NO. 5606 Professional engineers, planners, & land surveyors SCALE: <u>N.T.S.</u> DATE: <u>NOV. 15, 2006</u> |
| | Collier County: Suite 200, 7400 Transfami Trail, North: Nopler, FL 34108 (941)597-5111 DRAWN BY: JAN PROJECT NO.: 7993 |
| | Certificate of Authorization Nos. LB 3664 and EB 3664 Fax: (941)566-2203 ACAD NO: 8566-SD38 FILE NO:8566 |



| | SECTION 14, TOWNSHIP | 45 SOUT | H RANGE 24 FAST |
|---------------------|---|---------------------------------------|---|
| | • | INTY, FLO | - |
| Exhibit <u>"G</u> " | | ivii, ilu | |
| | | | |
| page <u>2 of 4</u> | | | |
| DageOf | | | |
| ~9° | LEGAL DESCRIPTIC | N OF PARCEL 3 | 04 |
| | THE SOUTHERLY 6.00 FEET OF LOT | 4 EXECUTIVE P | ARK. RECORDED IN PLAT |
| | BOOK 30, PAGE 47 AND AS REVISI | D IN OFFICIAL F | RECORDS BOOK 2815 PAGE |
| | 2203, PUBLIC RECORDS OF LEE CO DESCRIBED AS FOLLOWS; | UNTY, FLORIDA I | BEING MORE PARTICULARLY |
| | DESCRIBED AS FOLLOWS, | | |
| | BEGINNING AT THE SOUTHEAST CON | | |
| | THE INTERSECTION OF THE COMMON REVISED IN SAID OFFICIAL RECORDS | | |
| | NORTHERLY RIGHT OF WAY LINE OF | | |
| | THENCE NORTH 01'05'58" WEST ALC | ONG SAID COMMO | DN LINE A DISTANCE OF |
| | 6.00 FEET; THENCE LEAVING SAID COMMON LIN | E SOUTH 89°00' | D5" WEST ALONG A LINF |
| | 6.00 FEET NORTHERLY OF AND PAI | RALLEL WITH THE | NORTHERLY RIGHT OF WAY |
| | LINE OF COLLEGE PARKWAY (135' H | R.O.W.) A DISTAN | ICE OF 185.00 FEET TO THE |
| | WESTERLY LINE OF SAID LOT 4; THENCE LEAVING SAID LINE SOUTH | 1.05'58" EAST 4 | LONG SAID WESTERLY LINF |
| | A DISTANCE OF 6.00 FEET TO AN | | |
| | OF WAY LINE; | | NOS" EAST ALONO SAID |
| | THENCE LEAVING SAID WESTERLY LI NORTHERLY LINE A DISTANCE OF 1 | | |
| | THE PARCEL HEREIN DESCRIBED; | | |
| | CONTAINING 1,110 SQUARE FEET OF | LAND. MORE O | R LESS: |
| | | | , |
| | | | |
| | | | |
| | | | |
| | | | |
| | | | |
| | | | |
| | | | |
| | | | |
| | | | |
| | | | |
| | | | |
| | | | |
| | | | |
| | | | |
| | | | |
| | | | |
| | | | |
| | | | |
| | | | |
| | | | |
| | | | |
| | | | |
| | | | |
| | | | |
| | | | |
| | | | |
| | | | |
| | | LEGAL DESC | CRIPTION AND SKETCH SHEET 2 OF 2 |
| | THIS LEGAL DESCRIPTION AND SKETCH PREPARED BY: | | |
| | | CLIENT: LEE COU | JNTY D.O.T. & ENGINEERING |
| | Agnoli Barber & | REVISION: | DY. GASE |
| | DARBER & | 1/02/04 | BY: GEORGE W. HACKNEY, P.S.M. NO. 5606 |
| | Professional and page and surveyors | 3/05/04 | SCALE: <u>N.T.S.</u> DATE: <u>SEPT. 4, 2003</u> |
| | Professional engineers, planners, & land surveyors Collier County: Suite 200, 7400 Tamiami Trail, North; Neples, FL 34108 (941)597-3111 Lee County: Suite 101, 1625 Hendry Street, Fort Myers, FL 33001 (941)357-3111 | 11/21/06 | DRAWN BY: JAN PROJECT NO.: 7993 |
| | Cortificate of Authorization Nos. LB 3664 and EB 3664 Fax: (941)666-2203 | , , , , , , , , , , , , , , , , , , , | ACAD NO: 8566-SD39 FILE NO: 8566 |



| | SECTION 14, TOWNSHIP 45 SOUTH, RANGE 24 EAST LEE COUNTY, FLORIDA |
|--------------|---|
| Page 4_of 4_ | |
| - | LEGAL DESCRIPTION OF PARCEL 305 |
| | ALL THAT PART OF LOT 3 EXECUTIVE PARK AS RECORDED IN PLAT BOOK 30, PAGE 47 AND AS REVISED IN OFFICIAL RECORDS BOOK 2316 PAGE 4170, PUBLIC RECORDS OF LEE COUNTY, FLORIDA BEING MORE PARTICULARLY DESCRIBED AS FOLLOWS; |
| | BEGINNING AT THE SOUTHEAST CORNER OF SAID LOT 3 OF SAID CORNER ALSO LYING ON THE NORTHERLY RIGHT OF WAY LINE OF COLLEGE PARKWAY (135' R.O.W.); THENCE SOUTH 89'00'05" WEST ALONG SAID NORTHERLY RIGHT OF WAY LINE AND ALONG THE SOUTHERLY LINE OF SAID LOT 3 A DISTANCE OF 135.05 FEET TO THE BEGINNING OF A CURVE CONCAVE NORTHEASTERLY AND HAVING A RADIUS OF 30.00 FEET; THENCE LEAVING SAID NORTHERLY RIGHT OF WAY LINE WESTERLY AND NORTHWESTERLY ALONG THE ARC OF SAID CURVE AND ALONG THE SOUTHERLY LINE OF SAID LOT 3 THROUGH A CENTRAL ANGLE OF 36' 52'12" AN ARC DISTANCE OF 19.31 FEET; THENCE LEAVING SAID SOUTHERLY LINE NORTH 89'00'05" EAST ALONG A LINE 6.00 FEET NORTHERLY OF AND PARALLEL WITH SAID RIGHT OF WAY LINE A DISTANCE OF 153.04 FEET TO AN INTERSECTION WITH THE EASTERLY LINE OF SAID LOT 3; THENCE LEAVING SAID LOT 55'S" EAST ALONG SAID EASTERLY LINE A DISTANCE OF 6.00 FEET TO THE POINT OF BEGINNING OF THE PARCEL HEREIN DESCRIBED; CONTAINING 884 SQUARE FEET OF LAND, MORE OR LESS; |
| | |
| | |
| | |
| | LEGAL DESCRIPTION AND SKETCH PREPARED BY: DESCRIPTION: PARCEL 305 |
| | CLIENT: LEE COUNTY D.O.T. & ENGINEERING REVISION: |
| | Brundage, mc. Brundage, mc. Brundage, mc. Brundage, mc. Brundage, mc. Brundage, mc. Brundage, mc. Brundage, mc. |
| | Professional engineers, planners, & land surveyors 3/05/04 SCALE: <u>N.T.S.</u> DATE: <u>SEPT. 5, 2003</u> Coller County: Suit 200, 7400 Temperative for the state of t |
| | |

. ^

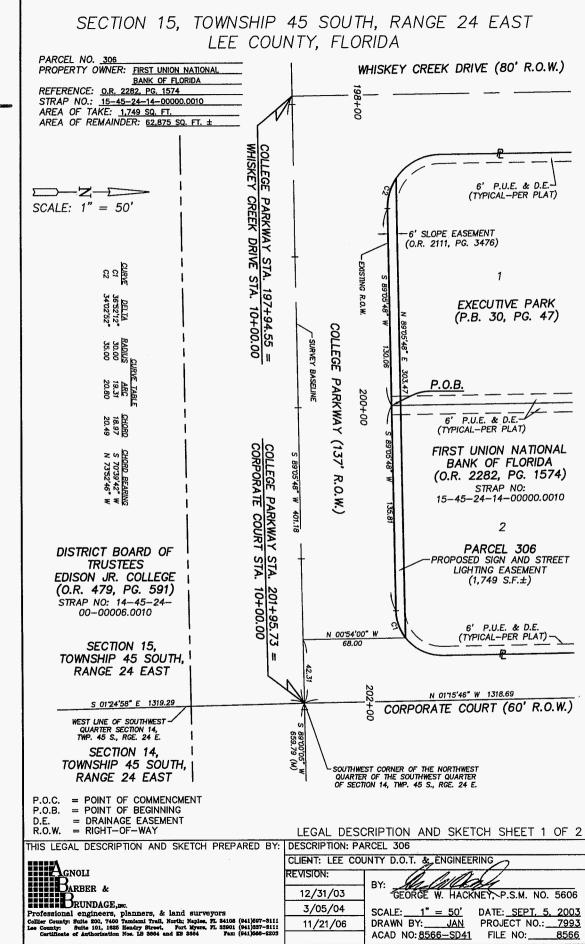


Exhibit <u>"H</u>" Page <u>1</u> of <u>2</u>

| Exhibit <u>"H</u> " | SECTION 15, TOWNSHIP 45 SOUTH, RANGE 24 EAST LEE COUNTY, FLORIDA |
|---------------------|---|
| Page <u>2 of 2</u> | |
| | LEGAL DESCRIPTION OF PARCEL 306 |
| | ALL THAT PART OF LOTS 1 AND 2 EXECUTIVE PARK RECORDED IN PLAT BOOK 30, PAGE 47 AND AS REVISED IN OFFICIAL RECORDS BOOK 2111 PAGE 3476, PUBLIC RECORDS OF LEE COUNTY, FLORIDA BEING MORE PARTICULARLY DESCRIBED AS FOLLOWS; |
| | BEGINNING AT THE SOUTHEAST CORNER OF SAID LOT 1 AND THE SOUTHWEST CORNER OF SAID LOT 2 OF THE AFOREMENTIONED PLAT AND AS REVISED IN SAID OFFICIAL RECORDS BOOK 2111 PAGE 3476; THENCE SOUTH 89'05'48" WEST ALONG THE SOUTHERLY LINE OF SAID LOT 1 AND THE NORTHERLY RIGHT OF WAY LINE OF COLLEGE PARKWAY (137' R.O.W.) A DISTANCE OF 130.06 FEET TO THE BEGINNING OF A CURVE CONCAVE NORTHEASTERLY AND HAVING A RADIUS OF 35.00 FEET; THENCE LEAVING SAID NORTHERLY LINE WESTERLY LAND NORTH WESTERLY ALONG THE ARC OF SAID CURVE AND ALONG SAID SOUTHERLY LINE THROUGH A CENTRAL ANGLE OF 34'02'52" AN ARC DISTANCE OF 20.80 FEET; THENCE LEAVING SAID SOUTHERLY LINE NORTH 89'05'48" EAST ALONG A LINE 6.00 FEET NORTHERLY OF AND PARALLEL WITH SAID NORTHERLY RIGHT OF WAY LINE A DISTANCE OF 303.47 FEET TO AN INTERSECTION WITH THE SOUTHERLY LINE OF SAID LOT 2 AND THE ARC OF A NON-TANGENT CURVE CONCAVE NORTHWESTERLY AND WHOSE RADIUS BEARS NORTH 37'46'24" WEST A DISTANCE OF 30.00 FEET; THENCE SOUTHWESTERLY AND WESTERLY ALONG THE ARC OF SAID CURVE AND ALONG SAID SOUTHERLY LINE THROUGH A CENTRAL ANGLE OF 36'52'12" AN ARC DISTANCE OF 19.31 FEET; THENCE SOUTHWESTERLY AND WESTERLY ALONG THE ARC OF SAID CURVE AND ALONG SAID SOUTHERLY LINE THROUGH A CENTRAL ANGLE OF 36'52'12" AN ARC DISTANCE OF 19.31 FEET; THENCE SOUTH 89'05'48" WEST ALONG THE SOUTHERLY LINE OF SAID LOT 2 AND THE ARC OF A NON-TANGENT CURVE CONCAVE NORTHWESTERLY AND WHOSE RADIUS BEARS NORTH 37'46'24" WEST A DISTANCE OF 30.00 FEET; THENCE SOUTHWESTERLY AND WESTERLY ALONG THE ARC OF SAID CURVE AND ALONG SAID SOUTHERLY LINE THROUGH A CENTRAL ANGLE OF 36'52'12" AN ARC DISTANCE OF 19.31 FEET; THENCE SOUTH 89'05'48" WEST ALONG THE SOUTHERLY LINE OF SAID LOT 2 AND ALONG SAID NORTHERLY RIGHT OF WAY LINE A DISTANCE OF 135.81 FEET TO THE POINT OF BEGINNING OF THE PARCEL HEREIN DESCRIBED; |
| | CONTAINING 1,749 SQUARE FEET OF LAND, MORE OR LESS; |
| | |
| | |
| THIS | LEGAL DESCRIPTION AND SKETCH SHEET 2 OF 2 LEGAL DESCRIPTION AND SKETCH PREPARED BY: DESCRIPTION: PARCEL 306 |
| | AcNOLI BARBER & BRUNDAGE, INC. Solonal engineers, planners, & land, surveyors county Suite 101, 1828 Bendry Street, For Myrer, FL 3800 (641)597-5111 II/21/06 CLIENT: LEE COUNTY D.O.T. & ENGINEERING REVISION: BY: CEORGE W. HACKNEY, P.S.M. NO. 5606 SCALE: N.T.S. DATE: SEPT. 5, 2003 DRAWN BY: JAN PROJECT NO.: 7993 ACAD NO: 8566-SD41 FILE NO: 8566 |