Lee County Board Of County Comm. Agenda Item Summary Blue Sheet No. 20061647

- 1. ACTION REQUESTED/PURPOSE: Conduct a Public Hearing to adopt a Resolution on Petition to Vacate a 12-foot wide Drainage and Public Utility Easement located at 15701 and 15711 Cemetery Rd., Ft. Myers (Case No. VAC2006-00044).
- 2. WHAT ACTION ACCOMPLISHES: To create a future building site for a single structure on the combined lots. The vacation of this easement will not alter existing drainage and utility conditions and the easement is not necessary to accommodate any future drainage and utility requirements.
- 3. MANAGEMENT RECOMMENDATION: Approve

4. Departmental Category: COMMISSION DISTRICT #:	<u> </u>	:30 PH 1		5. Meeting Date:	1-30-07
6. Agenda:	7. Requ	uirement/Purpos	e: (specify)	8. Request Initiat	ed:
Consent	X	Statute	F.S. Ch. 177	Commissioner	
Administrative		Ordinance		Department	Community Development
Appeals	X	Admin. Code	13-1	Division	Development Services
X Public		Other		By:	M 12/08/06
Walk-On				Peter J. Ed	ckenrode, Director

9. Background:

The completed petition to vacate, VAC2006-00044 was submitted by Mark A. and Katharina Johnson.

LOCATION: The site is located at 15701 and 15711 Cemetery Rd., Ft. Myers, Florida 33905 and its strap numbers are 03-44-26-12-00068.0050 and .0060. Petition No. VAC2006-00044 proposes to vacate a twelve-foot (12') wide Drainage Public Utility Easement centered on the common line between Lots 5 and 6, both in Block 68, Unit 12, Section 3, Township 44 South, Range 26 East, a subdivision of Lehigh Acres, as recorded in Plat Book 26, Page 16 of the Public Records of Lee County, Florida; LESS and EXCEPT the northerly six feet and southerly six feet thereof.

Documentation pertaining to this Petition to Vacate is available for viewing at the Office of Lee Cares.

There are no objections to this Petition to Vacate.

Attached to this Blue sheet is the Petition to Vacate, Notice of Public Hearing and Exhibits.

10. Review	v for Sched	uling:					
Department Director	Purchasing or Contracts	Human Resources	Other	County Attorney	Bud	lget Services	County Manager/P.W. Director
M.Gibbs				15-15-06 15-15-06	Analyst Risk	Mary Mary	1. 100-06
11. Com	mission Act	ion:			1 1 101		
	Approve	d		f:	RECEIVED BY	1	Rec. by CoAtty
	Deferred				COUNTY ADMIN:		100 Jul 6
	Denied				2 19 8:30	\mathcal{W}_{i}	ine:
	Other						3,180M
					COUNTY ADMIN FORWARDED TO:	F	orwarded To:
RXW/ Decen	nber 6, 2006				1200 3pm		D. Hdmin. 2/19/06 9 AM



PETITION TO VACATE

TRANSMITTAL FOR PUBLIC NOTICE REQUIREMENTS

		DATE:	December 6, 2006
То:	Molly Schweers Public Resources	FROM:	Ron Wilson Development Services
BLUE	SHEET NUMBER: 20061647		
CASE	NUMBER: VAC2006-00044		·
Applio	cable Public Noticing Requirement	:	
XX	PTV under AC13-1		
	1 st Notice - 15 days prior to Public He 2 nd Notice - 7 days prior to Public He		
	PTV under AC13-8 One Notice - 15 days prior to Public	Hearing	

Upon scheduling of Public Hearing date, please provide e-mail notice to Ron Wilson, Development Services (rwilson@leegov.com) and John Fredyma, Assistant County Attorney (fredymjj@leegov.com).

NOTICE OF PUBLIC HEARING FOR PETITION TO VACATE

Case Number: VAC2006-00044

TO WHOM IT MAY CONCERN:

Notice is hereby given that on the 30th day of January 2007 @ 9:30 AM in the County Commissioners' Meeting Room, Old Lee County Courthouse, 2120 Main Street, Fort Myers, Florida, the Board of County Commissioners of Lee County, Florida, will consider and take action on a Petition vacating the public's interest in the easement, plat or portion of a plat legally described in the attached Exhibit "A".

Interested parties may appear in person or through a representative and be heard with respect to the Petition to Vacate.

Anyone wishing to appeal the decision made by the Board with respect to any matter considered at this meeting will need a record of the proceeding for such appeal, and may need a verbatim record, to include all testimony and evidence upon which the appeal is to be based.

A copy of the Petition to Vacate is on file in the Office of the Clerk of the Circuit Court of Lee County, Florida, Minutes Office, 2115 Second Street, Fort Myers, Florida.

CHARLIE GREEN, CLERK

Deputy Clerk Signature

Please Print Name

APPROVED AS TO FORM

County Attorney Signature

がいし、FRSDYWA Please Print Name

EXHIBIT "A" Petition to Vacate VAC2006-00044

Legal Description of the Drainage and Public Utility Easement to be Vacated.

The twelve-foot (12') wide Drainage and Public Utility Easement centered on the common line between Lots 5 and 6, both in Block 68, Unit 12, Plat of Section 3, Township 44 South, Range 26 East, a subdivision of Lehigh Acres, as recorded in Plat Book 26, Page 16 of the Public Records of Lee County, Florida;

LESS and EXCEPT the northerly six feet and southerly six feet thereof.

THIS INSTRUMENT PREPARED BY:

Department of Community Development Development Services Division 1500 Monroe Street Fort Myers Florida 33901

DESCULITION NO	FOR PETITION TO VACATE
RESOLUTION NO	FOR PETITION TO VACATE

Case Number: VAC2006-00044

WHEREAS, Petitioner Mark A. Johnson and Katharina Johnson in accordance with Florida Statute (F.S.) Chapter 177 and Lee County Administrative Code (LCAC) 13-1, filed a Petition to Vacate the public's interest in the easement, plat or portion of a plat legally described in the attached Exhibit "A"; and

WHEREAS, the Board of County Commissioners of Lee County, Florida held a Public Hearing on this Petition to Vacate on the

WHEREAS, a legally sufficient Affidavit of Publication regarding the Notice of Public Hearing on this Petition to Vacate was entered into the minutes of the County Commission Meeting, and

WHEREAS, the Petitioner(s) has fee simple title ownership to the underlying land sought to be vacated; and

WHEREAS, the Petitioner(s) has provided proof that all applicable state and county taxes have been paid; and

WHEREAS, Petitioner(s) did provide notice to all affected property owners concerning the intent of the Petition to Vacate in accordance with LCAC 13-1; and

WHEREAS, the letters of review and recommendation provided by the various governmental and utility entities indicate that granting the Petition to Vacate will not affect the ownership or right of convenient access of persons owning other parts of the subdivision.

NOW therefore be it resolved by the Board of County Commissioners as follows:

- 1. Petition to Vacate No. <u>VAC2006-00044</u> is hereby granted.
- 2. The public's interest in the easement, plat or portion of a plat legally described in Exhibit "A" and graphically depicted in the sketch attached as Exhibit "B" is hereby vacated.
- 3. This Resolution will become effective upon recording of a fully executed copy in the public records of Lee County, Florida.

This Resolution passed by voice and entered into the minutes of the Board of County Commissioners of Lee County, Florida, this

ATTEST
CHARLIE GREEN, CLERK

BOARD OF COUNTY COMMISSIONERS
OF LEE COUNTY, FLORIDA

Chairwornan Signature

Please Print Name

APPROVED AS TO FORM

County Attorney Signature

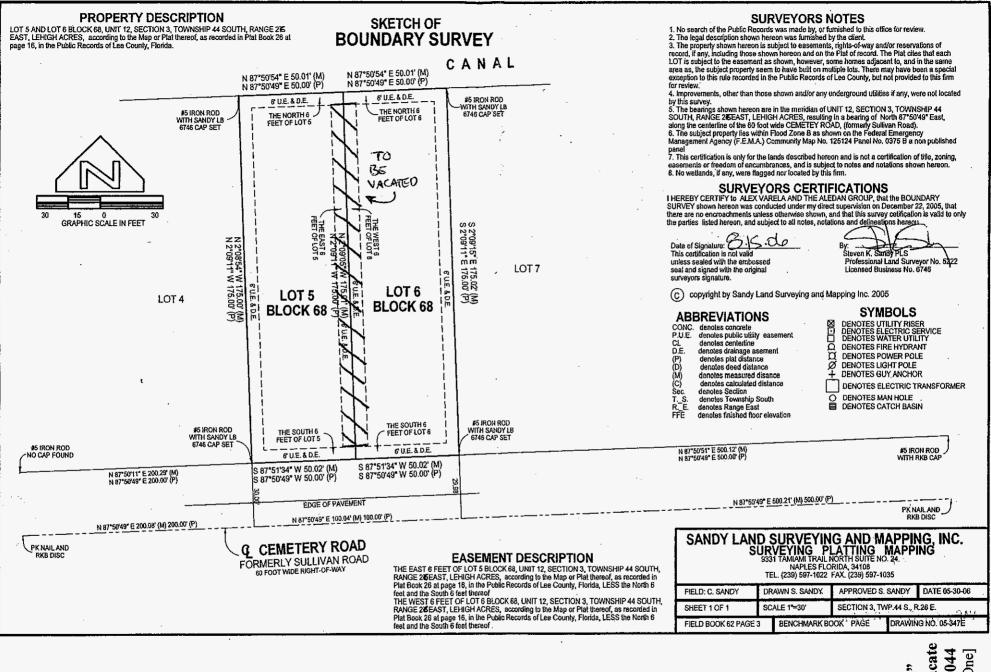
Please Print Name

EXHIBIT "A"Petition to Vacate VAC2006-00044

Legal Description of the Drainage and Public Utility Easement to be Vacated:

The twelve-foot (12') wide Drainage and Public Utility Easement centered on the common line between Lots 5 and 6, both in Block 68, Unit 12, Plat of Section 3, Township 44 South, Range 26 East, a subdivision of Lehigh Acres, as recorded in Plat Book 26, Page 16 of the Public Records of Lee County, Florida;

LESS and EXCEPT the northerly six feet and southerly six feet thereof.





PETITION TO VACATE (AC 13-1)

Case Number: VTC 2000 000 1
Petitioner(s), <u>Mark A. & Katharina Johnson</u> requests the Board of County Commissioners of Lee County, Florida, to grant this Petition to Vacate and states as follows:
1. Petitioner(s) mailing address, 3172 River Grove Cir Fort Hyer
2. In accordance with Florida Statute (F.S.) Chapter 177 and Lee County Administrative Code (LCAC) 13-1, Petitioner desires to vacate the public's interest in the easement, plat or portion of a plat legally described in the attached Exhibit "A".
3. A sketch showing the area the Petitioner desires to vacate is attached as Exhibit "B".
4. Proof Petitioner paid all applicable state and county taxes is attached as Exhibit "C".
5. Petitioner is fee simple title holder to the underlying land sought to be vacated.
6. Petitioner did provide notice to all affected property owners concerning the intent of this Petition in accordance with the LCAC 13-1.
7. In accordance with letters of review and recommendation provided by various governmental and utility entities, it is apparent if the Board grants the Petitioner's request, it will not affect the ownership or right of convenient access of persons owning other parts of the subdivision.
Wherefore, Petitioner respectfully requests the Board of County Commissioners adopt a Resolution granting the Petition to Vacate.
Respectfully Submitted by: Color Petitioner Signature
MARIA - Johnson Printed Name Katharina Johnson Printed Name

NOTE: This is a legal document and is therefore not available in Word Perfect format.

RECEIVED

OCT 1 2 2006

Page 5 of 7

EXHIBIT "A"

Petition to Vacate VAC2006-00044

Legal Description of the Drainage and Public Utility Easement to be Vacated:

The twelve-foot (12') wide Drainage and Public Utility Easement centered on the common line between Lots 5 and 6, both in Block 68, Unit 12, Plat of Section 3, Township 44 South, Range 26 East, a subdivision of Lehigh Acres, as recorded in Plat Book 26, Page 16 of the Public Records of Lee County, Florida;

LESS and EXCEPT the northerly six feet and southerly six feet thereof.

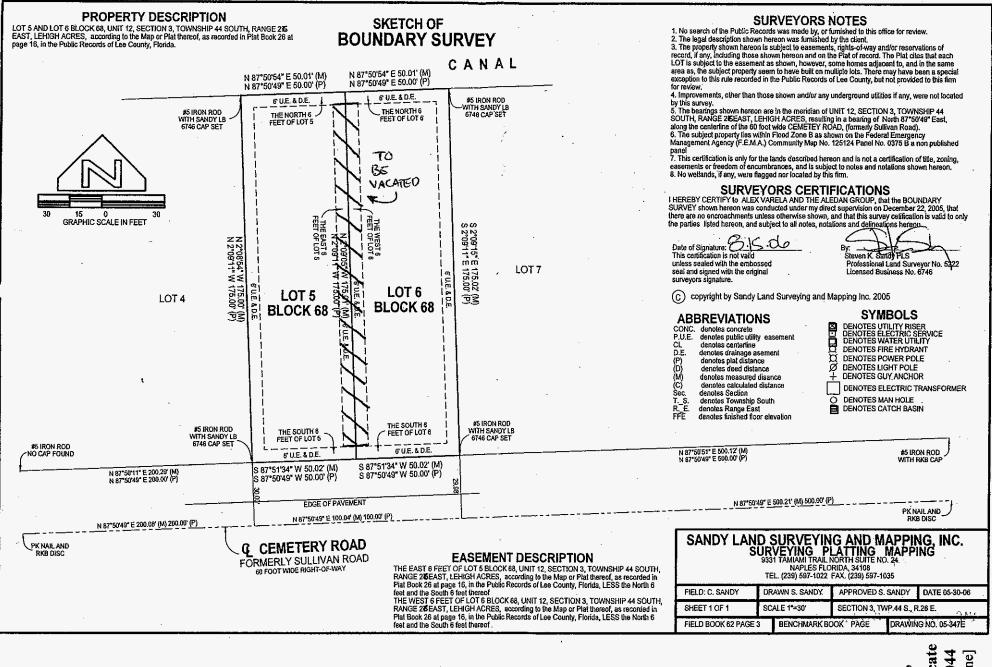


Exhibit "C" Petition to Vacate VAC2006-00044

[Page One of One]

Real Property Information		New 69 Search 6	
Account	Tax Year	Status	
03-44-26-12-00068.0050	2006	PAID	
Original Account	Book/Page		
03-44-26-12-00068.0050	4289/3357		
Owner			
JOHNSON MARK A + KATHARINA			,
Physical Address	Mailing Address		7
15701 CEMETERY RD	3172 RIVER GRO	VE CIR	
FORT MYERS FL 33905	FORT MYERS FL	. 33905	
	USA		
Legal Description			
LEHIGH ACRES W PT UNIT 12 BLK 68 P	B 26 PG 16 LOTS 5 +	6	
Outstanding Balance as of 12/6/2006			\$0.00



This Instrument Prepared by and return to:

Name:

Patricia Regas

Tradewinds Title, Inc.

Address:

904 Lee Blvd., Suite 106

Lehigh Acres, FL 33936

62234

Parcel I.D. #: 03-44-26-12-00068.0050

03-44-26-12-00068.0060

Recording Fee \$10.50 Doc Stamps \$147.00

SPACE ABOVE THIS LINE FOR PROCESSING DATA

INSTR # 6263666

OR 8K 04289 Pgs 3357 - 3358; (2pgs) RECORDED 05/11/2004 11:14:14 AM

CHARLIE GREEN, CLERK OF COURT

LEE CUUNTY, FLORIDA RECORDING FEE 10.50

DEED DIC 147.00

OSPUCY CLERK P Johnston

SPACE ABOVE THIS LINE FOR RECORDING DATA

THIS WARRANTY DEED Made the 5th day of April, A.D. 2004, by CKR PROPERTIES, LLC, a Florida Limited Liability Co, having its principal place of business at 9131 College Pkwy., Ste 13 B, Box 110, Fort Myers, FL 33919, hereinafter called the grantor, to MARK A. JOHNSON and KATHARINA JOHNSON, husband and wife, whose post office address is 3172 River Grove Cir., Fort Myers, FL 33905, hereinafter called the grantees:

> (Wherever used herein the terms "grantor" and "grantees" include all the parties to this instrument, singular and plural, the heirs, legal representatives and assigns of individuals, and the successors and assigns of corporations, wherever the context so admits or requires.)

Witnesseth: That the grantor, for and in consideration of the sum of \$10.00 and other valuable consideration, receipt whereof is hereby acknowledged, does hereby grant, bargain, sell, alien, remise, release, convey and confirm unto the grantees all that certain land situate in Lee County, State of Florida, viz:

> Lot 5, Block 68, Unit 12, Section 3, Township 44 South, Range 27 East, Lehigh Acres, according to the map or plat thereof on file in the Office of the Clerk of the Circuit Court recorded in Plat Book 26, Page 16, Public Records of Lee County, Florida.

> Lot 6, Block 68, Unit 12, Section 3, Township 44 South, Range 27 East, Lehigh Acres, according to the map or plat thereof on file in the Office of the Clerk of the Circuit Court recorded in Plat Book 26, Page 16, Public Records of Lee County, Florida.

SUBJECT TO TAXES FOR THE YEAR 2003 AND SUBSEQUENT YEARS, RESTRICTIONS, RESERVATIONS, COVENANTS AND EASEMENTS OF RECORD, IF ANY.

Subject Property is not now nor has it ever been the homestead property of the grantor. Subject property is vacant land,

Together with all the tenements, hereditaments and appurtenances thereto belonging or in anywise appertaining. RECEIVED

To Have and to Hold the same in fee simple forever.

OCT 1 2 2006

And the grantor hereby covenants with said grantees that it is lawfully seized of said land in fee simple; that it has good right and lawful authority to sell and convey said land, and hereby fully warrants the title to said land and will defend the same against the lawful claims of all persons whomsoever, and that said land is free of all encumbrances, except taxes accruing subsequent to December 31, 2003

In Witness Whereof, the said grantor has caused these presents to be executed in its name and its corporate seal to be hereunto affixed by its proper officers thereunto duly authorized, the day and year first above written.

Signed, sealed and delivered in the presence of:

Must be witnessed by two separate people not related to seller or buyer

Expires: Jan 22, 2007 Bonded Thru Atlantic Bonding Co., Inc.

Witness Signature Show (July 2nd Witness Signature SHARY LE FEW) Printed Name	By: Name: J. C. Reitan Title: President/Managing Member
State of FUMUA County of LEE	
President/Managing Member of CKR Propertie	edged before me this day of, 2004, by J. C. Reitan as est. LLC, a Florida Limited Liability Co. He (she) it personally known to me or has entification and did (did not) take an oath.
	Shange G'July Signature of Notary
	Printed Name of Notary
Notary Seal: Sharyl Leife Commission #DDI	My commission expires JAN 22, 2007 eld 79299



1	7	9-	0	E	o	r
~+	1	IJ -	О	J	О	i

Writer's Direct Dial Number:

Bob Janes District One

Douglas R. St. Cerny District Two December 6, 2006

Ray Judah District Three

Mark A. and Katharina Johnson

Tammy Hall District Four 3172 River Grove Cir. Ft. Myers, FL 33905

John E. Albion District Five

Donald D. Stilwell County Manager

David M. Owen County Attorney

Diana M. Parker County Hearing Examiner Re: VAC2006-00044 - Petition to Vacate 12-foot wide Public Utility and Drainage Easements centered on the common lot lines of Lots 5 and 6, both in Block 68, Unit 12, S 3, T 44S, R 27E, Lehigh Acres, as recorded in Plat Book 26, Page 16 of the Public Records of Lee County, FL

Dear Mr. and Mrs. Johnson:

You have indicated that in order to create a future building site for a single structure on the combined lots, you desire to eliminate the Public Utility and Drainage Easements located between your two (2) lots. The site is located at 15701 and 15711 Cemetery Rd., Ft. Myers, Florida. Based on a review of the information provided and our subsequent research, this office has no objection to the proposed vacation.

Should you have any questions, please call me at the above telephone number.

Sincerely,

DEPARTMENT OF COMMUNITY DEVELOPMENT

Development Services Division

Peter J. Eckenrode Director

PJE/RXW

Petition to Vacate

Tuesday, October 10, 2006

Department of Community Development Attn.: Peter J. Eckenrode, Director Development Services

Re: Request for Vacation of utility and drainage easement

Strap# 03-44-26-12-00068.0050

To Whom It May Concern:

We are hereby submitting a petition to vacate the public interest in the utility and drainage easement at the location identified above to combine the two (2) lots to create a future building site for a single structure on the combined property across the said easement.

If you have any further questions, please do not hesitate to contact us directly and thanks you so much in advance for your consideration.

Respectfully,

Mark/A. and Katharina Johnson

The Petitioners

RECEIVED

OCT 1 2 2006

3172 River Grove Cir Fort Myers, FL 33905 239-340-9009

VAC 2006 - 00044

Larry Valentine Customer Project Manager 2425 Thompson St Ft Myers, FL 33901 Phone 239-332-9135 Fax 239-332-9128

Florida Power & Light

August 1, 2006

Mark A & Katharina Johnson 3172 River Grove Cir Ft Myers FL 33905

Dear Mr & Mrs Johnson:

Florida Power & Light has no objection to vacating the easement between Lot 5 and Lot 6 of Block 68 located at 15701 Cemetery Rd per your request dated July 13th, 2006. Lot 5 has the following strap number:

STRAP # 03-44-26-12-00068.0050

Valentino

If I may be of further assistance, please do not hesitate to contact me at 239-332-9135.

Sincerely,

Larry Valentine

Customer Project Manager

RECEIVED

OCT 12 2006

VAC 2006-00044



Katharina & Mark Johnson 3172 River Grove Cir Fort Myers FL 33905 July 28, 2006

Subject: Vacation of easement strap# 03-44-26-12-00068.0050

To Whom It May Concern:

Embarq has investigated the property in question and no objection to the vacation of the easement. If you have any further questions I can be reached at (239) 336-2011

Sincerely, Chet Prendata

Chet Prendota Engineer

> RECEIVED 0CT 1 2 2006

November 8, 2006

Mark A. Johnson 3172 River Grove Circle Fort Myers FL 33905

RE: Vacation of Easement request from Mark A. Johnson for the 6-foot drainage and utility easement on the east of Lot 5, and the 6-foot drainage and utility easement on the west side of Lot 6, Block 68 Unit 12, Section 3, Township 44 South, Range 27 East, Lehigh Acres, according to the plat or map thereof, as recorded in Plat Book 26 at page 16, in the Public Records of Lee County, Florida, Less the North 6 feet and South 6 feet

Dear Mr. Johnson:

thereof.

The FGUA has determined that it does not presently hold any property rights over the property identified above other than the easement included in the plat reservation. It has also been determined that the FGUA has no current utilities in the utility easement, nor has any foreseeable need for utility placement in the easement to be vacated. Therefore, the request for vacation of easement as depicted in the sketch attached to your request and identified below is hereby approved.

The vacation of easement was requested from Mark A. Johnson for the 6-foot drainage and utility easement on the east of Lot 5, and the 6-foot drainage and utility easement on the west side of Lot 6, Block 68 Unit 12, Section 3, Township 44 South, Range 27 East, Lehigh Acres, according to the plat or map thereof, as recorded in Plat Book 26 at page 16, in the Public Records of Lee County, Florida, Less the North 6 feet and South 6 feet thereof.

Should you have any further questions in this matter, please do not hesitate to contact me at 407-629-6900.

Sincerely,

Florida Governmental Utility Authority

Charles L. Sweat Director of Operations



LEA ANN THOMAS, CHAIR Polk County

BRIAN WHEELER Osceola County

JIM LAVENDER Lee County

THOMAS H. DICK Citrus County

FGUA OPERATIONS OFFICE

Government Services Group, Inc. Protegrity Plaza, Suite 203 280 Wekiva Springs Road Longwood FL 32779

877/552-3482 Toll Free 407/629-6900 Tel 407/629-6963 Fax



26102 Bonita Grande Dr. Bonita Springs Fl. 34135 Phone: 239-732-3805 FAX: 239-498-5456

September 15, 2006

Mark & Katharina Johnson 3172 River Grove Cir. Fort Myers, Florida 33905

Re: Strap # 03-44-26-12-00068.0050 (15701 Cemetery Rd.)

Dear Mark & Katharina Johnson

This letter will serve to inform you that Comcast has no objection to your proposed vacation of the address referenced above.

Should you require additional information or assistance, please feel free to contact me here at 732-3805.

Cordially,

Mark Cook

Design Coordinator

Mil Cl

RECEIVED

OCT 1 2 2006



July 28th, 2006

Mr. and Mrs. Katharina & Mark Johnson 3172 River Grove Cir. Fort Myers, FL 33905

Lichaels

Dear Mr. and Mrs. Johnson:

In reference to your letter dated July 13th Amerigas has no interest on the right of way between the following parcel(s):

STRAP#: 03-44-26-12-00068.0050

Please feel free to contact me at 239-334-2849, should you have further questions.

Sincerely,

Teresa Michaels

Sales & Service Manager

RECEIVED OCT 12 2006

VAC 2006 - 00044



(239) 479-8150

Writer's Direct Dial Number:

Bob Janes District One

July 26, 2006

Douglas R. St. Cerny District Two

Katharina and Mark Johnson

Ray Judah District Three 3172 River Grove Cir. Fort Myers, FL 33905

Tammy Hall District Four

John E. Albion District Five SUBJECT: VACATION OF UTILITY AND/OR DRAINAGE EASEMENT

STRAP #: 03-44-26-12-00068.0050

Donald D. Stilwell County Manager 15701 CEMETERY RD

David M. Owen County Attorney Dear Mr. and Mrs. Johnson,

Diana M. Parker County Hearing Examiner Lee County Utilities has **no objection** to the proposed vacation of the existing platted easement(s) as described in your recent letter and associated attachment. However, the area in question is not located within Lee County Utilities' service area; therefore, we have no potable water or wastewater lines within the area to be vacated.

You may wish to contact Florida Governmental Utility Authority at (407) 629-6900 or (239) 368-1615 concerning your request, as the subject parcel(s) are located within their service area boundaries.

If you should have any questions, or require further assistance, please do not hesitate to contact our office at (239) 479-8181.

Sincerely,

LEE COUNTY UTILIZIES

David Revoraft, MA, GISP Utilities GIS Coordinator Utilities Engineering Division Lee County Utilities

Original Mailed: 07/26/2006

RECEIVED

OCT 1 2 2006

CC: Correspondence File

VAC 2006 - 00044

H:\Vacates\2006\Johnson07262006.doc





Writer's Direct Dial Nur 299) 479-8124

Bob Janes District One

District Two

Douglas R. St. Cerny September 6, 2006

Ray Judah District Three

Ms. Katharina Johnson 3172 River Grove Circle Fort Myers, FL 33905

Tammy Hall District Four

John E. Albion

District Five

Donald D. Stilwell County Manager

David M. Owen County Attorney

Diana M. Parker County Hearing Examiner

Petition to Vacate a twelve-foot (12') wide public utility and drainage easement centered on the common lot lines of Lots 5 and 6, Unit 2, Block 68, Lehigh Acres West Subdivision as recorded in Plat Book 26 at Page 16 of the Public Records of Lee County, Florida.

Dear Ms. Johnson:

Based on the review of the documents submitted with your request, Lee County Division of Natural Resources has no objection to the vacation of a the subject public utility and drainage easement.

Should you have any questions, please call me at the above telephone number.

Regards,

LEE COUNTY PUBLIC WORKS DEPARTMENT

Allen L. Davies, Jr. **Natural Resources Division**

> RECEIVED OCT 12 2006

S:\SURFACE\DOCUMENT\vac562.doc

VAC 2006-00044



Writer's Direct Dial Number: (239) 479-8117

Bob Janes District One

Douglas R. St. Cerny District Two

Ray Judah District Three

Tammy Hall District Four

John E. Albion District Five

Donald D. Stilwell County Manager

David M. Owen County Attorney

Diana M. Parker County Hearing Examiner September 13, 2006

Katharina Johnson 3172 River Grove Circle Fort Myers, FL 33905

Re: Petition to Vacate Utility/Drainage Easement—15701 Cemetery Road,
Fort Myers 33905

Ms. Johnson:

Lee County Department of Transportation has reviewed the above referenced request to vacate the drainage easement at the location described above.

Based upon this department's review, DOT offers no objection to the vacation.

Very truly yours,

Margaret Lawson

Right-of-way Supervisor

Lee County Department of Transportation

ML/hc

cc: Paul Wingard, DOT Operations
Ron Wilson, Development Services
Allen Davies, Natural Resources
Terry Kelley, Utilities
DOT/PTV File (Cemetery Road)

RECEIVED

OCT 1 2 2006

VAC 2006 - 00044



JEB BUSH GOVERNOR DENVER J. STUTLER, JR. SECRETARY

August 1, 2006

Katharina and Mark Johnson 3172 River Grove Circle Fort Myers, Florida 33905

RE:

Vacation of a Public Interest for a Utility and Drainage Easement at 15701 Cemetery Road, Fort Myers, Lee County, Florida 33905 Strap# 03-44-26-12-00068.0050 PM Log# 06-92

Dear Mr. & Mrs. Johnson:

In response to your letter we received on July 25, 2006, our staff has conducted a review of your request to vacate the public interest in the subject area as marked and generally described as:

Lots 4 & 6, Block 68, Unit 12, Lehigh Acres as shown in Plat Book 26, Page 16, and recorded in the Official Records of Fort Myers, Lee County, Florida

Based on this review, we "Defer to the County" this vacation request. If we can be of further assistance, please feel free to contact this office.

Sincerely,

Vlvia Petrosky

Right of Way Agent Property Management

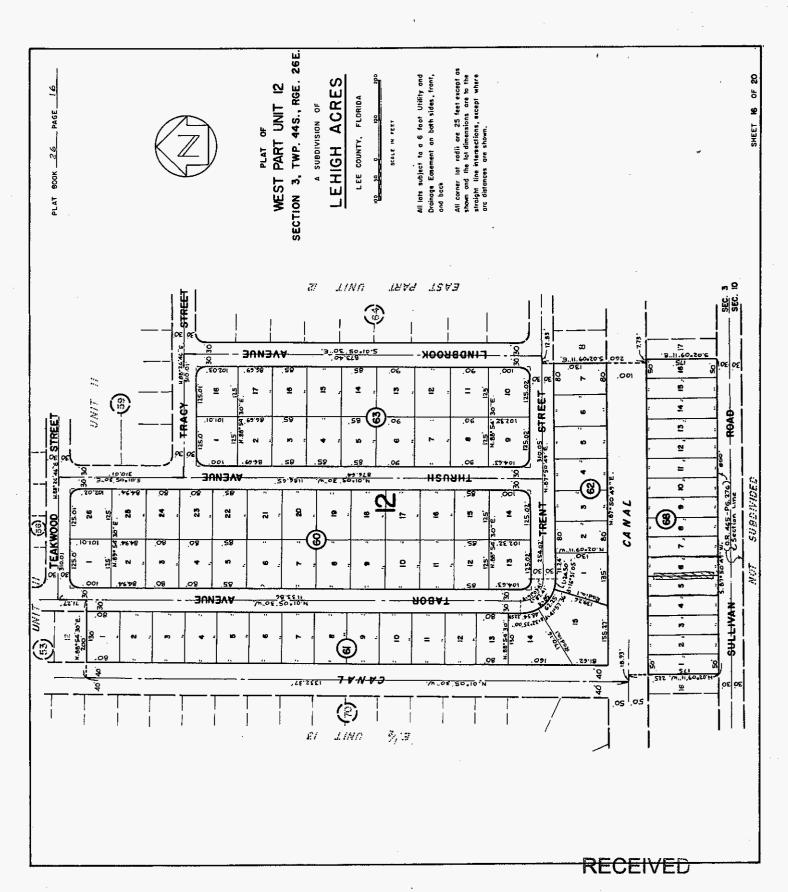
SAP/jps

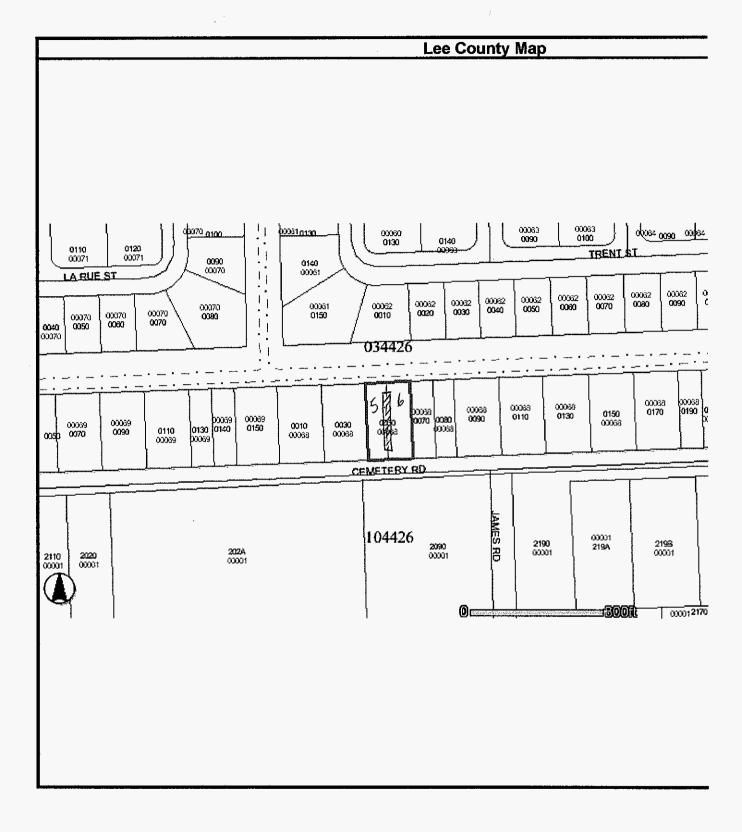
cc: Scott Gilbertson, P.E. – Lee County Peter J. Eckenrode – Lee County Michael G. Rippe – FDOT Thomas T. Garcia – FDOT File, Daily File

RECEIVED

OCT 1 2 2006

VAC 2006-00044





RECEIVED OCT 12 2006

VAC 2006 - 00044

