Lee County Board of County Commissioners Agenda Item Summary

Blue Sheet No. 20040343

1. REQUESTED MOTION:

ACTION REQUESTED: Approve and execute a Partial Modification of Restrictions and a Partial Assignment and Assumption of Dedication No. 23255 for the Chamber of Commerce site to be transferred to the City of Cape Coral. This requested action is based upon a Resolution enacted on August 19, 2003, requesting the State of Florida approve the transfer and assignment of submerged lands to the City of Cape Coral.

WHY ACTION IS NECESSARY: To complete the transfer of the submerged lands, the Department of Environmental Protection is requesting the County execute these two documents.

WHAT ACTION ACCOMPLISHES: Transfers the submerged lands not needed for County road and bridge-related purposes to the City of Cape Coral.

2. DEPARTMENTAL CATEGORY: COMMISSION DISTRICT #						3. <u>MEETING DATE:</u> 04-06-2004				
4. AGENDA:	<u> </u>	5. REQUIREMENT/PURPOSE:			6. <u>RE</u>	6. REQUESTOR OF INFORMATION:				
CONST	IN TOP	(Spec				1				
CONSE			STATUT			4		SIONER		
	ISTRATIVE		ORDINA			_	PARTI			ty Attorney
APPEA	Ļ		ADMIN.	CODE		C. DI	VISION			ral Services
PUBLIC	<u>_</u>	X	OTHER	<u>.</u>	Resolution #03-08-47		BY:	Andrea	R. Frase	er .
WALK		_						Assistar	nt Count	y Attorney
	REQUIRED:									olution No. 03-08-
of Cape Coral. appropriate do for further prod	47, requesting the State of Florida approve the transfer and assignment of Submerged Lands Dedication No. 23255 to the City of Cape Coral. The State approved the request of the County, the City and the Chamber of Commerce, and have forwarded the appropriate documents for execution by the Parties. Once the documents are fully executed, they will be returned to the State for further processing and completion of the transfer.									
8. MANAGEMENT RECOMMENDATIONS: 9. RECOMMENDED APPROVAL:										
A Department Director	B Purchasing or Contracts		C Tuman esources	D Other	E County Attorney			F Services		G County Manager
N/A	N/A		N/A	N/A	Maser_	OA FK JOH	9M 3/25	RISK 36-36-1	GC 31501	P3-15-0+
10. COMMIS	10. COMMISSION ACTION:									
APPROVED										
	I	DENII	ED		RECEIVED B COUNTY AD	MIN: XX	1 (F)	D. ATTY. 36.	#O#1	
	I)EFE	RRED		03/2	4/04	7(CO. ADMIN		
· 		OTHE	R		COUNTY AE FORWARDE	On SAI MIN PL			i zane z _{ion} l	
	-				3-25	-04				

LEE COUNTY RESOLUTION NO. 03-08-47

COUNTY RESOLUTION OF THE BOARD OF COMMISSIONERS COUNTY. OF LEE FLORIDA. REQUESTING THE STATE OF FLORIDA, BOARD OF TRUSTEES OF INTERNAL IMPROVEMENT TRUST TO APPROVE THE TRANSFER AND ASSIGNMENT TO AND ASSUMPTION OF SOVEREIGN SUBMERGED LAND DEDICATION #2325 BY THE CITY OF CAPE CORAL, FLORIDA WITH ANY REQUIRED AMENDMENTS OR RELEASES OF SAID DEDICATION TO THE CITY.

WHEREAS, on or about January 4, 1963, the State of Florida executed the attached Dedication of Sovereign Submerged Lands, "Exhibit A" hereto; and

WHEREAS, the Submerged Lands as so dedicated, hereinafter called "The Parcel", provided lands for Lee County to use for public road purposes and potentially other public purposes not in conflict with road purposes; and

WHEREAS, the County determined that the Cape Coral Chamber of Commerce was a bonafide not-for-profit corporation which provides a useful service in the common interests of the people of Lee County by supporting and promoting County and City projects in the advertising, welfare, recreation and enhancement of goodwill toward Lee County and Cape Coral, Florida; and

WHEREAS, Lee County in 1976 leased a small portion of "The Parcel" to the Cape Coral Chamber of Commerce in order that said entity could perform a public service in using the parcel as a public Welcome Center and related uses; and

WHEREAS, the County does not presently or in the future need a significant portion of "The Parcel" for road and bridge related purposes; and

WHEREAS, "The Parcel" was by Legislative Act recently included within the municipal boundaries of the City of Cape Coral, Florida; and

WHEREAS, the City of Cape Coral seeks the ability to provide future planning, use and redevelopment of that portion of "The Parcel" that Lee County does not need for road and road related purposes; and

WHEREAS, the City's ability to plan and redevelop "The Parcel" will be for the overall benefit of the citizens of Lee County and Cape Coral; and

WHEREAS, Lee County by Resolutions 1-04-07 and 1-04-08, attached as "Exhibit B", previously supported the City of Cape Coral's assumption of said Submerged Land Dedication and the City's participation in State funding opportunities in order to improve "The Parcel".

NOW, THEREFORE, BE IT RESOLVED BY THE BOARD OF COUNTY COMMISSIONERS OF LEE COUNTY, FLORIDA THAT:

- 1. The above recitations are hereby found and declared to be true and accurate, and are approved and adopted herein as if set out further at length in this section.
- 2. Lee County, Florida hereby requests and petitions the State of Florida, Board of Trustees of Internal Improvement Trust and related State Agencies, to assign and transfer Sovereign Submerged Land Dedication #2325 to the City of Cape Coral, Florida, with the City assuming said dedication with any required amendments or releases of said dedication as deemed necessary by the parties.
- 3. The County continues to support the City of Cape Coral's assumption of Sovereign Submerged Land Dedication #2325, as articulated in Resolution 1-04-07.

- 4. Said transfer to and assumption by the City of Cape Coral, Florida, is to include "The Parcel", except that portion as reserved by the County for its existing road and bridge related uses and needs. The County will provide a survey thereof as an integral part of the application process.
- 5. The County respectfully requests the State of Florida, Board of Trustees of Internal Improvement Trust and any affected State Agencies to favorably approve this request and petition and to further favorable resolve any outstanding issues pertaining to the use of "The Parcel".
- 6. Lee County, its employees, and designees are hereby directed to proceed to take those actions reasonably necessary to accomplish the intent of this resolution request, to include coordination, as necessary, with the City of Cape Coral and Cape Coral Chamber of Commerce to effectuate this requested assignment and assumption.
- 7. This Resolution shall become effective upon its adoption by a majority vote of the Board of County Commissioners sitting at a regularly scheduled Board meeting.

The foregoing Resolution was adopted by the Lee County Board of County Commissioners upon a motion by Commissioner coy and seconded by Commissioner same, and upon being put to a vote, the result was as follows:

DULY PASSED AND ADOPTE	D this <u>19th</u> day of <u>August</u> , 2003.
ATTEST: CHARLIE GREEN, CLERK	BOARD OF COUNTY COMMISSIONERS OF LEE COUNTY, FLORIDA
By: Michile & Cooper Deputy Clerk	By: Reg Judag Chairman
MILL COMMANDE	APPROVED AS TO FORM: By:

;

170 PAGE 86: 307352

TRUSTEES OF THE INTERNAL IMPROVEMENT FUND OF THE STATE OF FLORIDA

DEDICATION

23255 NO.

KNOW ALL MEN DY THESE PRESENTS that the Trustees of the Internal Improvement Fund of the State of Florida, in pursuance or application by the Board of County Commissioners of Lee County, Florida for dedication of the sovereignty lands hereinafter described, for public road purposes, and in pursuance of authorization in meeting of said Trustees November 27, 1962, have dedicated and by these presents do hereby dedicate the following described sovereighty lands, in Lee County, Florida, to-wit:

All of the submerged bottoms and tidal areas in the Caloosahatchee River lying in Sections 8 and 17, Township 45 South, Range 24 East, Lee County, Florida within 250 feet each side of the centerline of the Caloosahatchee River Bridge and approaches thereto, said centerline being described and located as follows:

For point of reference begin on the West boundary of Section 17, Township 45 South, Range 24 East, at a point which bears South 00° 01' 46" West 140.08 feet from the Northwest corner of said Section 17, run thence South 89° 58' 14" East 2303.81 feet to the beginning of a curve concave to the Southerly, having a ladius of 2864.79 feet, run thence Southeasterly along said curve through a central angle of 22° 23' 29", 1119.57 feet to the end of curve; thence South-67° 34' 45" East, 4049.24 feet to a point on the East boundary of said Section 17 at a point which bears North 00° 58' 53" West 1792.28 feet from the Southeast corner of said Section 17. Containing 59.69 acres, more or less;

for (a) public road purposes under supervision and control of the Board of County Commissioners of Lee County, Florida, and (b) for such other public purposes compatible with and not in conflict with said public road purposes, as the Trustees may deem appropriate and formally approve.

This dedication is made subject to the following provisions and conditions, viz:

This dedication is given upon the express condition that it shall in no way jeopardize the vested rights of any riparian owner and the Board of County Commissioners named herein, by



acceptance hereof, agrees to initiate appropriate proceedings to indemnify any riparian owner who may suffer damage as a result of the construction of the public works contemplated in the application, upon the area herein dedicated, which riparian owner has not consented in writing to the construction of such public works.

- 2. The rights herein conferred to the Board of County Commissioners of Lee County for use of the above described lands for public road purposes shall extend to and include its officers, engineers, representatives and contractors, and to the State Road Department of Florida and/or the Federal Government as the interest of either in the road thereon may appear.
- 3. In the event the land herein described shall cease to be used for public road purposes and be abandoned three consecutive years by the Board of County Commissioners, the State Road Department of Florida and/or the Federal Government, then the dedication berein made for public road purposes shall become subject to revocation at the option of the Trustees of the Internal Improvement Fund.

IN T2STIMONY WHEREOF, the said Trustees have hereunto subscribed their names and affixed their seal and have caused the seal of THE DE-PARTMENT OF AGRICULTURE OF THE STATE OF PLORIDA to be hereunto affixed, at the Capitol, in the City of Tallahassee, on this the 4th day of January A. D. 19 63

.

(SEAL) Trustees I.I. Fund

(SEAL).
Dept. of Agriculture

Governor

Kan S Jule (SEAL
Comptroller

Laterian Language (SEAL
Treasurer

Miland Www. (SEAL
Attorney General

Deel Comment (SEAL
Commissioner of Agriculture

As and Constituting the Trustees of the Internal Improvement Fund of the State of Florida.

STATE OF PLORIDA, COUNTY OF LESS 1/4 Bay of O.S. 15/1 bared in SR of 170 Page 18/2 and Plant 18/

EXHIBIT A Page 7 of 2

LEE COUNTY RESOLUTION NO. 01-04-47

A RESOLUTION OF THE LEE COUNTY BOARD OF COUNTY COMMISSIONERS SUPPORTING THE CITY OF CAPE CORAL'S ASSUMPTION OF SOVEREIGN SUBMERGED LAND DEDICATION #23255

THIS IS A RESOLUTION of the Board of County Commissioners, Lee County, Florida, a political subdivision of the State of Florida, wherein it supports the City of Cape Coral's request to assume an assignment of the County's Sovereign Submerged Lands Dedication Number 23255.

WHEREAS, Lee County, Florida supports the efforts of the City of Cape Coral to seek certain planning and redevelopment of the eastern Cape Coral Parkway bridge area; and,

WHEREAS, Lee County, Florida currently holds a State of Florida Sovereign Submerged Lands Dedication Number 23255 between the County and the State of Florida, as the Trustees of the Internal Improvement Fund.

NOW THEREFORE, BE IT RESOLVED BY THE BOARD OF COUNTY COMMISSIONERS OF LEE COUNTY, FLORIDA, that:

The Board of County Commissioners supports the efforts of the City of Cape Coral and the Cape Coral Chamber of Commerce to pursue planning and redevelopment of the eastern Cape Coral Parkway bridge area. To pursue this effort, the City must be able to exercise lawful control over the subject land upon which the improvements may be made. To this end the Board supports the assignment of the Sovereign Submerged Lands

EXHIBIT

1\$4-17-01 Dedication from the State to Lee County, to the City of Cape Coral. The Board of County Commissioners supports the request of the City to assign the County's Sovereign Submerged Lands Dedication Number 23255 to the City, which involves the lands located immediately west of the Cape Coral Bridge (Exhibit "A", hereto).

The foregoing Resolution was offered by Commissioner coy . who moved its adoption. The motion was seconded by Commissioner Janes and, being put to vote, the vote was as follows:

BOB JANES

Aye

DOUGLAS ST. CERNY

Aye

RAY JUDAH

Aye

ANDREW W. COY

Aye

JOHN E. ALBION

Absent

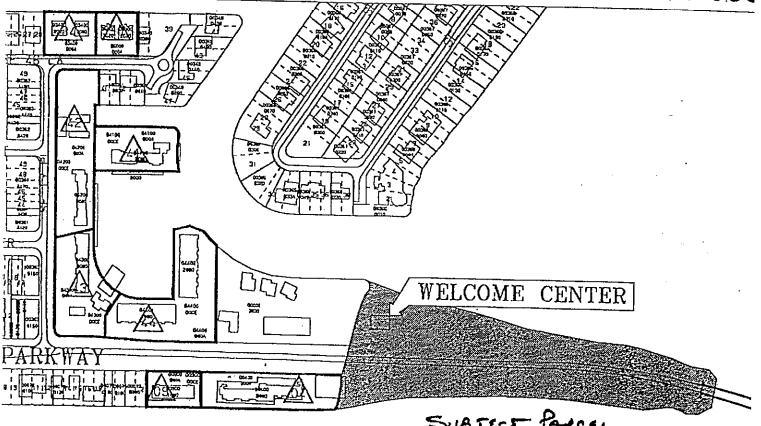
DULY PASSED AND ADOPTED this 17thday of April


BOARD OF COUNTY COMMISSIONERS

APPROVED AS TO FORM:

of the County Attorney

COUNTY OWNED PARCEL: 17-45-24-C1-000





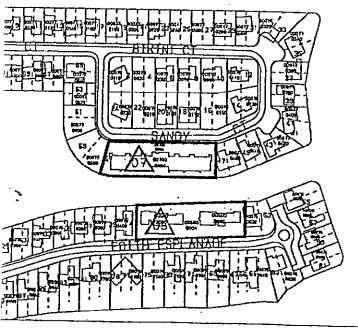




EXHIBIT B Page 3 of 6

LEE COUNTY RESOLUTION NO. 01-04-48

A RESOLUTION OF THE LEE COUNTY BOARD OF COUNTY COMMISSIONERS SUPPORTING THE CITY OF CAPE CORAL'S PARTICIPATION IN THE STATE OF FLORIDA WATERFRONT GRANT PROGRAM

THIS IS A RESOLUTION of the Board of County Commissioners, Lee County, Florida, a political subdivision of the State of Florida, wherein it supports the City of Cape Coral and the Chamber of Cape Coral in their efforts to secure a grant from the State of Florida through the Waterfront Grant Program.

WHEREAS, Lee County, Florida supports the efforts of the City of Cape Coral to seek to make certain improvements on the County's property where the Chamber Building is currently located.

NOW THEREFORE, BE IT RESOLVED BY THE BOARD OF COUNTY COMMISSIONERS OF LEE COUNTY, FLORIDA, that:


The Board of County Commissioners supports the application to the Florida Department of Community Affairs by the City of Cape Coral, in conjunction with the Cape Coral Community Redevelopment Agency and the Chamber of Commerce of Cape Coral, to become a "Florida Waterfront Community" in order to pursue proposed planning and redevelopment of the eastern Cape Coral Parkway bridge approach area (Exhibit "A", hereto). The Board supports their efforts to participate in this Florida initiative managed by the Florida Department of Community Affairs' Coastal Management Division.

EXHIBIT B
Page 4 of 6

WO#1 4-17-01

The fo	regoing Resolution was offe	ered by	Commissioner coy	, who moved
its adoption.	The motion was seconded	by Co	mmissioner Janes	_ and, being put
to vote, the v	ote was as follows:			
·	BOB JANES	:	_ Aye	
•	DOUGLAS ST. CE	RNY	Ауе	•
	RAY JUDAH		Ауе	
	ANDREW W. COY		Aye	
;	JOHN E. ALBION		Absent	_
DULY	PASSED AND ADOPTED	this <u>1</u>	thday of April , 20	01.
ATTEST: CLERK OF (IARLIE GREEN COURTS		RD OF COUNTY COMMI	SSIONERS
By: Priche Deput	le B Zeismer ly Clerk	By: Vice	Chairman	
	***	APPF	OVED AS TO FORM:	
		ву:	Office of the County At	torney

EE COUNTY OWNED PARCEL: 17-45-24-C1-00



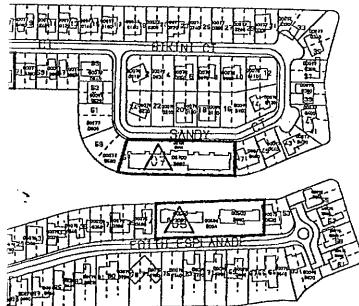




EXHIBIT B
Page 6 of 6



BOARD OF COUNTY COMMISSIONERS

Writer's Direct Dial Number: (239) 335-2236

Facsimile (239) 335-2606

Bob Janes District One

Douglas R. St. Cerny District Two

Ray Judah District Three

Andrew W. Coy District Four

District Four

John E. Albion District Five

Donald D. Stilwell County Manager

James G. Yaeger County Attorney

Diana M. Parker County Hearing Examiner

Dolores Menendez, Esq.

City Attorney, City of Cape Coral

Post Office Box 150027

Cape Coral, Florida 33915-0027

RE: DEDICATION NO. 23255 - LEE COUNTY, CITY OF CAPE CORAL, FLORIDA AND CAPE CORAL CHAMBER OF COMMERCE

March 12, 2004

Dear Ms. Menendez:

Enclosed are the Partial Modification of Restrictions and Partial Assignment and Assumption of Dedication No. 23255 for the Chamber of Commerce site to be transferred to the City of Cape Coral. Please have both documents executed and returned to me so that I may return them to the Department of Environmental Protection, along with the County's portion of the documents.

If you have any questions, please contact me at 335-2236.

Sincerely,

Andrea R. Fraser

Assistant County Attorney

ARF/dm Enclosures

xc:

James G. Yaeger, County Attorney

Robert W. Gray, Deputy County Attorney

David M. Owen, Chief Assistant County Attorney

Paul Wingard, P.E., Deputy Director, DOT

Karen Forsyth, Director, County Lands

Steve Pohlman, Director, Parks & Recreation Dept., City of Cape Coral

BOARD OF COUNTY COMMISSIONERS OF LEE COUNTY, FLORIDA PARTIAL ASSIGNMENT AND ASSUMPTION OF DEDICATION NO. 23255

Dedication No. 23255

The Board of County Commissioners of Lee County, Florida ("Assignor"), for value received does, subject to written consent of the Board of Trustees of the Internal Improvement Trust Fund of the State of Florida ("Board of Trustees"), hereby assign, transfer and convey all of its rights, title, and interest in and to the lands described in the attached Exhibit "A", which are a portion of the lands described in the above referenced Dedication No. 23255 made and entered into by and between the Board of Trustees as the dedicator and Assignor, as the dedicatee, to the City of Cape Coral ("Assignee"), subject to the performance by Assignee of all the covenants, conditions, and provisions required to be performed by the dedicatee under the terms of Dedication No. 23255, as amended, as they pertain to the lands hereby assigned to Assignee, and subject to the conditions and provisions therein set forth. Assignor, as dedicatee, shall continue to be responsible to perform all of the covenants, conditions, and provisions contained in Dedication No. 23255 for the lands described in Dedication No. 23255, as amended, except for the lands that are being assigned to Assignee by this Partial Assignment.

> LEE COUNTY, FLORIDA By its Board of County Commissioners

	By:	(SEAL)
Witness		
Print/Type Witness Name	Print/Type Name	
	Title:	
Witness	(OFFICIAL SEAL)	,
Print/Type Witness Name		
	Attest:	
•	Print/Type Name	
	Title:	·
	"Ass	ignor"
COUNTY OF LEE		
day of, 20	nt was acknowledged befor , by s pectively, on behalf of t	and
County Commissioners of Lee known to me.	County, Florida. They a	re personally
(SEAL)	Notary Public, State	of Florida
	Print/Type Notary Na	me
	Commission Number:	
	Commission Expires:	

ACCEPTANCE OF PARTIAL ASSIGNMENT AND ASSUMPTION OF DEDICATION NO. 23255

The City of Cape Coral, Florida ("Assignee"), in consideration of the foregoing Partial Assignment and Assumption of Dedication No. 23255, subject to written consent of the Board of Trustees, as dedicator, does hereby accept assignment of the lands described in Exhibit "A" which are a portion of the lands described in Dedication No. 23255, and assumes and agrees for the benefit of the Board of Trustees, as dedicator, to perform all covenants, agreements, conditions and provisions of Dedication No. 23255 as they pertain to the lands hereby assigned by the Board of County Commissioners of Lee County, Florida ("Assignor"). Further, with regard to the lands being assigned to the Assignee by this Assignment, Assignee agrees that it, its successors and assigns shall be bound for the due performance herein in the same manner as was the Assignor, as the original dedicatee in Dedication No. 23255.

CITY OF CAPE CORAL, FLORIDA

	By:	(SEAL)
Witness		
Print/Type Witness Name	Title:	
Witness	"Assignee"	
Print/Type Witness Name		
STATE OF FLORIDA COUNTY OF LEE		
day of, 2	ent was acknowledged before 0, by	and
	as	and
Cape Coral, Florida. They	respectively, on behalf of are personally known to me.	the City of
	Notary Public, State of	Florida
	Print/Type Notary Name	
	Commission Number:	
	Commission Expires:	

CONSENT TO PARTIAL ASSIGNMENT AND ASSUMPTION OF DEDICATION NO. 23255

	STATE OF FLORIDA, the dedicator "A" attached hereto, consents t	TERNAL IMPROVEMENT TRUST FUND OF THE of the property described in Exhibit to the foregoing Partial Assignment and day of,
		BOARD OF TRUSTEES OF THE INTERNAL IMPROVEMENT TRUST FUND OF THE STATE OF FLORIDA
		BY: (SEAL) , ASSISTANT DIRECTOR, DIVISION OF STATE LANDS, DEPARTMENT OF ENVIRONMENTAL PROTECTION
	·	"GRANTOR"
•<	day of , 20 Director, Division of State Protection, as agent for and of	was acknowledged before me this
	(SEAL)	Notary Public, State of Florida
		Print/Type Notary Name
		Commission Number:
		Commission Expires:
	Approved as to Form and Legality By: DEP Attorney	

Page 3 of 5 Partial Assignment and Assumption of Dedication No. 23255

DESCRIPTION

CITY OF CAPE CORAL AND CAPE CORAL CHAMBER OF COMMERCE

A parcel or tract of land located in Section 8 and 17, Township 45 South, Range 24 East and Iying within the City of Cape Coral, Lee County, Florida being described as follows:

Commencing at the southeast corner of Tract 3, Block 352 according to the Plat of Cape Coral, Unit 7, Part 1 as recorded in Plat Book 24 at Pages 63 and 64 (said Tract 3 lying in Block 352 according to an affidavit recorded in Official Record Book 620 at Pages 126 and 127) in the public records of Lee County, Florida and the Point of Beginning of the parcel or tract described herein; thence run N 15°00'00" E along the easterly line of said tract 3 for a distance of 56.94 feet, thence continuing along the easterly line of said tract 3 and the following courses, run N 15°24'30"E for 45.29 feet; thence run N 18°16"15"E for 41.54 feet; thence run N21°48'09"E for 43.08 feet; thence run N38°09'03"E for 20.97 feet to the beginning of a curve to the left of radius 25.00 feet; thence run northeasterly along the arc of said curve having for its elements, a central angle of 14° 27' 41" for a distance 6.31 feet to a point on the north right of way line of a public road right of way (500 feet in width) as recorded in Official Record 170 at Pages 86 and 87 in aforesaid public records and to which a radial bears S 66° 18' 38" E; thence (departing the east line of said tract 3) run east along said public road right of way for a distance of 584.87 feet to the beginning of a curve to the right of radius 3114.79; thence run easterly along the arc of said public road right of way having for its elements a central angle of 11° 21' 46", a chord bearing of S 84° 19' 07" E, chord distance of 616.17 feet for a distance of 617.72 to a point to which a radial line bears N 11° 21' 46 E; thence, departing said public road right of way line, run S12°15'0" W along a line that passes through the existing centerline of construction of Cape Coral Parkway at a distance of 273.73 feet for a distance of 500.07 feet to a point on the south line of said public road right of way to which a radial line bears N 11° 11' 35" E; thence run westerly along the arc of said curve to the left of radius 2614.79 feet and southerly line of said public road right of way having for its elements a central angle of 11° 11' 35, a chord bearing of N 84° 24' 13" W, a chord distance of 510.00 feet for a distance of 510.82 feet to a point of tangency; thence run west along said public road right of way line for a distance 694.81 feet (more or less) to a point on the southerly prolongation of the easterly boundary line of Harbor South, a Condominium filed in Condominium Plat Book 1 at page 57 as recorded in Official Record Book 302 at Pages 626 and 627 in said Public Records; Thence run northerly along said prolongation and said easterly boundary of Harbor South for a distance of 156 feet (more or less) to a point on said easterly boundary; thence run north along said easterly boundary for a distance of 45 feet (more or less) to the northeast corner of said Harbor South Condominium; thence run N 10° 44' 49" E for a distance of 101.79 feet to the Point of Beginning.

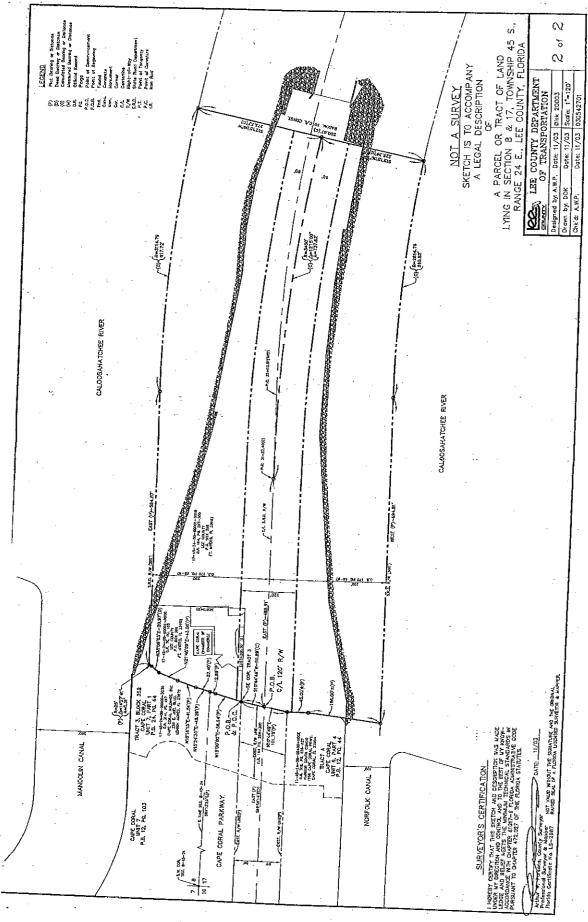
Less and except a 120 foot wide strip of land reserved for road right of way for Cape Coral Parkway being described as:

A strip of land 120 feet in width, the centerline of which is described as commencing at the southeast corner of Tract 3, Block 352 of Cape Coral Unit 7, Part 1, said plat recorded in Plat Book 24 at Pages 63 and 64 (said Tract 3 lying in Block 352 according to an affidavit recorded in Official Record Book 620 at Pages 126 and 127) in the public records of Lee County, Florida; thence run S 10° 44′ 49″ W for a distance of 50.89 feet to the Point of Beginning of the centerline described herein; thence run cast along said centerline, 120 feet in width (as measured on a perpendicular) for a distance of 489.91 feet to the beginning of a curve to the right of radius 3450.00 feet; thence run easterly along the arc of said curve, having for its elements a central angle of central angle of 12° 15′ 00″ for a distance of 737.62 feet to the end of the herein described centerline, the westerly and easterly lines of said 120 foot wide strip of land extending and shortening from a line commencing at the southeast corner of said Tract 3, Block 352 and the northeast corner of Harbor South, a Condominium filed in Condominium Plat Book 1 at page 57 as recorded in Official Record Book 302 at Pages 626 and 627 in said Public Records and a radial line at the end of the herein described centerline.

Bearings mentioned hereinabove are based on the plat of Plat of Cape Coral, Unit 7, Part 1 as recorded in Plat Book 24 at Pages 63 and 64 of the Public Records of Lee County, Florida, showing the north right-of-way line of Cape Coral Parkway as bearing N 90° 00' 00" W.

Arthur W. Parsons, County Surveyor Professional Surveyor and Mapper Florida Certificate No. LS-2987

1 of 2



Page 5 of 5 Partial Assignment and Assumption of Dedication No. 23255

BOARD OF TRUSTEES OF THE INTERNAL IMPROVEMENT TRUST FUND OF THE STATE OF FLORIDA

PARTIAL MODIFICATION OF RESTRICTIONS DEDICATION NO. 23255

KNOW ALL MEN BY THESE PRESENTS: That

WHEREAS, the BOARD OF TRUSTEES OF THE INTERNAL IMPROVEMENT FUND OF THE STATE OF FLORIDA ("Grantor") is by Section 253.03, Florida Statutes, authorized and empowered to modify restricted uses for certain lands under the terms and conditions set forth herein; and,

WHEREAS, Grantor dedicated to the BOARD OF COUNTY COMMISSIONERS OF LEE COUNTY, FLORIDA ("Grantee") certain lands more particularly described in Dedication No. 23255, recorded in Official Record Book 170, Page 86, Public Records of Lee County, Florida; and

WHEREAS, said Dedication No. 23255 contains restrictions that limit the use of the lands for (a) public road purposes under supervision and control of the Board of County Commissioners of Lee County, Florida, and (b) for such other public purposes compatible with and not in conflict with said public road purposes, as the Grantor may deem appropriate and formally approve ("Restrictions"); and

WHEREAS, Grantee is desirous of conveying that portion of the lands conveyed to the Grantee by Dedication No. 23255, which is more particularly described in Exhibit "A" attached hereto and made a part hereof, to allow additional public uses, and in order to accomplish the same it is necessary that the Restrictions be modified on the lands described in Exhibit "A"; and

	WHEREAS,	Grantor did	approve this	Partial M	lodification (of Restrictions	on the	
day of		, 20						

NOW THEREFORE, IT IS HEREBY COVENANTED AND AGREED:

THAT the Restrictions described in Dedication No. 23255 are hereby modified for the lands described in Exhibit "A" to include use of the lands for a Welcome Center/Chamber of Commerce and public park, which may include the leasing of portions of the lands to non-profit organizations and non-profit corporations only for the purposes specified above.

It is understood and agreed by Grantor and Grantee that in each and every respect the Restrictions in Dedication No. 23255 shall remain unchanged and in full force and effect on the lands described in Dedication No. 23255, less and except those lands described in Exhibit "A", and the same are hereby ratified, approved and confirmed by the Grantor and Grantee.

BOARD OF TRUSTEES OF THE INTERNAL

IN WITNESS WHEREOF, the parties have caused this Partial Modification of Restrictions to be executed the day and year first above written.

	IMPROVEMENT TRUST FUND OF THE			
	STATE OF I	FLORIDA		
	By:	(SEAL)		
Witness		(SEAL) , ASSISTANT		
	DIRECTOR, DI	VISION OF STATE		
Print/Type Witness Name	LANDS, DEPAR			
	ENVIRONMEN	TAL PROTECTION		
Witness				
Print/Type Witness Name				
STATE OF FLORIDA COUNTY OF LEON				
The foregoing instrument was a 20, by, as a	cknowledged before me tl Assistant Director, Divisio	his day of, on of State Lands, Departmen		
of Environmental Protection, as agent Internal Improvement Trust Fund of the	for and on behalf of the B	oard of Trustees of the		
(SEAL)				
	Notary Public, State	of Florida		
Approved as to Form and Legality	Print/Type Notary N	ame		
By: DEP Attorney	Commission Number	::		
22 Attornoy	My Commission Exp	vires:		

Grantee hereby consents to all the terms and conditions contained herein.

	By its Board of County Commissioners
Witness	By: (SEAL)
Witheas	
Print/Type Witness Name	Print/Type Name
	Title:
Print/Type Witness Name	(OFFICIAL SEAL)
	Attest:
	Print/Type Name
	Title:
STATE OF FLORIDA COUNTY OF LEE	•
The foregoing instrument was ac	knowledged before me this day of,
behalf of the Board of County Commiss known to me.	and, as d, respectively, on sioners of Lee County, Florida. They are personally
(SEAL)	Notary Public, State of Florida
	Printed/Typed/Stamped Name
	Commission Number:
	Commission Expires:

LEE COUNTY, FLORIDA

EXHIBIT "A" DESCRIPTION

CITY OF CAPE CORAL AND CAPE CORAL CHAMBER OF COMMERCE

A parcel or tract of land located in Section 8 and 17, Township 45 South, Range 24 East and lying within the City of Cape Coral, Lee County, Florida being described as follows:

Commencing at the southeast corner of Tract 3, Block 352 according to the Plat of Cape Coral, Unit 7, Part I as recorded in Plat Book 24 at Pages 63 and 64 (said Tract 3 lying in Block 352 according to an affidavit recorded in Official Record Book 620 at Pages 126 and 127) in the public records of Lee County, Florida and the Point of Beginning of the parcel or tract described herein; thence run N 15°00'00" E along the easterly line of said tract 3 for a distance of 56.94 feet, thence continuing along the easterly line of said tract 3 and the following courses, run N 15°24'30"E for 45.29 feet; thence run N 18°16"15"E for 41.54 feet; thence run N21°48'09"E for 43.08 feet; thence run N38°09'03"E for 20.97 feet to the beginning of a curve to the left of radius 25.00 feet; thence run northeasterly along the arc of said curve having for its elements, a central angle of 14° 27' 41" for a distance 6.31 feet to a point on the north right of way line of a public road right of way (500 feet in width) as recorded in Official Record 170 at Pages 86 and 87 in aforesaid public records and to which a radial bears S 66° 18' 38" E; thence (departing the east line of said tract 3) run east along said public road right of way for a distance of 584.87 feet to the beginning of a curve to the right of radius 3114.79; thence run easterly along the arc of said public road right of way having for its elements a central angle of 11° 21' 46", a chord bearing of S 84° 19' 07" H, chord distance of 616.17 feet for a distance of 617.72 to a point to which a radial line bears N 11° 21' 46 E; thence, departing said public road right of way line, run S12°15'0" W along a line that passes through the existing centerline of construction of Cape Coral Parkway at a distance of 273.73 feet for a distance of 500.07 feet to a point on the south line of said public road right of way to which a radial line bears N 11° 11' 35". E; thence run westerly along the arc of said curve to the left of radius 2614.79 feet and southerly line of said public road right of way having for its elements a central angle of 11° 11' 35, a chord bearing of N 84° 24' 13" W, a chord distance of 510.00 feet for a distance of 510.82 feet to a point of tangency; thence run west along said public road right of way line for a distance 694.81 feet (more or less) to a point on the southerly prolongation of the easterly boundary line of Harbor South, a Condominium filed in Condominium Plat Book 1 at page 57 as recorded in Official Record Book 302 at Pages 626 and 627 in said Public Records; Thence run northerly along said prolongation and said easterly boundary of Harbor South for a distance of 156 feet (more or less) to a point on said easterly boundary; thence run north along said easterly boundary for a distance of 45 feet (more or less) to the northeast corner of said Harbor South Condominium; thence run N 10° 44' 49" E for a distance of 101.79 feet to the Point of Beginning.

Less and except a 120 foot wide strip of land reserved for road right of way for Cape Coral Parkway being described as:

A strip of land 120 feet in width, the centerline of which is described as commencing at the southeast corner of Tract 3, Block 352 of Cape Coral Unit 7, Part 1, said plat recorded in Plat Book 24 at Pages 63 and 64 (said Tract 3 lying in Block 352 according to an affidavit recorded in Official Record Book 620 at Pages 126 and 127) in the public records of Lee County, Florida; thence run S 10° 44' 49" W for a distance of 50.89 feet to the Point of Beginning of the centerline described herein; thence run cast along said centerline, 120 feet in width (as measured on a perpendicular) for a distance of 489.91 feet to the beginning of a curve to the right of radius 3450.00 feet; thence run easterly along the arc of said curve, having for its elements a central angle of central angle of 12° 15' 00" for a distance of 737.62 feet to the end of the hercin described centerline, the westerly and easterly lines of said 120 foot wide strip of land extending and shortening from a line commencing at the southeast corner of said Tract 3, Block 352 and the northeast corner of Harbor South, a Condominium filed in Condominium Plat Book 1 at page 57 as recorded in Official Record Book 302 at Pages 626 and 627 in said Public Records and a radial line at the end of the herein described centerline.

Bearings mentioned hereinabove are based on the plat of Plat of Cape Coral, Unit 7, Part 1 as recorded in Plat Book 24 at Pages 63 and 64 of the Public Records of Lee County, Florida, showing the north right-of-way line of Cape Coral Parkway as bearing N 90° 00' 00" W.

Arthur W. Parsons, County Surveyor Professional Surveyor and Mapper

Florida Certificate No. LS-2987

Dedication No. 23255

Chk'd: A.W.P.

Octo: 11/03 030542701