
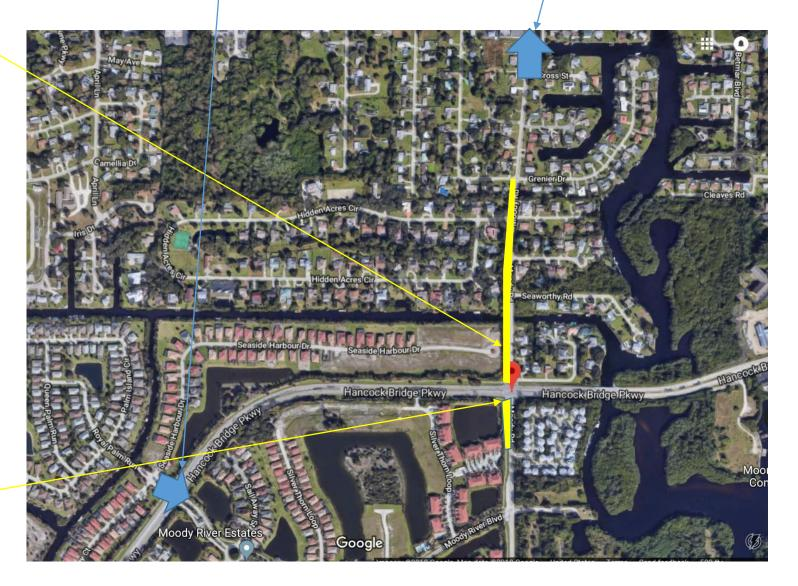
POTENITAL MOT PHASE 1 MOT2: Diverted traffic to Moody River Blvd

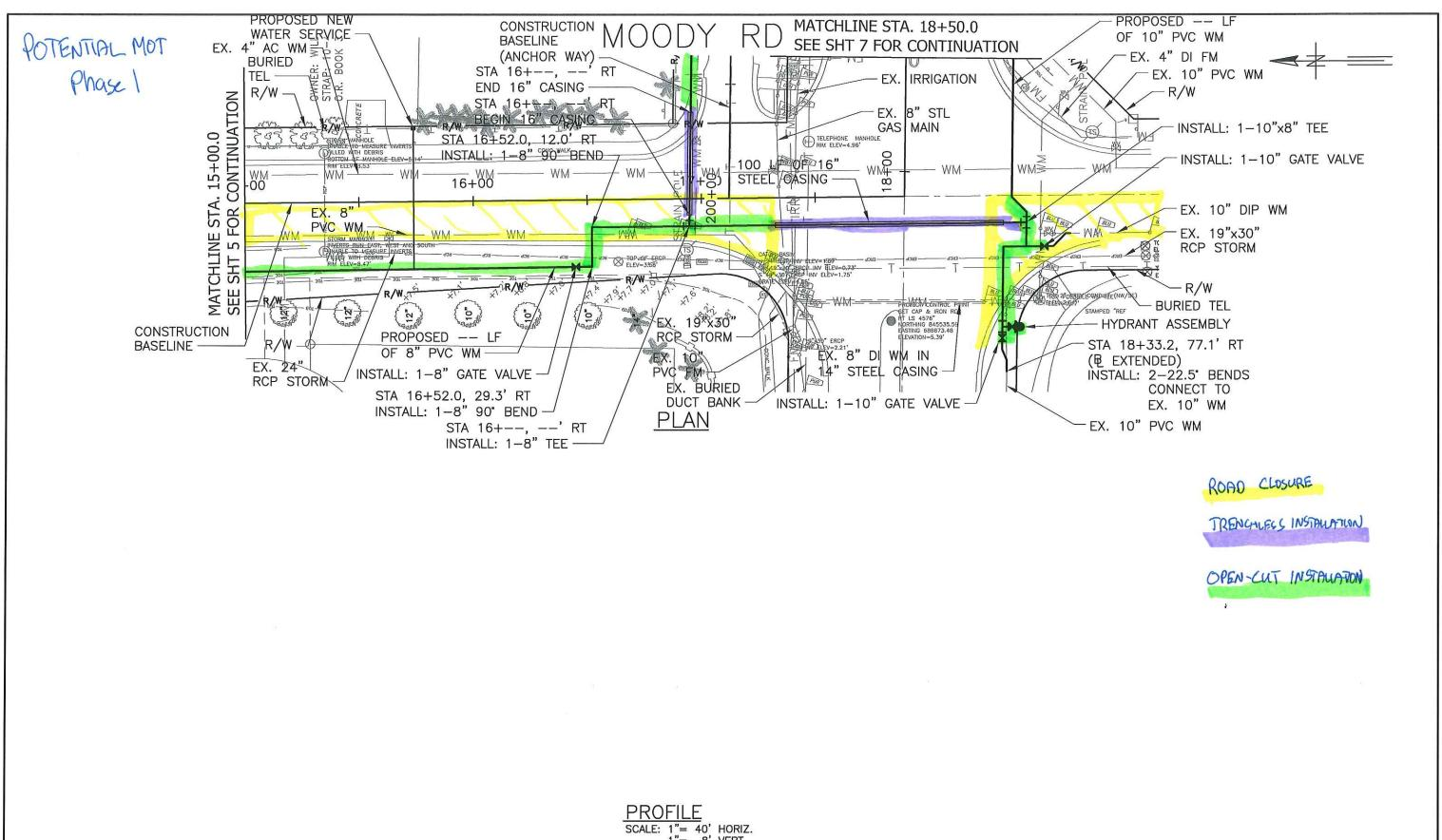
MOT1: Diverted traffic to Pondella Rd

MOT1: Southbound Moody Rd closed from Hidden Acres Circle to Handcock Bridge Parkway



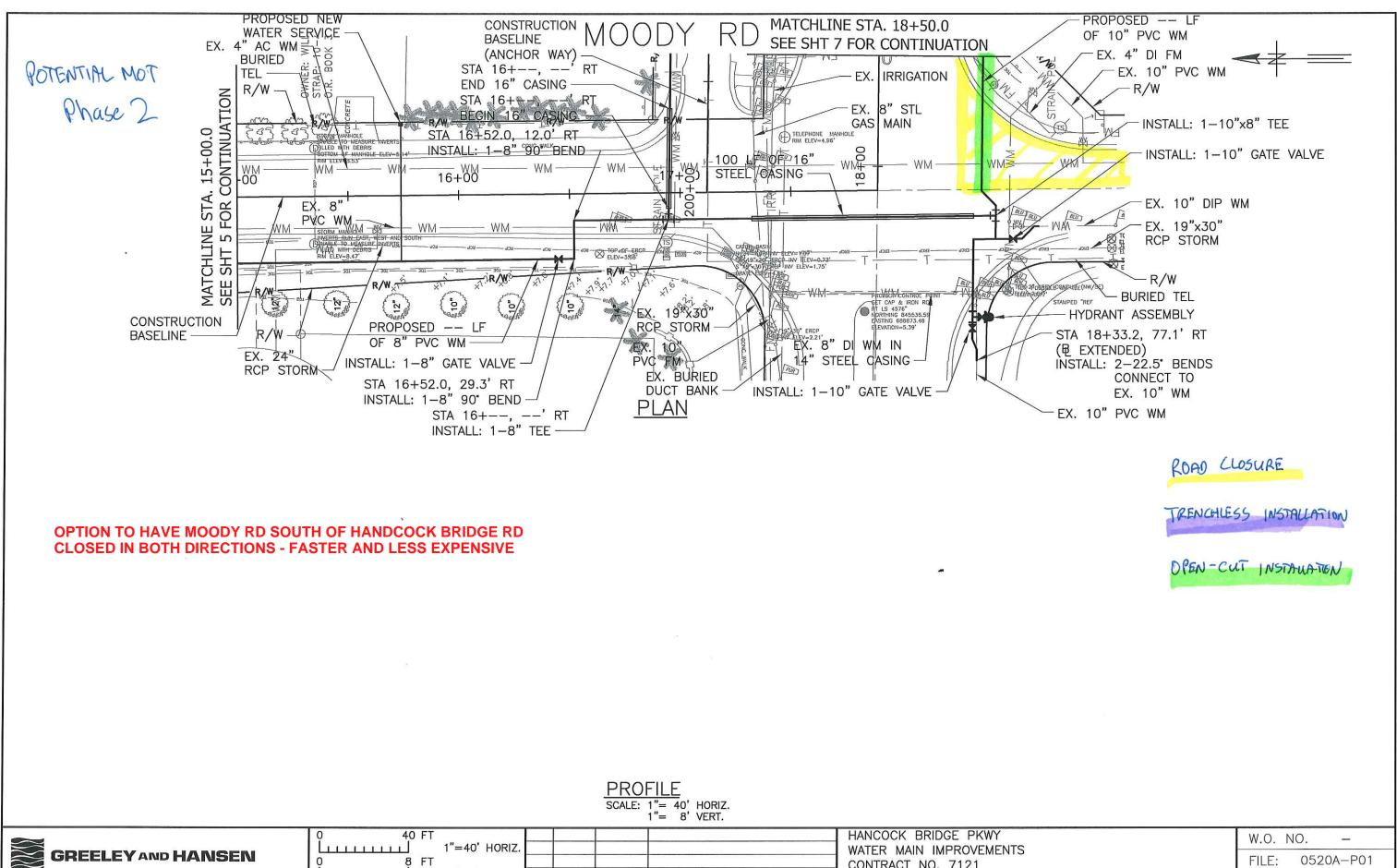
Southbound Moody Rd closed from Handcock Bridge Parkway to 950 Moody Rd



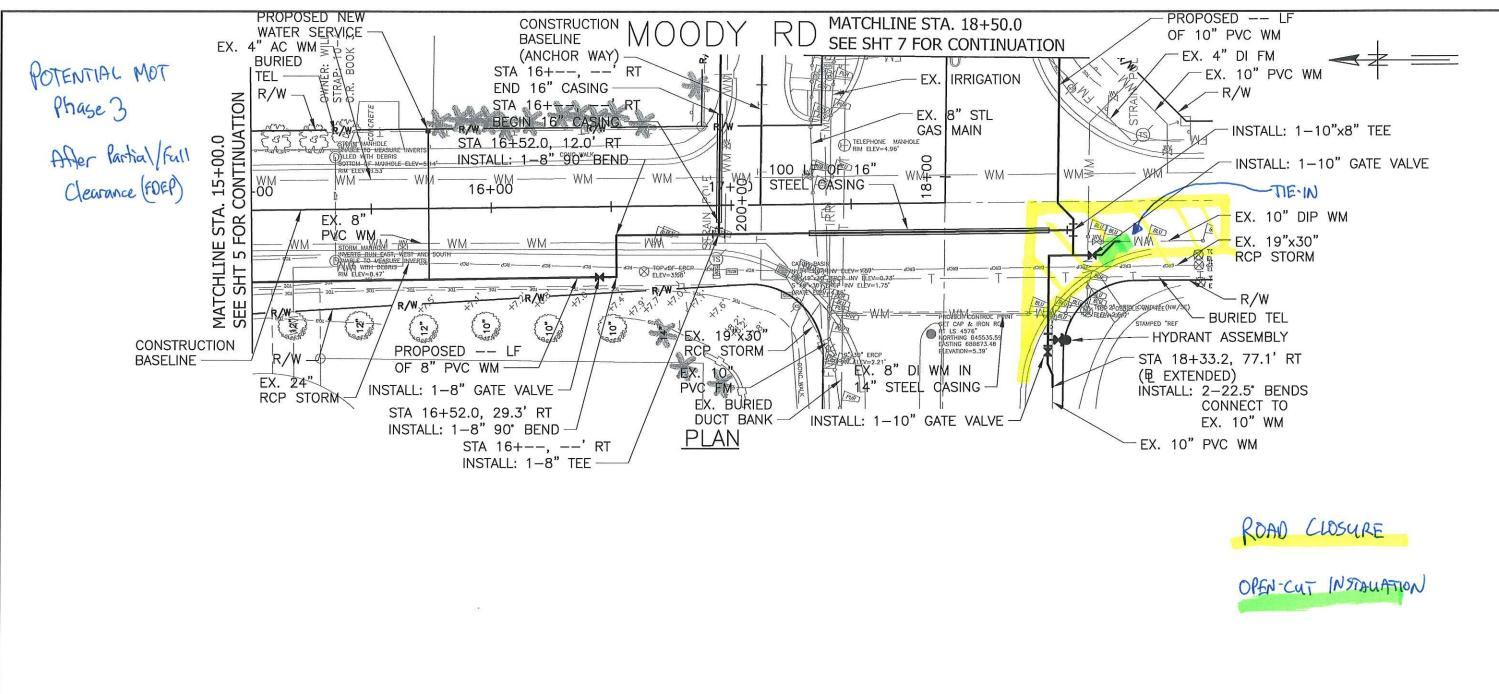


PRO	FIL	E	
SCALE:			
	1″=	8'	VERT.

GREELEY AND HANSEN	0 40 [] 0 8	FT 1"=40' HORIZ. FT 1" of LEDE			HANCOCK BRIDGE PKWY WATER MAIN IMPROVEMENTS CONTRACT NO. 7121	W.O. NO. – FILE: 0520A-P01
5260 SUMMERLIN COMMONS WAY, SUITE 302 FORT MYERS, FLORIDA 33907 CERTIFICATE OF AUTHORIZATION NO. 37	DESIGNED DRAWN CHECKED	1"=8' VERT. EJM, MSK JMW MSK	NO. DATE APPD P.E. NAME: MICHAEL S P.E. NAME: DATE:	REVISION 5. KNOWLES P.E. NO. 67489	water main – plan and profile MODDY RD STA 15+00.0 TO STA 18+50.0	NO. 6 OF DATE FEBRUARY 2018



SCALE: $1''=40'$ HORIZ. 1''=8' VERT.					
	0 40 FT 40 FT 0 8 FT 0 8 FT		HANCOCK BRIDGE PKWY WATER MAIN IMPROVEMENTS CONTRACT NO. 7121	W.O. NO. – FILE: 0520A-P01	
5260 SUMMERLIN COMMONS WAY, SUITE 302 FORT MYERS, FLORIDA 33907 CERTIFICATE OF AUTHORIZATION NO. 37	LIIIIIIII1"=8' VERT.DESIGNEDEJM, MSKDRAWNJMWCHECKEDMSK	NO. DATE APPD REVISION P.E. NAME: MICHAEL S. KNOWLES P.E. NO. 67489 P.E. NAME:	WATER MAIN – PLAN AND PROFILE MODDY RD STA 15+00.0 TO STA 18+50.0	NO. 6 OF DATE FEBRUARY 2018	



PRO	FIL	E	
SCALE:	1"= 1"=	- 1	HORIZ. VERT.

	0 40 L 0 8 L	1"=40' HORIZ. FT	NO.	DATE	APPD	F	REVISION	HANCOCK BRIDGE PKWY WATER MAIN IMPROVEMENTS CONTRACT NO. 7121 WATER MAIN – PLAN AND PROI
5260 SUMMERLIN COMMONS WAY, SUITE 302 FORT MYERS, FLORIDA 33907 CERTIFICATE OF AUTHORIZATION NO. 37	DESIGNED DRAWN CHECKED	EJM, MSK JMW MSK		. NAME		S. KNOWLES	P.E. NO. 67489	MODDY RD STA 15+00.0 TO STA 1

OPEN-CUT 1	NSTAUATION
------------	------------

	W.O. NO. –
	FILE: 0520A-P01
ROFILE	
	NO. 6 OF
18+50.0	DATE FEBRUARY 2018