NOV 07 2006

**Public Works** 

5. Meeting Date:

Commissioner

Department

8. Request Initiated:

1. Action Requested/Purpose:

Approve final acceptance, by Resolution and recording of one (1) Utility Easement, as a donation of two (2) 10" diameter master meter assemblies and a force main extension to provide potable water service, fire protection and sanitary sewer service to *Mercedes Plaza*, a recently constructed automobile dealership. This is a Developer Contributed asset project located along the east side of US 41 approximately ½ mile south of Six Mile Cypress Parkway.

2. What Action Accomplishes:

6. Agenda:

Consent

Administrative

Provides adequate utility infrastructure to support development of the subject property and complies with the Lee County Utilities Operations Manual.

7. Requirement/Purpose (specify)

Statute

S:\ENGR\W P\BLUE SHEETS-ENG\MERCEDES PLAZA FM & MM ASSEMBLIES - FA - MMM - 20061380, DOC-10/13/06 4:34 PM

**Ordinance** 

3. Management Recommendation: Approval.

4. Departmental Category: 10 – Utilities

Appeals					Divisio	η /	De	Utilities	
Public Public		2	XOther	A	pproval	By:	Joshod	M_	10-18-200k
W	alk-On					Dot	glas L.	Meurer,	
9. Background: The Board granted permission to construct on 02-21-06, Blue Sheet #20060088. The installation has been inspected for conformance to the Lee County Utilities Operations Manual. Satisfactory pressure and bacteriological testing has been completed. Record drawings have been received. Engineer's Certification of Completion has been provided—copy attached. Project Location Map—copy attached. Warranty has been provided—copy attached. Waiver of Lien has been provided—copy attached. Certification of Contributed Assets has been provided—copy attached. 100% of the connection fees have been paid. Funds are available for recording fees in account number OD5360748700.504930. SECTION 36 TOWNSHIP 45S RANGE 24E DISTRICT #5 COMMISSIONER ALBION 10. Review for Scheduling									
	Purchasing	Human		County					County Manager /
Department Director	or Contracts	Resources	Other	Attorney		Budget S	ervices		P.W. Director
Auchy Javender Date:	N/A	N/A	T. Osterhout Date: 10/18	S. Coovert Date:	Analyst  eku 10-19-06	Risk or ho	Grants [4]	Mgr.	Allula F.Lavender Date: 10/18-04
	mmission Ac	tion:		10/11/20	<u> </u>	REC'D			
	Approved					2007	00)P		ECEIVED BY
	Deferred				, ^		mg or	C	OUNTY ADMIN:
	Denied					FORM	DED TO		0 19 00 3:16 mp.
	Other						Sepm	o c	OUNTY ADMIN ()/
								1.0	DRWARDED TO

## RESOLUTION NO.

# RESOLUTION ESTABLISHING UTILITY ACCEPTANCE OF <u>DEVELOPER CONTRIBUTED ASSETS</u> IN LEE COUNTY, FLORIDA

WHEREAS, it is the desire of "SRE Florida - 1, LLC", owner of record, to make a contribution to Lee County Utilities of water facilities (two 10" diameter master meter assemblies), and sewer facilities (force main extension), serving "MERCEDES PLAZA"; and,

WHEREAS, Lee County Utilities requires proof of a Release of Lien, a Warranty (one-year) on all labor and materials, an accurate value of contributed assets, and right-of-way and/or easement-indemnity granted for all systems being contributed to Lee County Utilities; and,

WHEREAS, all of the above information has been received and approved as complete by Lee County Utilities; and,

WHEREAS, Lee County Utilities has recommended to the Board of County Commissioners that the above-named system be accepted for ownership, operation, and maintenance.

NOW, THEREFORE, BE IT RESOLVED BY THE BOARD OF COUNTY COMMISSIONERS OF LEE COUNTY, FLORIDA, that the above facilities, for a contributed value of \$21,300.00 is hereby ACCEPTED and acknowledged as an addition to Lee County Utilities.

THE FOREGOING RESOLUTION was of moved for its adoption. The motion	ffered by Commissioner	wh
moved for its adoption. The motion and, upon being	on was seconded by Commissioner ng put to a vote, the vote was	as follows:
Commissioner Bob Janes:		(1)
Commissioner Douglas St. Ce	erny:	(2)
Commissioner Ray Judah:		(3)
Commissioner Tammara Hall:		(4)
Commissioner John Albion:		(5)
DULY PASSED AND ADOPTED this	day of	, 2006.
ATTEST: CHARLIE GREEN, CLERK	BOARD OF COUNTY COMMISSIONERS OF LEE COUNTY, FLORIDA	
By: DEPUTY CLERK	By:	

APPROVED AS TO FORM

OFFICE OF COUNTY ATTORNEY

BS 20061380-UTL



DATE: 9/7/2006

Department of Lee County Utilities Division of Engineering Post Office Box 398 Fort Myers, FL 33902

Gentlemen:

This is to certify that the water distribution and sanitary sewer

located at

Mercedes Plaza

(Name of Development/Project)

was designed by me and has been constructed in conformance with:

the approved plans and the approved specifications

Upon completion of the work, we observed the following successful tests of the facilities:

Pressure Test(s) - Water Main , Bacteriological Test , TV Inspection, Mandrill - Gravity Main , Pressure Test(s) - Force Main and Lift Station Start-up

Very truly yours,

Johnson Engineering, Inc.

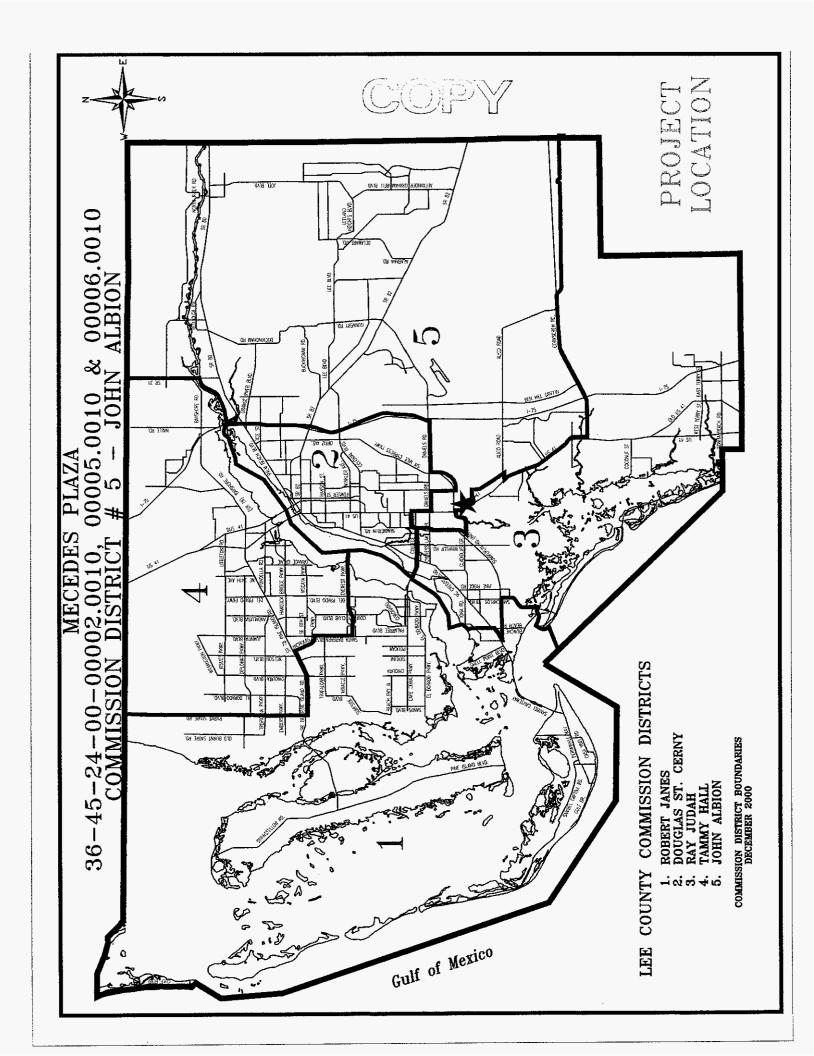
(Owner or Name of Corporation/Firm)

Signature)

<u> Qana L. Hurhe, P.E.</u>

(Name and Title)

(Seal of Engineering Firm)





# WARRANTY

THE UNDERSIGNED parties do hereby warrant and/or guaranty all work executed by the contractor on the <u>water and sewer system</u> of <u>Mercedes Plaza</u> to be free from defects in material and workmanship for a period of one (1) year from the date of acceptance by the Lee County Board of County Commissioners. The undersigned parties further agree that they will, at their own expense, repair and replace all such defective work and all other work damaged by said defective work under this Warranty-Guaranty

It is furthermore understood that the consideration for the giving of this warranty and/or guaranty is the requirement by the General Conditions and Specifications under which the contract was let that such warranty and/or guaranty would be given.

MAJ	Contracting, Inc.
(Cont	tractor/Company Name)
Mark	Justice, President
(Auth	norized Representative, Title)
BY:	MAD:
Sign	ature)
STATE OF <u>FL</u> ) ) SS:	
COUNTY OF LEE )	
	mowledged before me this 14 th day of August, 20 m to me, and who did not take an oath.
a Slef	NOTARY PUBLIC-STATE OF FLORIDA
Notary Public Signature	Anthony Stefanacci Commission # DD373721 Expires: NOV. 21, 2003
Anthony Stefanacci	Bonded Thru Atlantic Bondin, A. J.
Printed Name of Notary Public	
	(Notary Seal & Commission Number)

LEE COUNTY
SOUTHWEST FLORIDA
(Forms - Warranty - Revised 04/2003)



# WAIVER AND RELEASE OF LIEN UPON FINAL PAYMENT

The undersigned lienor, in consideration of the final payment in the amount of <a href="Twenty-one Thousand Three Hundred Dollars and zero cents(\$21,300.00">Twenty-one Thousand Three Hundred Dollars and zero cents(\$21,300.00")</a> hereby waivers and releases its lien and right to claim a lien for labor, services, or materials furnished to <a href="SRE Florida, LLC">SRE Florida, LLC</a> on the job of <a href="Mercedes Plaza">Mercedes Plaza</a> to the following described property:

Mercedes Plaza	water distribution and sanitary sewer systems
(Name of Development/Project)	(Facilities Constructed)
15461 S Tamiami Trail Ft Myers, FL 33912	36-45-24-00-00002,0010 and -00005,0010, -0006,0010
(Location)	(Strap # or Section, Township & Range)
Dated on: October 12, 2006	
MAD	<del></del>
By: ///	MAJ Contracting, Inc.
(Signature of Authorized Representative)	(Name of Firm or Corporation)
By: Mark Justice	10920 Wiles Rd.
(Print Name of Authorized Representative)	(Address of Firm or Corporation)
Title: President	Coral Springs, FL 33076-
	(City, State & Zip Of Firm Or Corporation)
	(c.,, t cp c. c., c.,)
Phone #: (954)344-4330 Ext.	Fax#: (954)344-4220
STATE OF <u>FL</u> ) ) SS:	
COUNTY OF LEE )	
)	
The foregoing instrument was signed and acknowled	lged before me this 12 th day of October, 2006 by
Mark Justice who is personally known to me -	, and who did not take an oath.
NOTARY PUBLIC-STATE OF FLORIDA	
Anthony Stefanacci Commission #DD373721 Expires: NOV. 21, 2008  (Notar	ash
Expires: NOV. 21, 2008 (Notar	y Public Signature)
Bonded Thru Atlantic Bonding Co., Inc.	2 - more Originality
	ny Stefanacci
(Notary Seal & Commission Number) (Printed	d Name of Notary Public)



# **CERTIFICATION OF CONTRIBUTORY ASSETS**

PROJECT NAME:	Mercedes Plaza
STRAP NUMBER:	36-45-24-00-00002.0010 , 36-45-24-00-00005.0010 and 36-45-24-00-00006.0010
LOCATION:	15461 S Tamiami Trail Ft Myers, FL 33912
OWNER'S NAME: (as shown	on Deed) SRE Florida, LLC
OWNER'S ADDRESS:	5401 E Independence Blvd.
OWNER'S ADDRESS:	Charlotte,NC 28212-

TYPE UTILITY SYSTEM: POTABLE WATER

(Please provide separate 'Certifications' for potable water, sanitary sewer and effluent reuse facilities.)

# DESCRIPTION AND COST OF MATERIAL, LABOR, AND SERVICES

Please list each element of the system from the drop-down list provided.

(If more space is required, use additional forms(s).

ITEM	SIZE	QUANTITY	UNIT	UNIT COST	TOTAL
TAPPING SLEEVE W/VALVE WATER MAIN	8" x 8"	1.0	EA	\$1,750.00	\$1,750.00
CL-50 DIP WATER MAIN	10"	45.0	LF	\$15.00	\$675.00
ASSORTED FITTINGS WATER MAIN	10"	1.0	LS	\$750,00	\$750,00
SINGLE WATER SERVICE/COMPLETE WATER MAIN	10"	2.0	EA	\$5,000.00	\$10,000.00
CL-50 DIP WATER MAIN	8"	5.0	LF	\$12.00	\$60.00
	<u> </u>				
		1			·
	<del></del>				<del></del>
	<del>                                     </del>				
	1	† · · · · · · · · · · · · · · · · · · ·			<del></del>
	<u> </u>	<u> </u>			
	<del> </del>				······································
·	<del></del>	1			<del></del>
	<del> </del>	<del> </del>		· · · · · · · · · · · · · · · · · · ·	
	<del> </del>				
	<del> </del>				
				<del></del>	······································
TOTAL	1	<del>  </del>			\$13,235.00



LEE COUNTY
SOUTHWEST FLORIDA
Contractor's Certification of Contributory Assets – Form (June2004)

I do hereby certify that the quantities of material and services described above are a true and accurate representation of the as-installed cost of the system being contributed to Lee County and corresponds with the record drawings.

	CERTIFYING:
	x-MAT
	(Signature of Certifying Agent)
	Mark Justice, President
	(Name & Title of Certifying Agent)
	MAJ Contracting, inc.
	(Name of Firm or Corporation)
	10920 Wiles Rd.
	(Address of Firm or Corporation)
	Ft Myers, FL 33076 -
STATE OF <u>FL</u> ) ) SS:	
COUNTY OF LEE )	
The foregoing instrument was signed and	acknowledged before me this 12 th day of October, 2006 by Mark
Justice who is personally known to me-	
a. Act	
Notary Public Signature	NOTARY PUBLIC-STATE OF FLORIDA Anthony Stefanacci
Anthony Stefanacci	Anthony Stefanacci Commission # DD373721
Printed Name of Notary Public	Expires: NOV. 21, 2008 Bonded Thru Atlantic Bonding Co., Inc.
20373721	Bonded Infu Atlantic Boltung Co., Mc.
Notary Commission Number	(NOTARY SEAL)
	(- · · · - · · · · · · · · · · · · · · ·



# **CERTIFICATION OF CONTRIBUTORY ASSETS**

PROJECT NAME:	Mercedes Plaza
STRAP NUMBER:	36-45-24-00-00002.0010, 36-45-24-00-00005.0010 and 36-45-24-00-00006.0010
LOCATION:	15461 S Tamiami Trail Ft Myers, FL 33912
OWNER'S NAME: (as shown	on Deed) SRE Florida, LLC
OWNER'S ADDRESS:	5401 E Independence Bivd.
OWNER'S ADDRESS:	Charlotte, NC 28212-

TYPE UTILITY SYSTEM: Sanitary Sewer (Please provide separate 'Certifications' for potable water, sanitary sewer and effluent reuse facilities.)

# DESCRIPTION AND COST OF MATERIAL, LABOR, AND SERVICES

Please list each element of the system from the drop-down list provided. (If more space is required, use additional forms(s).

ITEM	SIZE	QUANTITY	UNIT	UNIT COST	TOTAL
HDPE SDR-11 CASING	10"	198.0	LF	\$20.00	\$3,960.00
HDPE SDR-11 FORCE MAIN	4"	241.0	LF	\$5.00	\$1,205.00
PLUG VALVE FORCE MAIN	4"	2.0	EA	\$450.00	\$900.00
ASSORTED FITTINGS FORCE MAIN	4"	1.0	LS	\$500.00	\$500.00
TAPPING SLEEVE W/VALVE	4" x 4"	1.0	EA	\$1,500.00	\$1,500.00
	<del></del>				
	·				
	·				·
TOTAL					\$8,065.00

	aterial and services described above are a true and accurate a system being contributed to Lee County and corresponds with the
record drawings.	
•	CORPTION DIA AT ALL
	CERTIFYING
	x //////
	(Signature of Certifying Agent)
	Mark Justice, President
	(Name & Title of Certifying Agent)
	MAJ Contracting, inc.
	(Name of Firm or Corporation)
	10920 Wiles Rd.
	(Address of Firm or Corporation)
	Ft Myers, FL 33076 -
STATE OF <u>FL</u> ) ) SS:	
COUNTY OF LEE )	
The foregoing instrument was signed and a	cknowledged before me this 30 th day of August, 2006 by Mark
Justice who is personally known to me	, and who did not take an oath.
a Later	
Notary Public Signature	NOTARY PUBLIC-STATE OF FLORIDA
	Anthony Stefanacci Commission #DD373721
Anthony Stefanacci	Expires: NOV. 21, 2008
Printed Name of Notary Public	Tonded Thru Atlantic Bonding Co., Inc.
DD 373721	
Notary Commission Number	(NOTARY SEAL)

# 

# FLORIDA DEPARTMENT OF REVENUE

ÎNET
# IN Hills
T14 177 T

FDOR10240300 DR-219

Ш	RETURN FOR TRAIN	NSTRUCTIONS BEFO			R. 07/98
		r numbers as shown below		er numbers as shown below.	
1.	Parcel Identification Number (If Parcel ID not available	4 5 6 7 8 9	_ ———		
	please call County Property Appraiser's Office)	3645240000	0020010;	50010;6	
2.	Mark (x) all Multi-parcel	Transaction is a split or cutout from		Property was improved with building(s) at time	
_	that apply transaction? →	another parcel? 20061380	SRE	of sale/transfer? → L FLORIDA-1, LLC	
3.	Last First	MI	Co	rporate Name (if applicable)	
_=	Mailing Address	CHARLOTTE	NC State	Zip Code Phone No.	
	<b>יינוראל המייצטערוויי</b>			Zip Code Phone No.  BD. OF CO. COMMISS	SIONERS
4.	Grantee (Buyer): Last First	MI		rporate Name (if applicable)	
_	P. O. BOX 398	FT. MYERS	FL	33902 (239)47981	81
5.	Mailing Address Date of Sale/Transfer	City Sale/Transfer Price	State	Zip Code Phone No.	
	Month Day / 2006 \$ [Red	sund to the nearest dollar.	ackslash	Property Located In Lee	
6.	Type of Document Contract/Agreement Cothe	7. Are any mortga	ages on the propert	y? If "Yes", YES	/ <b>x</b> NC
	Warranty Deed  Ouit Claim Deed	outstanding mo (Round to the nearest of	ortgage balance: dollar.)		. 00
8.	To the best of your knowledge, were there unusual circ such as: Forced sale by court order? Forcelosure pendin	g? Distress Sale? Title de	to the sale/transfer efects? Corrective I	Deed? Mineral rights?	 
	Sale of a partial or undivided interest? Related to seller by	y blood or marriage.		YES	] / <u>  ~  </u> NC
9.	Was the sale/transfer financed? YES / NO	If "Yes", please indicate	type or types of fina	ancing:	
	Conventional Seller Provided	Agreement or Contract for Deed	Other		
10.	Property Type: Residential Commercial Industrial		utional/ laneous Govern	ment Vacant Acreage T	îmeshare
	Mark (x) all that apply				
11.	To the best of your knowledge, was personal property	YES / X	NO \$		Cents
	included in the sale/transfer? If "Yes", please state the amount attributable to the personal property. (Round to the	ne nearest dollar.)	\$		
12.	Amount of Documentary Stamp Tax		<b>→</b>	J└─ <b>∮</b> ──	<u>. [7</u> 0_
13.	If <u>no tax</u> is due in number 12, is deed exempt from Docum	nentary Stamp Tax under	s. 201.02(6), Florid	a Statutes? YES	] / [NC
	Under penalties of perjury, I declare that I have read than the taxpayer, his/her declarations based of all	the foregoing return and	that the facts state	d in it are true. If prepared by some	one other
	Signature of Grantor or Grantee or Agent		lei has arry kriowie	Date 10/18	100
4	WARNING: FAILURE TO FILE THIS RETURN OR ALTERNATIVE FO	ORM APPROVED BY THE DEPAR	TMENT OF REVENUE S		DDITION TO ANY
	OTHER PENALTY IMPOSED BY THE REVENUE LAW OF FLORIDA				
	To be completed by the Clerk of the Circui	t Court's Office		Clerks Date Stamp	
	This copy to Property Appraiser				
(	D. R. Book				
	and				
Pa	age Number				
F	and ile Number				
Da	te Recorded / / / / / / / / / / / / / / / / / /				
ı	Month Day Year				

Day

2. Mark (x) all

# FLORIDA DEPARTMENT OF REVENUE

RETURN FOR TRANSFERS OF INTEREST IN REAL PROPERTY (PLEASE READ INSTRUCTIONS BEFORE COMPLETING)

Transaction is a split

or cutout from



Property was improved

with building(s) at time

FDOR10240300 DR-219 R. 07/98

Enter numbers as shown below.

If typing, enter numbers as shown below.

 Parcel Identification Number (If Parcel ID not available please call County Property Appraiser's Office)

Multi-parcel

Month

Day

O 1 2 3 4 5 6 7 8 9

0123456789

36452400000020010;50010;6

	EASEM		BS	another parcel? 20061380	·	SRE	of sale/tran		~
3.	Grantor (Seller): Last 5401 E INDEPEN	NDENCE BL	First	CHARLOTTE			oorate Name (if a 28212		<u></u>
4.	Grantee (Buyer):	Address OSTERHOU:		City AS AGENT:	FOR L		BD. OF C		SSIONERS
	P. O. BO	X 398	First	FT. MYERS		FL Corp	oorate Name (if a	2394791	8181
5.		Address 2006	\$	City Sale/Transfer Price \$10		State	Property		nty Code
	Month Day	Year	(F	tound to the nearest dol	lar.)	. 0	U Located Ir	,	
6.	for	ontract/Agreement r Deed	× Oth	ner 7. Are any mor outstanding			? If "Yes",	YES	× NC
	Deed	uit Claim eed		(Round to the neare	st dollar.)	\$			. 0 0
8.	To the best of your knowle such as: Forced sale by cou Sale of a partial or undivided	urt order? Foreclosi	ıre pendi	ng? Distress Sale? Title	ns to the sale defects? Co	e/transfer orrective De	eed? Mineral righ	nts? YES	× NC
9.	Was the sale/transfer finance	ed? YES	× NO	) If "Yes", please indica	ite type or ty	pes of final	ncing:		
	Conventional	Seller Provided		Agreement or Contract for Deed	d	Other			
10	Property Type: Residentia Mark (x) all that apply	al Commercial	Industria		stitutional/ scellaneous	Governn	nent Vacant	Acreage	Timeshare
	. To the best of your knowle included in the sale/transfer? amount attributable to the post. Amount of Documentary Sta	? If "Yes", please sta ersonal property. (F	ate the		× <sub>NO</sub> \$	\$ \$	0.70	ı	. 0 0
13	Under penalties of perjuthan the taxpayer, his/h Signature of Grantor or WARNING: FAILURE TO FILE OTHER PENALTY IMPOSED B	ury, I declare that I is er declaration is bath Grantee or Agent THIS RETURN OR ALTE	nave lead sed diva	d the foregoing return a Il information of which to ORM APPROVED BY THE DEF	d that the fa e/he/ has an	acts stated ny knowled	in it are true. If p ge.	Date 10/1	8/06
	To be completed by	y the Clerk of th		Clerks Date Stamp					
	This copy	to Departmen	t of Re	venue					
P	O. R. Book and lage Number and File Number atte Recorded								

TO: RECORDERS OFFICE

PLEASE PUT MY NAME ON THE ATTENTION LINE:

Sue Gulledge

**CHARGE TO: LEE COUNTY UTILITIES -LCU 500283** 

ACCOUNT NO. OD5360748700.504930

THANK YOU.

# **FOR UTILITIES USE ONLY:**

BLUE SHEET NO. 20061380-UTL

PROJECT NAME: MERCEDES PLAZA

**EASEMENT NAME: SRE FLORIDA-1, LLC** 

This Instrument Prepared By: Lee County Utilities 1500 Monroe Street - 3<sup>rd</sup> Floor Fort Myers, Florida 33901

Strap Number(s):

36-45-24-00-00002.0010 36-45-24-00-00005.0010 36-45-24-00-00006.0010

### LCU 500283

(THIS SPACE RESERVED FOR RECORDING)

# **GRANT OF PERPETUAL PUBLIC UTILITY EASEMENT**

THIS INDENTURE is made and entered into this \_\_\_\_ day of \_\_\_\_ 2006, by and between "SRE FLORIDA – 1, LLC" Owner, hereinafter referred to as GRANTOR(S), and "LEE COUNTY", a political subdivision of the State of Florida, hereinafter referred to as GRANTEE.

# WITNESSETH:

- 1. For and in consideration of the sum of TEN DOLLARS (\$10.00) and other good and valuable consideration, the receipt of which is hereby acknowledged and accepted, GRANTOR hereby grants, bargains, sells and transfers to the GRANTEE, its successors and assigns, a perpetual public utility easement situated in Lee County, Florida, located and described as set forth in Exhibit "A", attached hereto and made a part hereof.
- 2. GRANTEE, its successors, appointees and assigns, are granted the right, privilege, and authority to construct, replace, renew, extend and maintain a wastewater collection and/or water distribution system, together with, but not limited to, all necessary service connections, manholes, valves, fire hydrants, lift stations and appurtenances, to be located on, under, across and through the easement which is located on the property described (Exhibit "A"), with the additional right, privilege and authority to remove, replace, repair and enlarge said system, and to trim and remove roots, trees, shrubs, bushes and plants, and remove fences or other improvements which may affect the operation of lines, mains and/or utility facilities.

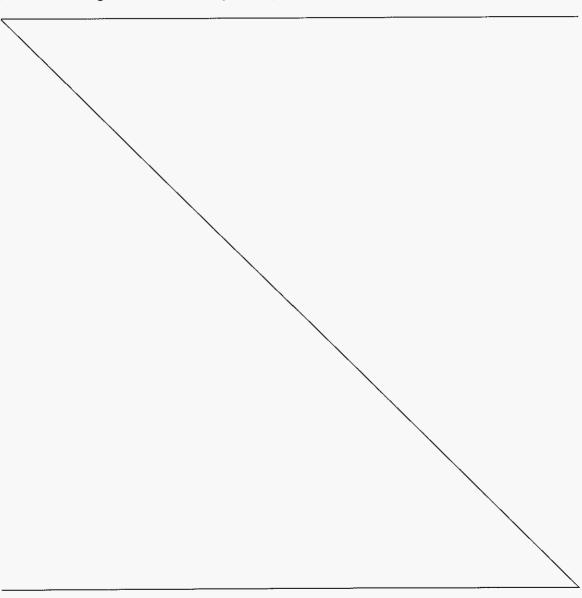
BS 20061380-UTL

LEE COUNTY
SOUTHWEST FLORIDA
Perpetual Public Utility Easement - County Attorney Approved for use 02-27-04

- 3. The public utility easement will not be limited to any particular diameter size or type and/or number of connections to other water/sewer mains for providing water/sewer service to this and any adjacent properties. The total area of this public utility easement is reserved for utility lines, mains, or appurtenant facilities and for any landscaping (excluding trees), walkways, roadways, drainage ways, or similar uses. Houses, fences, buildings, carports, garages, storage sheds, overhangs, or any other structures or portions of structures may not be constructed on or placed within this easement at anytime, present or future, by GRANTOR, or its heirs, successors or assigns.
- 4. Title to all utilities constructed and/or placed hereunder by GRANTEE or its agents will remain in the GRANTEE, GRANTEE's successors, appointees, and/or assigns.
- 5. Subject to any pre-existing easements for public highways or roads, railroads, laterals, ditches, pipelines and electrical transmission or distribution lines and telephone and cable television lines covering the land herein described, GRANTOR(S) covenant that they are lawfully seized and possessed of the described real property (Exhibit "A"), have good and lawful right and power to sell and convey it, and that the said property is free from any and all liens and encumbrances, except as herein stated, and accordingly, GRANTOR(S) will forever defend the right, title and terms of this said easement and the quiet possession thereof by GRANTEE against all claims and demands of all other entities.
- 6. GRANTOR(S), its heirs, successors or assigns, agrees to assume all liability for any consequential damages to any houses, fences, buildings, carports, garages, storage sheds, overhangs, or any other structures or portions of structures subsequently constructed by GRANTOR(S) in violation of paragraph 3. within the above easement, which result from the required activities of the GRANTEE for any construction, maintenance or repairs to the utilities located within the above-described easement.
- 7. GRANTEE will be liable for money damages in tort for any injury to or loss of property, personal injury, or death caused by the negligent or wrongful act(s) or omission(s) of any official or employee of the GRANTEE while acting within the scope of the official's or employee's office or employment under circumstances in which a private person would be found to be liable in accordance with the general laws of the State of Florida, and subject to the limitations as set out in Section 768.28, Florida Statutes, as it may be revised, amended or renumbered from time to time.
- 8. GRANTEE will have reasonable right of access across GRANTOR's property for the purposes of reaching the described easement (Exhibit "A") on either paved or unpaved surfaces. Any damage to GRANTOR's property or permitted improvements thereon as the result of such access to the described easement or the construction, maintenance, or repairs located within the described easement shall be restored by GRANTEE, to the condition in which it existed prior to the damage, as is reasonably practicable.

- 9. By acceptance of this easement, the GRANTEE assumes no responsibility for ownership or maintenance of any associated roads. The easement is strictly for utility purposes.
- This easement will be binding upon the parties hereto, their successors 10. in interest and any assigns.

(Balance of Page Left Intentionally Blank)



**IN WITNESS WHEREOF**, the GRANTOR has caused this document to be signed on the date and year first above written.

[1st Witness' Signature]  STACEY BARRET  [Type or Print Name]  Muter Alexander  [2nd Witness' Signature]  ANITA LEADER	BY: -	[Signature Grantor's/Owner's] David P. Cosper [Type or Print Name] Vice President [Title]							
[Type or Print Name]									
COUNTY OF Mec Klenburg	STATE OF FLORIDA NORTH CAPOLINA  COUNTY OF Mecklenburg  The foregoing instrument was signed and acknowledged before me this 22  day of September 20% by who produced the following as identification								
		or is personally know to me,							
OUBLIC S	Signature of Notary]  Slenda - Hows/  [Typed or Printed Name]								
My commission expires 05/19/2010									

Approved and accepted t	or and on behalf of Lee County, Florida, this	_				
day of	, 2006.	-				
ATTEST: CHARLIE GREEN, CLERK	BOARD OF COUNTY COMMISSIONERS OF LEE COUNTY, FLORIDA					
BY:	BY:					
Deputy Clerk	Tammara Hall, Chairwoman					
	APPROVED AS TO FORM					
	BY:					
	Office of the County Attorney Scott S. Coovert, Esquire					

A TRACT OR PARCEL OF LAND LYING IN SECTION 36, TOWNSHIP 45 SOUTH, RANGE 24 EAST, LEE COUNTY, FLORIDA, DESCRIBED AS FOLLOWS:

COMMENCING AT AN INTERSECTION OF THE NORTH LINE OF THE SOUTH HALF (S-1/2) OF THE NORTHWEST QUARTER (NW-1/4) OF SAID SECTION 36 WITH THE EASTERLY RIGHT-OF-WAY LINE OF TAMIAMI TRAIL (US 41) (SR 45) (200.00 FEET WIDE); THENCE RUN S31°36'06"E ALONG SAID EASTERLY RIGHT-OF-WAY LINE FOR 69.96 FEET TO THE POINT OF BEGINNING.

FROM SAID POINT OF BEGINNING RUN N58°23'54"E FOR 10.00 FEET; THENCE RUN S31°36'06"E FOR 20.00 FEET; THENCE RUN S58°23'54"W FOR 10.00 FEET TO AN INTERSECTION WITH SAID EASTERLY RIGHT-OF-WAY LINE; THENCE RUN N31°36'06"W ALONG SAID EASTERLY RIGHT-OF-WAY LINE FOR 20.00 FEET TO THE POINT OF

CONTAINING 200 SQUARE FEET, MORE OR LESS.

BEARINGS HEREINABOVE MENTIONED ARE BASED ON THE EASTERLY RIGHT-OF-WAY LINE OF TAMIAMI TRAIL TO BEAR S 31° 36' 06" E.

# NOTES:

044718-SEE-034115\\cue-sk-desc-100906.dwg (LEGAL) kii Oct 10, 2006 - 9:18an

- THIS SKETCH DOES NOT MAKE ANY REPRESENTATION AS TO ZONING OR DEVELOPMENT RESTRICTIONS ON THE SUBJECT PARCEL.
- POC = POINT OF COMMENCEMENT.
- POB = POINT OF BEGINNING.
- DESC = DESCRIPTION L.C.U.E. = LEE COUNTY UTILITY EASEMENT
- OR = OFFICIAL RECORDS BOOK 6.
- PG = PAGE
- PARCEL SUBJECT TO EASEMENTS AND 8. RESTRICTIONS OF RECORD.
- SKETCH ATTACHED.

THIS IS NOT A SURVEY

MICHEAL W. NORMAN (FOR THE FIRM LB-642) PROFESSIONAL SURVEYOR AND MAPPER

FLORIDA CERTIFICATE NO. 4500

DATE SIGNED:

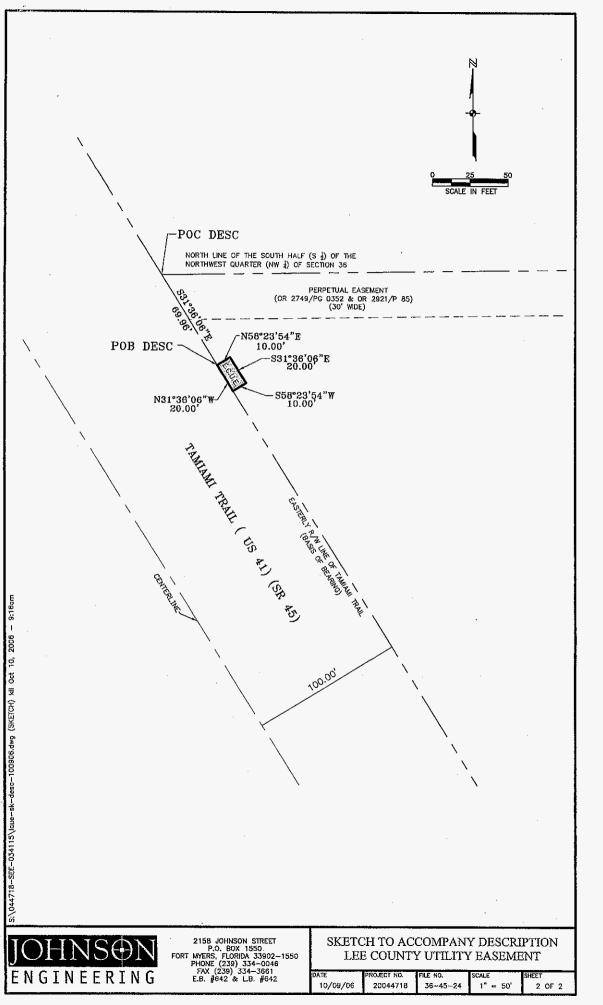
NOT VALID WITHOUT THE SIGNATURE AND THE ORIGINAL RAISED SEAL OF A FLORIDA LICENSED SURVEYOR AND MAPPER AND NOT VALID WITHOUT SHEET 2.

OCT 1 0 2006

2158 JOHNSON STREET P.O. BOX 1550 FORT MYERS, FLORIDA 33902--1550 PHONE (239) 334--0046 FAX (239) 334-3661 E.B. #642 & L.B. #642

LEGAL DESCRIPTION LEE COUNTY UTILITY EASEMENT

ROJECT NO: FILE NO. 10/09/06 20044718 1\* = 50' 1 OF 2 36-45-24



### LEE COUNTY UTILITY EASEMENT LYING IN SECTION 36, TOWNSHIP 45 SOUTH, RANGE 24 EAST, LEE COUNTY, FLORIDA

A TRACT OR PARCEL OF LAND LYING IN SECTION 36, TOWNSHIP 45 SOUTH, RANGE 24 EAST, LEE COUNTY, FLORIDA, DESCRIBED AS FOLLOWS:

COMMENCING AT AN INTERSECTION OF THE NORTH LINE OF THE SOUTH HALF (S-1/2) OF THE NORTHWEST QUARTER (NW-1/4) OF SAID SECTION 36 WITH THE EASTERLY RIGHT-OF-WAY LINE OF TAMIAMI TRAIL (US 41) (SR 45) (200.00 FEET WIDE); THENCE RUN S31°36'06"E ALONG SAID EASTERLY RIGHT-OF-WAY LINE FOR 654.60 FEET TO

FROM SAID POINT OF BEGINNING RUN N58°23'54"E FOR 13.57 FEET; THENCE RUN \$73°05'10"E FOR 31.87 FEET; THENCE RUN S16°54'50"W FOR 20.00 FEET; THENCE RUN N73°05'10"W FOR 23.84 FEET; THENCE RUN S58°23'54"W FOR 3.91 FEET TO AN INTERSECTION WITH SAID EASTERLY RIGHT-OF-WAY LINE; THENCE RUN N31°36'06"W ALONG SAID EASTERLY RIGHT-OF-WAY LINE FOR 19.27 FEET TO THE POINT OF BEGINNING. CONTAINING 726 SQUARE FEET, MORE OR LESS.

BEARINGS HEREINABOVE MENTIONED ARE BASED ON THE EASTERLY RIGHT-OF-WAY LINE OF TAMIAMI TRAIL TO BEAR S 31° 36' 06" E.

# NOTES:

- BEARINGS SHOWN HEREON ARE BASED ON THE EASTERLY RIGHT-OF-WAY LINE OF TAMIAMI TRAIL TO BEAR S 31° 36' 06" E.
- THIS SKETCH DOES NOT MAKE ANY REPRESENTATION AS TO ZONING OR DEVELOPMENT RESTRICTIONS ON THE SUBJECT PARCEL.
- POC = POINT OF COMMENCEMENT. POB = POINT OF BEGINNING.

- DESC = DESCRIPTION
  L.C.U. = LEE COUNTY UTILITY
- OR = OFFICIAL RECORDS BOOK PG = PAGE
- PARCEL CONTAINS 726 SQUARE FEET MORE OR LESS.
- PARCEL SUBJECT TO EASEMENTS AND RESTRICTIONS OF RECORD.
- SKETCH ATTACHED.

# THIS IS NOT A SURVEY

FRANCES L. SUMMERALL (FOR THE FIRM LB-642)
PROFESSIONAL SURVEYOR AND MAPPER
FLORIDA CERTIFICATE NO. 5652 FLORIDA CERTIFICATE, NO. 5652

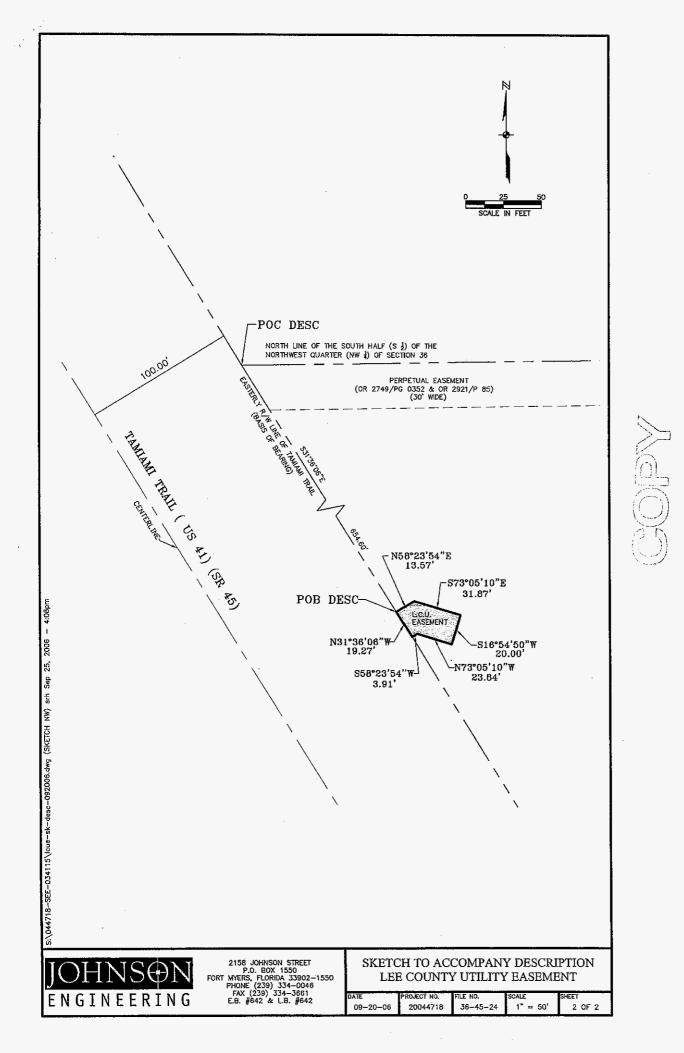
9-25-04 DATE SIGNED: NOT VALID WITHOUT THE SIGNATURE AND THE ORIGINAL RAISED SEAL OF A FLORIDA LICENSED SURVEYOR AND MAPPER AND NOT VALID WITHOUT SHEET 2.

ENGINEERING

2158 JOHNSON STREET P.O. BOX 1550 FORT MYCERS, FLORIDA 33902--1550 PHONE (239) 334-0046 FAX (239) 334-3661 E.B. #642 & L.B. #642

LEGAL DESCRIPTION LEE COUNTY UTILITY EASEMENT

20044718 36-45-24 1" = 50' 1 OF 2 09-20-06



### LEE COUNTY UTILITY EASEMENT LYING IN SECTION 36, TOWNSHIP 45 SOUTH, RANGE 24 EAST, LEE COUNTY, FLORIDA

A TRACT OR PARCEL OF LAND LYING IN SECTION 36, TOWNSHIP 45 SOUTH, RANGE 24 EAST, LEE COUNTY, FLORIDA, DESCRIBED AS FOLLOWS:

COMMENCING AT AN INTERSECTION OF THE NORTH LINE OF THE SOUTH HALF (S-1/2) OF THE NORTHWEST QUARTER (NW-1/4) OF SAID SECTION 36 WITH THE EASTERLY RIGHT-OF-WAY LINE OF TAMIAMI TRAIL (US 41) (SR QUARTER (NW-1/4) OF SAID SECTION 30 WITH THE EASTERLY RUGHT-OF-WAY LINE FOR 1459,24 FEET TO AN INTERSECTION WITH THE CENTERLINE OF A 50.00 FOOT WIDE INGRESS/EGRESS EASEMENT AS RECORDED IN OFFICIAL RECORDS BOOK 1816, PAGE 459 PUBLIC RECORDS, LEE COUNTY, FLORIDA; THENCE RUN ALONG SAID CENTERLINE THE FOLLOWING COURSES: N58°23'54"E FOR 48.00 FEET TO A POINT OF CURVATURE: NORTHEASTERLY ALONG THE ARC OF SAID CURVE TO THE LEFT OF RADIUS 100.00 FEET (DELTA 30°00'00") (CHORD BEARING N43°23'54"E) (CHORD 51.76 FEET) FOR 52.36 FEET TO A POINT OF TANGENCY; N28°23'54"E FOR 186.41 FEET TO A POINT OF CURVATURE; NORTHEASTERLY ALONG THE ARC OF SAID CURVE TO THE RIGHT OF RADIUS 100,00 FEET (DELTA 30°00'00") (CHORD BEARING N43°23'54"E) (CHORD 51.76 FEET) FOR 52.36 FEET TO A POINT OF TANGENCY; N58°23'54"E FOR 71.44 FEET; THENCE DEPARTING SAID CENTERLINE RUN N31°36'06"W FOR 25.00 FEET TO AN INTERSECTION WITH THE NORTHERLY LINE OF SAID EASEMENT AND THE POINT OF BEGINNING. FROM SAID POINT OF BEGINNING RUN N66°09'54"W FOR 21.25 FEET; THENCE RUN N23°50'06"E FOR 20.00 FEET; THENCE RUN S66°09'54"E FOR 19.28 FEET; THENCE RUN N60°20'25"E FOR 31.44 FEET; THENCE RUN S32°53'26"E FOR

11.91 FEET TO AN INTERSECTION WITH SAID NORTHERLY LINE; THENCE RUN S58°23'54"W ALONG SAID LINE FOR 47.04 FEET TO THE POINT OF BEGINNING.

CONTAINING 897 SQUARE FEET, MORE OR LESS.

BEARINGS HEREINABOVE MENTIONED ARE BASED ON THE EASTERLY RIGHT-OF-WAY LINE OF TAMIAMI TRAIL TO BEAR S 31° 36' 06" E.

# NOTES:

23 Sep

srh SE)

- BEARINGS SHOWN HEREON ARE BASED ON THE EASTERLY RIGHT-OF-WAY LINE OF TAMIAMI TRAIL TO BEAR S 31° 36' 06" E.
- THIS SKETCH DOES NOT MAKE ANY REPRESENTATION AS TO ZONING OR DEVELOPMENT RESTRICTIONS ON THE SUBJECT PARCEL
- POC = POINT OF COMMENCEMENT. POB = POINT OF BEGINNING.
- DESC = DESCRIPTION
- L.C.U. = LEE COUNTY UTILITY
- OR = OFFICIAL RECORDS BOOK
- PG = PAGE
- PARCEL CONTAINS 897 SQUARE FEET MORE OR LESS.
- PARCEL SUBJECT TO EASEMENTS AND RESTRICTIONS OF RECORD.
- 11. SKETCH ATTACHED.

# THIS IS NOT A SURVEY

FRANCES L. SUMMERALL (FOR THE FIRM LB-642) PROFESSIONAL SURVEYOR AND MAPPER FLORIDA CERTIFICATE NO 3552

DATE SIGNED: 9-25-0 CA NOT VALID WITHOUT THE SIGNATURE AND THE ORIGINAL RAISED SEAL OF A FLORIDA LICENSED SURVEYOR AND MAPPER AND NOT VALID WITHOUT SHEET 2.

ENGINEERING

2158 JOHNSON STREET P.O. BOX 1550 FORT MYERS, FLORIDA, 33902—1550 PHONE (239) 334-0046 FAX (239) 334-3681 E.B. #642 & L.B. #642

LEGAL DESCRIPTION LEE COUNTY UTILITY EASEMENT

09-20-05 20044718 36-45-24 1" = 50' 1 OF 2

90~07~60 اي == 20, 70-42-54 81744002 ENCINEEKINC 2156 JOHNSON STREET FORT MYERS, FLORING 32902-1550 FORK (239) 324-3661 F.R. (239) 324-3661 E.B. #642 & L.B. #642 300ECT NO. 3170 LEE COUNTY UTILITY EASEMENT SKETCH TO ACCOMPANY DESCRIPTION S:\044718-SEE-034115\|cue-sk-desc-092006.dwg (SKETCH SE) srh Sep 25, 2006 - 4:08pm LENGTH DISTANCE CHORD DISTANCE DELTA ANGLE REARING REARING REDICE r c ce *PEGEND* F = 25'26 C = 21'36 CB = N43.52,24"E 1 = 20.00,00" ГЕНИХ, В ЕПВИІТЛЯЕ ЖУВЕНОПЯЕ ІИС (OR 1816/PG 459) 20, MDE INGKERR\EGKERR EYREMENI CB = 02.36 CB = N43.23'54"E CB = N43.23'54"E CB = N43.23'54"E (08 2749/P 0362 & 08 2921/P 85) (50 2749/P 0362 & 08 2921/P 85) NORTH LINE OF THE SOUTH HALE (S \$) OF THE -boc DESC FOB DESC ST'S2, Mee.08.24 W"80'85'15W 7,80,03°83N ,00.03 SCALE IN PEET



2 OF 2