Lee County Board Of County Commissioners Agenda Item Summary

Blue Sheet No. 20061410

1. ACTION REQUESTED/PURPOSE:

Direct to two public hearings the proposed designation of Treeline Boulevard/Ben Hill Griffin Parkway as a controlled access facility between Daniels Parkway and Alico Road.

2. WHAT ACTION ACCOMPLISHES:

The Land Development Code requires that the Board adopt resolutions that designate roadways as controlled access facilities utilizing the same process applicable to the adopting of ordinances affecting the use of land.

3. MANAGEMENT RECOMMENDATION: Direct to two public hearings on November 14, 2006, and November 28, 2006, at 5:05 p.m.

4. Dej	partmental Category:	5. Meeting Date: 10/31/06					
6. Agenda: X Consent		7. Requirement/Purpose: (specify) Statute			8. Request Initiated: Commissioner		
	Administrative		Ordinance		Department	Transportation	
	Appeals		Admin. Code		Division		
	Public	X	Other	Resolution pursuant to LDC-10-298	By: Sc	Scott M. Gilbertson	
	Walk-On						

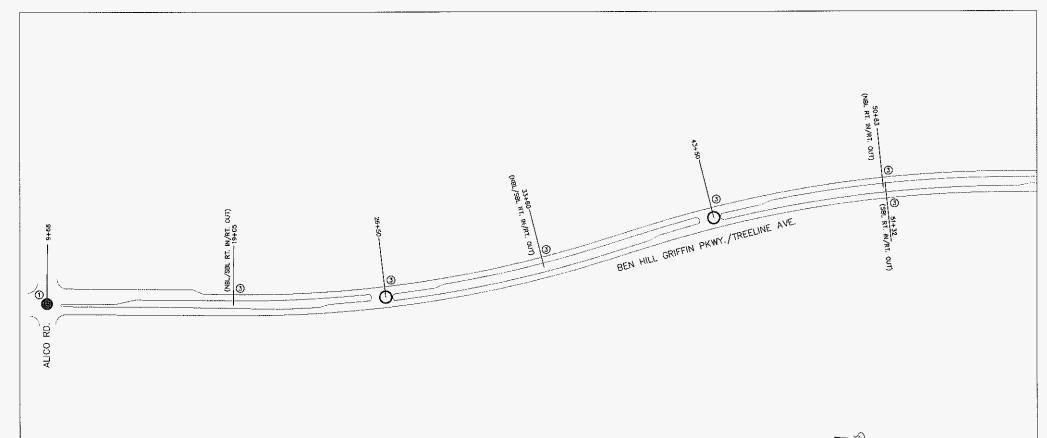
Background:

A controlled access roadway/facility is a roadway that is the subject of a Board resolution, designating the road as a controlled access facility and specifying the access points along the roadway corridor. The Board may only designate roadways as controlled access facilities by adopting a resolution through the public hearing process.

The purpose of designating a roadway as a controlled access facility is to preserve safety and optimize the roadway's traffic capacity. The intent of the resolution is to set access points at specific locations and restrict access along the designated corridor to those locations. The Board's adoption of a controlled access road resolution does not guarantee, create, or vest in any property owner a right or property interest with respect to the designated access point, median opening, or turning movement. Approval for construction of new or use of an existing access point, median opening, or turning movement is reserved to the County. The County's approval will be based upon facts and circumstances applicable to the request at the time of the application for development order or permit submittal.

DOT staff recommends the designation of the Treeline Boulevard/Ben Hill Griffin Parkway corridor from Daniels Parkway to Alico Road as a controlled access facility. The attached sketch depicts the recommended access points along the roadway corridor. Staff recommends direction to two public hearings in accordance with the request set forth above.

10. Review for Scheduling:													
Department Director	- or		Human Resources Other		Budget Services			County Manager/P.W. Director					
10/18/06	N/A	N/A	N/A	L seller	Analyst	Risk	Grants	Mgr/	Klunder				
ANY Hel				Du Coo	RK 10/19	10019	idado	1 Jegan	10.1806				
11. Commission Action:								RECEIV	ED BY ADMIN: W				
		by CO ATY				ADMIN: U							
Approved Deferred					H	8:30	<u>.</u>	1019	5 CMP.				
Denied					C	O. ATTY.		COUNT	Y ADMIN				
Other					10	3119 166 T	0:	FORWA	RDED TO				
						10 30 6	. 1	10/1	9/06				





PUBLIC WORKS ADMINISTRATION

BEN HILL GRIFFIN PKWY./ TREELINE AVE. DESIGNATED ACCESS POINTS

ADOPTED ______, ___PER RESOLUTION *_____

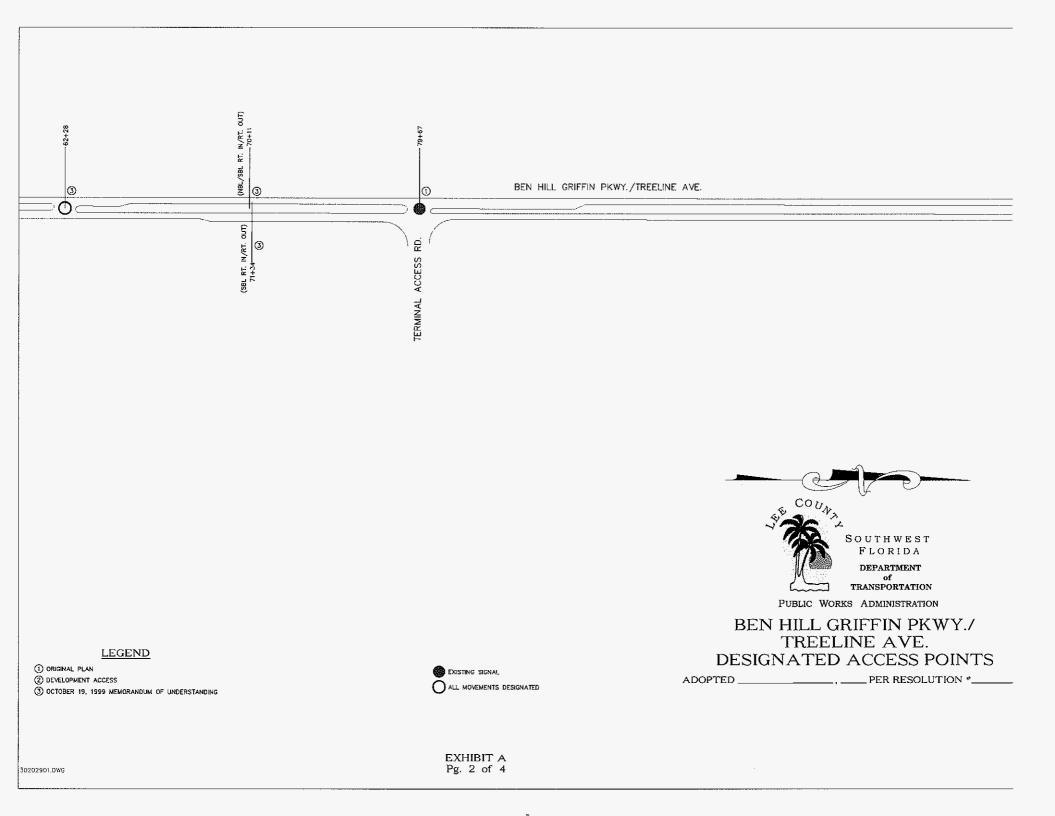
LEGEND

- 1 ORIGINAL PLAN
- 2 DEVELOPMENT ACCESS
- 3 OCTOBER 19, 1999 MEMORANDUM OF UNDERSTANDING

EXISTING SIGNAL

ALL MOVEMENTS DESIGNATED

EXHIBIT A Pg. 1 of 4





of TRANSPORTATION

PUBLIC WORKS ADMINISTRATION

BEN HILL GRIFFIN PKWY./ TREELINE AVE. **DESIGNATED ACCESS POINTS**

ADOPTED ______, ____PER RESOLUTION #____

LEGEND

(1) ORIGINAL PLAN

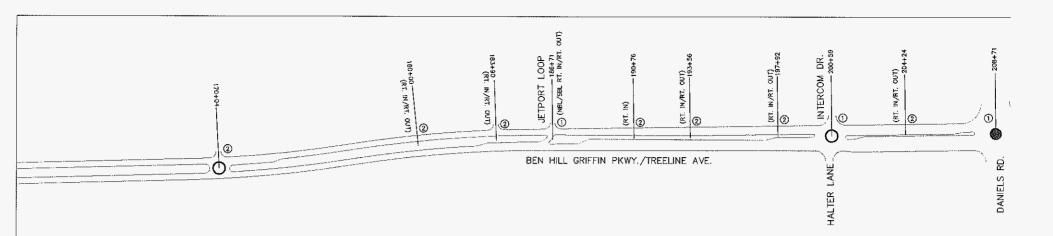
2 DEVELOPMENT ACCESS


3 OCTOBER 19, 1999 MEMORANDUM OF UNDERSTANDING

EXISTING SIGNAL

ALL MOVEMENTS DESIGNATED

EXHIBIT A Pg. 3 of 4





PUBLIC WORKS ADMINISTRATION

BEN HILL GRIFFIN PKWY./ TREELINE AVE. DESIGNATED ACCESS POINTS

ADOPTED _____, ___PER RESOLUTION *____

LEGEND

- 1 ORIGINAL PLAN
- 2 DEVELOPMENT ACCESS
- 3 OCTOBER 19, 1999 MEMORANDUM OF UNDERSTANDING

EXISTING SIGNAL

ALL MOVEMENTS DESIGNATED

EXHIBIT A Pg. 4 of 4