#### Lee County Board Of County Commissioners Agenda Item Summary

DATE CRITICAL Blue Sheet No. 20051052

- 1. ACTION REQUESTED/PURPOSE: Approve and execute the interlocal agreement for the County's construction of turn lane improvements on Homestead Road in exchange for the conveyance of various parcels and easements from the Lee County School Board; authorize the Chairman to accept conveyances of real property or real property interest; authorize payment of recording fees and related costs to complete the conveyances; and also authorize the County Attorney's Office and County Lands to handle all documents necessary to complete the interlocal agreement and real estate transactions.
- **2. WHAT ACTION ACCOMPLISHES:** Completes Board approval of the interlocal agreement and authorizes the acceptance of various real property or real property interests being conveyed to Lee County.

#### 3. MANAGEMENT RECOMMENDATION:

4. Departmental Category: 09			C9G		5. Meeting Date:		
6. A	genda:	7. Req	uirement/Purpos	e: (specify)	8. Request Initia	ted:	
X	Consent	X	Statute	§163.01, F.S.	Commissioner		
	Administrative		Ordinance		Department	Transportation	
	Appeals		Admin. Code		Division	-	
	Public		Other		By:		
	Walk-On				Scot	t Gilbertson	

9. Background: The terms of the interlocal agreement (a copy of which is attached) calls for the School Board's conveyance of parcels of real property and easements to be used for road right-of-way expansion, placement of water pipelines and establishment of wellhead sites (to benefit the Pinewoods Water Treatment Plant), in exchange for the County's construction of turn lanes on Homestead Road in Lehigh Acres. The turn lanes benefit the new Veteran's Park school sites. Approval of the interlocal is requested to authorize the Chairman to accept the conveyances of real property and easements to the County; authorize payment of recording fees and related costs to complete the conveyances; and also authorize the County Attorney's Office and County Lands to handle all documents necessary to complete the transaction in substantial conformity with the terms and conditions as outlined in the interlocal agreement.

Attachment: Interlocal Agreement between the Lee County School Board and Lee County for Turn Lane Construction and Real Property Conveyances.

10. Review for Scheduling:    Department Director   Purchasing or County Attorney   Budget Services (15/14/17)   Manager/P.W. Director	10 Revies	v for Sched	luling:						
11. Commission Action: ApprovedDeferredDeniedOthers	Department	Purchasing or	Human	Other					Manager/P.W.
Approved Deferred Denied  Total Co. 1777  Tota	11/20/09	ر.			Medynez			5/10)	by hold below
		Approved Deferred Denied	tion:				J-20	DMIN: VI	/ 34 / 0

# INTERLOCAL AGREEMENT BETWEEN THE LEE COUNTY SCHOOL BOARD AND LEE COUNTY FOR TURN LANE CONSTRUCTION AND REAL PROPERTY CONVEYANCES

This Interlocal Agreement (*Agreement*) is made this 1<sup>st</sup> day of June, 2004, by and between **LEE COUNTY**, a political subdivision and Charter County of the State of Florida (*County*), and **THE SCHOOL BOARD OF LEE COUNTY**, **FLORIDA**, a public agency of the State of Florida (*School Board*)

**WHEREAS**, the School Board is constructing a public school facility on the property known as Veteran's Park, which is located on the north side of Homestead Road in Lehigh Acres, Florida, and is further defined by STRAP No. 05-45-27-00-00003.0020 (*School Site*); and

WHEREAS, the County has agreed to construct turn-lane improvements (*Turn-lane Improvements*) consisting of 1,600 feet of road within which will be created a south-bound left turn lane on Homestead Road to serve the above-referenced new public school facility at the School Site on the north side of Homestead Road, which improvements are shown on a set of plans entitled "Roadway Improvements for Homestead Road Widening, Part of Section 5, Township 45 South, Range 27 East, Lehigh, Lee County, Florida," prepared by TKW Consulting Engineers, Inc., for the Lee County Department of Transportation, as Project Number 0267.00 5-45S27E, with a Plot Date of 9-19-2003 - 9:38 AM, which plans are incorporated herein by reference (*Road Plans*); and

**WHEREAS**, the Turn-lane Improvements are necessary to ensure vehicular ingress and egress to the public school facility to and from the public roadway in a safe and efficient manner: and

**WHEREAS**, Lee County desires to acquire the following parcels or tracts of land and easements from the School Board for roadway and utility purposes:

- 1. Summerlin Road Widening Parcel 300: Containing approximately 3,266 square feet (0.075 acres) of fee interest, being a portion of the real property located at Tanglewood Elementary School, 1620 Manchester Boulevard, Fort Myers, Florida (STRAP No. 11-45-24-P1-00061.0000) and more particularly described in attached Exhibit "A;" and
- 2. Three Oaks Parcels: Containing approximately 52,352 square feet (1.20 acres) of fee interest, consisting of 1) identified Parcel 103A (8,182 square feet) and 2) identified Parcel 103B (44,170 square feet), both being a portion of the 76-acre vacant parcel located on the east side Three Oaks Parkway (STRAP No. 26-46-25-00-00001.0000), in Lee County, Florida, and both being more particularly described in attached Exhibit "B;" and

- 3. Pinewoods Elementary School Parcel and Easements: Consisting of 1) identified Parcel 204, containing approximately 5,619 square feet (0.129 acres) of fee interest; 2) a slope easement over identified Parcel 204-SE (1,685.58 square feet); and 3) a temporary construction easement over identified Parcel 204-TCE (5,998.43 square feet); all being a portion of the 37.56-acre parcel located on the south side of Corkscrew Road (STRAP No. 25-46-25-00-00001.0020), in Lee County, Florida, and all being more particularly described in attached Exhibit "C."
- 4. Pipeline Easement and Wellhead Sites to benefit the Pinewoods Water Treatment Plant: Consisting of two wellhead sites, identified as Well Easement No. 2 and No. 3, and a pipeline easement, identified as Pipeline Easement "A," to serve the two wellhead sites, all on the Pinewoods Elementary School site in Section 25, Township 46 South, Range 25 East, in Lee County, Florida. The wellhead site identified as Well Easement No. 2 being 5,625 square feet in area, and the wellhead site identified as Well Easement No. 3 being 875 square feet in area. Together with the right to enter onto the Pinewoods Elementary School site to install, repair and maintain water and utility service lines within the pipeline easement; and to install, repair and maintain water wells and any appurtenant equipment and facilities located on each of the wellhead sites, all being more particularly described in attached Exhibit "D."

The above-described parcels and easements are collectively referred to as the "Traded Parcels," and the above-named exhibits are all incorporated herein by reference; and

WHEREAS, the County agrees to construct the above-referenced Turn-lane Improvements described in the Road Plans for the benefit of the School Board, in return the School Board agrees to convey to the County the Traded Parcels (a fee simple interest in the parcels described in attached Exhibits "A," "B," and that parcel identified as Parcel 204 in Exhibit "C;" and those easements described in Exhibit "C" and "D.") All of the referenced conveyances are in exchange for the necessary Turn-lane Improvements; and

**NOW THEREFORE**, in consideration of the foregoing and mutual covenants contained herein, the County and the School Board agree as follows:

#### **SECTION ONE: RECITALS**

The recitals contained above are incorporated into the body of this Agreement as if they were set forth in full below.

#### For the School Board:

William G. Moore, Jr., Executive Director, School Support The School District of Lee County Department of Construction Services 3308 Canal Street Fort Myers, Florida 33916

#### SECTION SEVEN: SCOPE OF THE AGREEMENT

This Agreement, including any incorporated exhibits or amendments, constitutes the entire agreement between the parties and will supersede and replace any or all prior agreements or understanding, either written or oral, relating to the same matters herein.

#### SECTION EIGHT: DISPUTE RESOLUTION

As a condition to either party bringing a suit for breach of this Agreement, a party must first notify the other party in writing of the nature of the purported breach and seek in good faith to resolve the dispute through negotiation. If the parties cannot resolve the dispute through negotiation, they may agree to a mutually acceptable method of non-binding alternative dispute resolution with a qualified third party acceptable to both parties. The parties will each pay 50 percent of any costs for the services provided by such a third party as such costs are incurred. The existence of a dispute will not excuse the parties from performance pursuant to this Agreement. This remedy is supplemental to any other remedies available at law.

#### SECTION NINE: ACCEPTANCE

This Agreement will become effective on the date first written above. This Agreement, and any subsequent amendments thereto, will be filed with the Clerk of the Circuit Court for Lee County and the Lee County School Board Clerk.

[end of provisions]

#### ATTACHED EXHIBITS:

- Exhibit "A" Summerlin Road Widening Parcel 300: Legal description and sketch of the parcel or tract of land containing approximately 3,266 square feet (0.075 acres) of fee interest, being a portion of the real property located at Tanglewood Elementary School, 1620 Manchester Boulevard, Fort Myers, Florida (STRAP No. 11-45-24-P1-00061.0000).
- Exhibit "B" Three Oaks Parcels: Containing approximately 52,352 square feet (1.20 acres) of fee interest, consisting of 1) identified Parcel 103A (8,182 square feet) and 2) identified Parcel 103B (44,170 square feet), both being a portion of the 76-acre vacant parcel located on the east side Three Oaks Parkway (STRAP No. 26-46-25-00-00001.0000).
- Exhibit "C" Pinewoods Elementary School Parcel and Easements: consisting of 1) identified Parcel 204, containing approximately 5,619 square feet (0.129 acres) of fee interest; 2) a slope easement over identified Parcel 204-SE (1,685.58 square feet); and 3) a temporary construction easement over identified Parcel 204-TCE (5,998.43 square feet); all being a portion of the 37.56-acre parcel located on the south side of Corkscrew Road (STRAP No. 25-46-25-00-00001.0020).
- Exhibit "D" Pipeline Easement and Wellhead Sites to benefit the Pinewoods Water Treatment Plant: Consisting of two wellhead sites, identified as Well Easement No. 2 and No. 3, and a pipeline easement, identified as Pipeline Easement "A," to serve the two wellhead sites, all on the Pinewoods Elementary School site in Section 25, Township 46 South, Range 25 East, in Lee County, Florida. The wellhead site identified as Well Easement No. 2 being 5,625 square feet in area, and the wellhead site identified as Well Easement No. 3 being 875 square feet in area. Together with the right to enter onto the Pinewoods Elementary School site to install, repair and maintain water and utility service lines within the pipeline easement; and to install, repair and maintain water wells and any appurtenant equipment and facilities located on each of the wellhead sites, all being more particularly described in attached Exhibit "D."

### **EXHIBIT "A"**Page One of Two

#### SECTION 11, TOWNSHIP 45 SOUTH, RANGE 24 EAST LEE COUNTY, FLORIDA

LEGAL DESCRIPTION OF PARCEL 300

ALL THAT PART OF THE LEE COUNTY BOARD OF PUBLIC INSTRUCTION PROPERTY AS DESCRIBED IN OFFICIAL RECORDS BOOK 561 PAGES 813 AND 814, PUBLIC RECORDS OF LEE COUNTY FLORIDA LYING IN SECTION 11, TOWNSHIP 45 SOUTH, RANGE 24 EAST LEE COUNTY, FLORIDA AND BEING MORE PARTICULARLY DESCRIBED AS FOLLOWS; COMMENCING AT THE SUMMERLIN ROAD (C.R.869) (R.O.W. VARIES) SURVEY BASELINE POINT OF TANGENCY (P.T.) AT STATION 329+25.44; THENCE NORTH 15'43'59" EAST ALONG SAID SURVEY BASELINE A DISTANCE OF 87.67 FEET:

THENCE LEAVING SAID BASELINE NORTH 7476'01" WEST A DISTANCE OF 63.30 FEET TO A SOUTHEASTERLY CORNER OF THE AFCREMENTIONED PROPERTY SAID CORNER ALSO BEING THE BEGINNING OF A NON-TANGENT CURVE ON THE NORTHWESTERLY RICHT OF WAY LINE OF SAID SUMMERLIN ROAD CONCAVE WESTERLY AND WHOSE RADIUS BEARS NORTH 79"32"57" WEST A DISTANCE OF 895.93 FEET AND THE POINT OF BEGINNING OF THE PARCEL HEREIN BEING DESCRIBED:

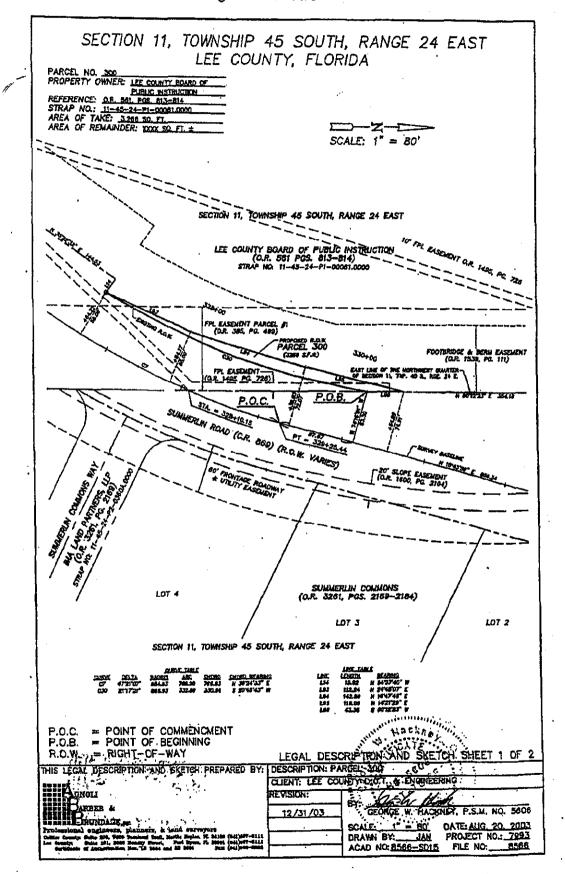
THENCE SOUTHERLY AND SOUTHWESTERLY ALONG THE ARC OF SAID NON-TANGENT CURVE AND ALONG SAID NORTHWESTERLY RIGHT OF WAY LINE AND ALONG THE SOUTHEAST LINE OF SAID PROPERTY THROUGH A CENTRAL ANGLE OF 21"17"21" AN ARC DISTANCE OF 332.89 FEET TO A SOUTHERLY CORNER OF SAID PROPERTY; THENCE LEAVING SAID RIGHT OF WAY LINE NORTH 24"45"07" EAST A DISTANCE OF 112.24 FEET;

THENCE NORTH 18'47'45" EAST A DISTANCE OF 142.59 FEET;
THENCE NORTH 14'21'29" EAST A DISTANCE OF 118.09 FEET TO AN
INTERSECTION WITH THE AFOREMENTIONED NORTHWESTERLY RIGHT OF WAY LINE
AND THE SOUTHEASTERLY LINE OF SAID PROPERTY;
THENCE SOUTH 0'12'23" WEST ALONG SAID RIGHT OF WAY AND ALONG SAID
PROPERTY LINE A DISTANCE OF 43.38 FEET TO THE POINT OF BEGINNING OF THE
PARCEL HEREIN DESCRIBED;

CONTAINING 3266 SQUARE FEET OF LAND, MORE OR LESS:

÷	LEGAL DESCRIPTIONS AND SKETCH SHEET 2 OF 2
THIS LEGAL DESCRIPTION AND SKETCH PREPARED BY:	DESCRIPTION: PARCEL 380. Y
<b>国際国際的</b> の大学を行って発力というできませんがあった。	CLIENT: LEE COUNTY DOTS & ENGINEERING.
Achora A Samma &	REVISION: BE COMPANY COMPANY
	GEORGEON, HACKNEY, E.S.M. NO. 5606
Protection BUINDAGE, on Protections of Sand Surveyors	SCALE! N.T.S FATE: AUG. 20, 2003
CARROT-CONNECT, PURE 2003, 1-000 Translated Street, Survey, States, St. Dates (Act 1007-0511) Lies Owneries Studies (H.). (2008 Euroley Street, Prof.): Prof.): Pr. 10001. [14] 1007-05112 Contillation of agriculturalities. Jun. 20 Sept. 1412 (2) 2001. Pure (Act): 1007-05112	DRAWN BY: JAN PROJECT NO.: 7893
Contrarie to Pharmacone her in the rate in 1884 . See (ATT) consumer.	ACAD NO: 8566-SD15 FRE NO: 8568

### **EXHIBIT "A"**Page Two of Two



#### **EXHIBIT "B"** Page One of Four

PARCEL 103A

A partian of the lands described in Official Record Book 2110, Page 3142, lying in Section 26. Township 46 South, Range 25 East, Lee County Florida, being more particularly described as tallows:

COMMENCE at the southwest corner of said Section 26, Township 46 South. Range 25 East, said point being a 3"x 3" concrete monument; thence N 89°43'ii" E along the south line of said Section 26, 70.65 feet to survey base line station 113+08.25 of Three Oaks Parkway per Lee County Project No. CN-02-06 (Three Oaks Parkway Project Right of Way Maps); thence continue N 89°43'll" E along the south line of said Section 26, 50.01 feet to the east right of way line of Three Oaks Parkway per Lee county Department of Transportation Carlica Parkway project 84-026 and the southwest corner of a 40 foot Road Easement recorded in Official Record Book 2934, Page 2113, Public Records of Lee County, Florida sold point also being N 89°43'11" E, 50.00 test right of survey base line station 113+07.35 said point also being the POINT OF BEGINNING; thence departing the south line of said Section 26, N 01º18'25" W. along said east right of way line 30.45 feet; thence N 03°18'25" W along said east right of way line 219.86 feet to a point on the north line of the road easement described in Official Record Book 2934, page 2113 said point lying S 89°43'il" W, 50.07 feet of station II5+58.56; thence N 89°43'II" E along said north line 37.02 feet; thence departing sold north line S OP18'46" E 247.39 feet; thence S OP18'39" E 2.65 feet to the south line of the lands described in Official Record Book 200. Page 3142, Public Records of Lee County, Florida; thence S 69°43'll" W, along said south line 29.37 teet to the east right of way line of Three Oaks Parkway and the POINT OF BEGINNING.

Said lands contain 8,182 square feet, more or less.

NOTE:

BEARINGS SHOWN HEREON ARE BASED UPON THE SURVEY BASE LINE OF THREE OAKS PARKWAY HAVING A BEARING OF N 03°18'25" W FROM P.L STATION 113+36.93 BEING A SET PARKER-KALON NAIL AND DISK "LB 3114" TO P.I. STATION 119+30.02 BEING A SET PARKER-KALON NAIL AND DISK "LB 3114".

Alk Engineering & Surveying, Inc.

5300 LEE BLVD. P.O. BOX 1235 LEHIGH ACRES FLORIDA 33970 239/332-4569 FX:239/332-8734 icensed Business Number 3114

THIS IS NOT A SURVEY ESCRIPTION LEGAL AND SKETCH PARCEL 103A
THREE OAKS PARKWAY LEE COUNTY PROJECT NUMBER CN-02-06 ROJECY NUMBER 02-8240 C3.183471

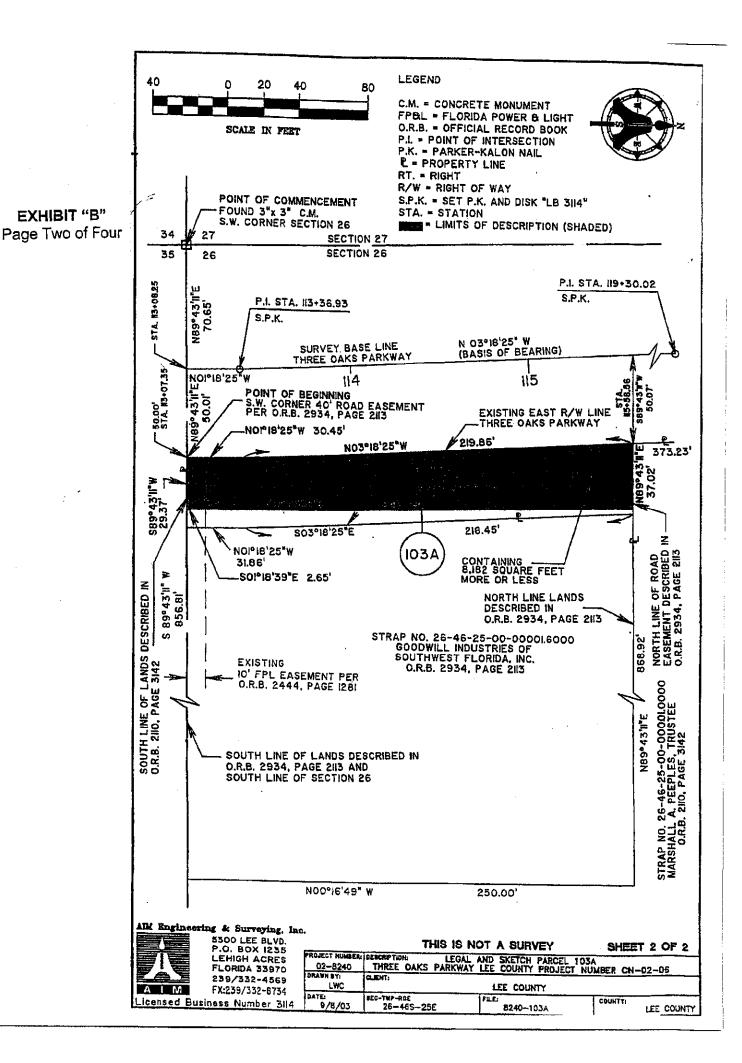
LEE COUNTY LWC 5/8/03 28-46S-25E 8240-103A LEE COUNTY

BOB POTTER P.S.M.

O SURVEYING, INC

SHEET 1 OF 2

PROFESSIONAL SURVEYOR AND MAPPER FLORIDA CERTIFICATE NO. 5688



#### **EXHIBIT "B"** Page Three of Four

#### PARCEL 103B

-

A partian of the lands described in Official Record Book 2110, Page 3142, lying in Section 26, Township 46 South, Range 25 East, Lee County Florida, being more particularly described as follows:

COMMENCE at the southwest carner of said Section 26, Township 46 South, Range 25 East, said point being a 3"x 3" concrete monument; thence N 89°43'ii" E along the south line of said Section 26, 70,65 feet to survey base line station 113+08.25 of Three Oaks Parkway per Lee County Project No. CN-02-06 (Three Oaks Parkway Project Right of Way Maps); thence continue N 89° 43'11" E glong the south line of said Section 26, 50.01 feet to the east right of way line of Three Oaks Parkway per Les County Department of Transportation Carlico Parkway project 84-026; thence departing the south line of said Section 26, N OP18'25" W, 30.45 feet along said east right of way line; thence N 03°18'25" W along said east right of way line 219.86 feet to the south line of the lands described in Official Record Book 2110, page 3142 Public Records of Lee County, Florida sald point lying N 89°43'll" E, 50.07 feet right of survey base line station 115+58.56 of Three Oaks Parkway per Lee County Project No. CN-02-06 (Three Oaks Parkway Project Right of Way Maps) and the POINT OF BEGINNING: thence continue N 03°18'25" W along said east right of way line 373.23 feet; thence N OP18'46" W along said east right of way line 559.11 feet to a point on the north line of the lands described in Official Record Book 2110, Page 3142; Public Records of Lee County, Florida said point being N 89°56'46" E, 50.01 test right of station 124+91.10; thence N 89°56'46" E along said north line 50.01 feet; thence 8 01°18'46" E 931.68 feet to the north line of the lands described in Official Record Book 2934, Page 2113; Public Records of Lee County, Florida; thence S 89°43'H" W. along said north line 37.02 feet to the east right of way line of Three Oaks Parkway and the POINT OF BEGINNING.

Said lands contain LOI4 acres, more or less.

BEARINGS SHOWN HEREON ARE BASED UPON THE SURVEY BASE LINE OF THREE DAKS PARKWAY HAVING A BEARING OF N 03°18'25" W FROM P.I. STATION 113+36.93 BEING A SET PARKER-KALON NAIL AND DISK "LB 3H4" TO P.I. STATION H9+30.02 BEING A SET PARKER-KALON NAIL AND DISK "LB 384".

NOT VALID WITHOUT THE SIGNATURE AND THE ORIGINAL RAISED SEAL OF A FLORIDA LICENSED SURVEYOR AND

gineering & Surveying, Inc.

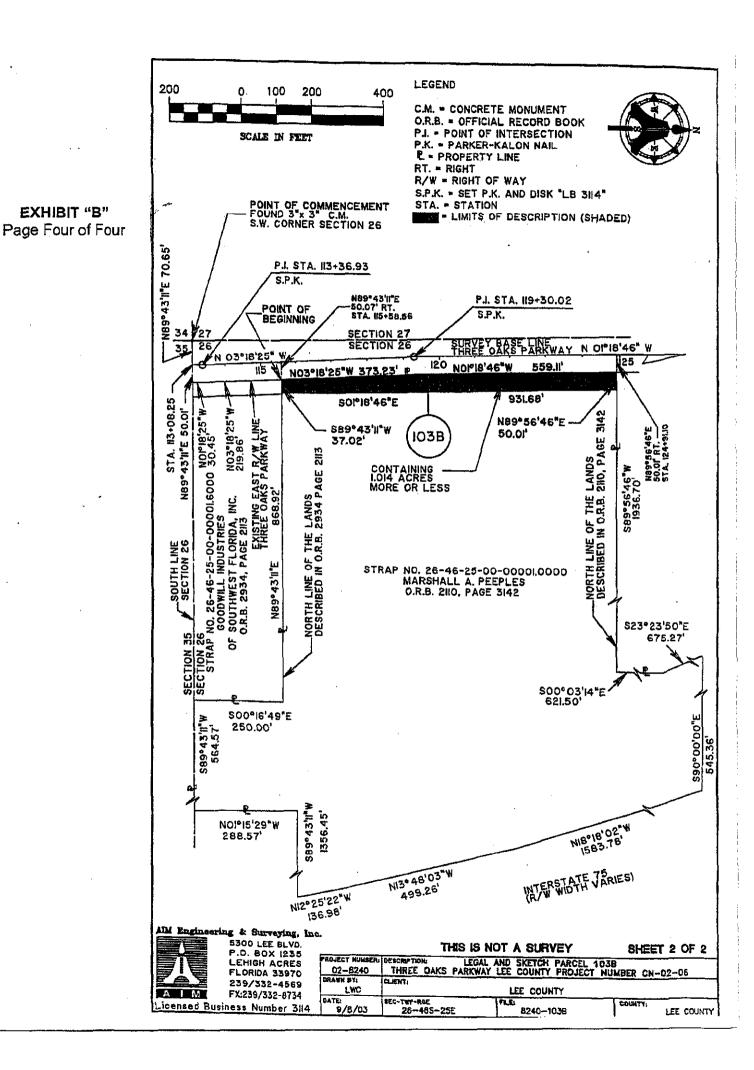
5300 LEE BLVD. P.O. BOX 1235 LEHIGH ACRES FLORIDA 33970 239/332-4569 FX:239/332-6734 icensed Business Number 314 THIS IS NOT A SURVEY

SHEET 1 OF 2

RECEPTION: LEGAL AND SKETCH PARCEL 103B
THREE OAKS PARKWAY LEE COUNTY PROJECT NUMBER CN-02-05 ROJECT NUMBER: GERCRIPTION

BOB POTIER, P.S.M.
PROFESSIONAL SURVEYOR AND MAPPER
FLORIDA CERTIFICATE NO. 5688

02-8240 LEE COUNTY LWC DATE: LEE COUNTY 9/8//03 26-465-25E 8240~103B





950 Encore Way · Naples, Florida 34110 · Phone: 239.254.2000 · Fax: 239.254.2075

HM PROJECT #1999132 1/14/2004 PARCEL 204 REF. DWG. #B-3898-1

#### LEGAL DESCRIPTION

A PARCEL OF LAND LOCATED IN SECTION 25, TOWNSHIP 46 SOUTH, RANGE 25 EAST, LEE COUNTY, FLORIDA, BEING MORE PARTICULARLY DESCRIBED AS FOLLOWS:

COMMENCE AT THE INTERSECTION OF THE EAST LINE OF THE NORTHEAST QUARTER OF SECTION 25, TOWNSHIP 46 SOUTH, RANGE 25 EAST, LEE COUNTY, FLORIDA, WITH THE SOUTHEASTERLY RIGHT-OF-WAY LINE OF CORKSCREW ROAD, A 100.00 FOOT RIGHT-OF-WAY; THENCE RUN 5.61°46'32"W., ALONG THE SOUTHEASTERLY RIGHT-OF-WAY LINE OF SAID CORKSCREW ROAD, FOR A DISTANCE OF 371.57 FEET TO A POINT 330.00 FEET WESTERLY OF, AS MEASURED AT RIGHT ANGLES TO, THE EAST LINE OF THE SOUTHEAST QUARTER OF SAID SECTION 25 AND THE POINT OF BEGINNING OF THE PARCEL OF LAND HEREIN DESCRIBED; THENCE CONTINUE S.61°46'32"W., ALONG THE SOUTHEASTERLY RIGHT-OF-WAY LINE OF SAID CORKSCREW ROAD, FOR A DISTANCE OF 112.37 FEET TO A POINT 430.00 FEET WESTERLY OF, AS MEASURED AT RIGHT ANGLES TO, THE EAST LINE OF THE SOUTHEAST QUARTER OF SAID SECTION 25; THENCE RUN S.01°05'07"E., PARALLEL WITH THE EAST LINE OF THE SOUTHEAST QUARTER OF SAID SECTION 25, FOR A DISTANCE OF 56,19 FEET TO A POINT 50.00 FEET SOUTHEASTERLY OF, AS MEASURED AT RIGHT ANGLES TO, THE SOUTHEASTERLY RIGHT-OF-WAY LINE OF SAID CORKSCREW ROAD; THENCE RUN N.61°46'32"E., PARALLEL WITH THE SOUTHEASTERLY RIGHT-OF-WAY LINE OF SAID CORKSCREW ROAD, FOR A DISTANCE OF 112.37 FEET TO A POINT 330.00 FEET WESTERLY OF, AS MEASURED AT RIGHT ANGLES TO. THE EAST LINE OF THE SOUTHEAST QUARTER OF SAID SECTION 25; THENCE RUN N.01°05'07"W., PARALLEL WITH THE EAST LINE OF THE SOUTHEAST QUARTER OF SAID SECTION 25, FOR A DISTANCE OF 56.19 FEET TO THE POINT OF BEGINNING: CONTAINING 0.129 ACRE, MORE OR LESS.

THIS PROPERTY IS SUBJECT TO EASEMENTS, RESERVATIONS OR RESTRICTIONS OF RECORD.

BEARINGS REFER TO THE EAST LINE OF THE SOUTHEAST QUARTER OF SECTION 25, TOWNSHIP 46 SOUTH, RANGE 25 EAST, LEE COUNTY, FLORIDA, AS BEING S.01°05'07"E.

HOLE MONTES, INC. CERTIFICATION OF AUTHORIZATION LB #1772

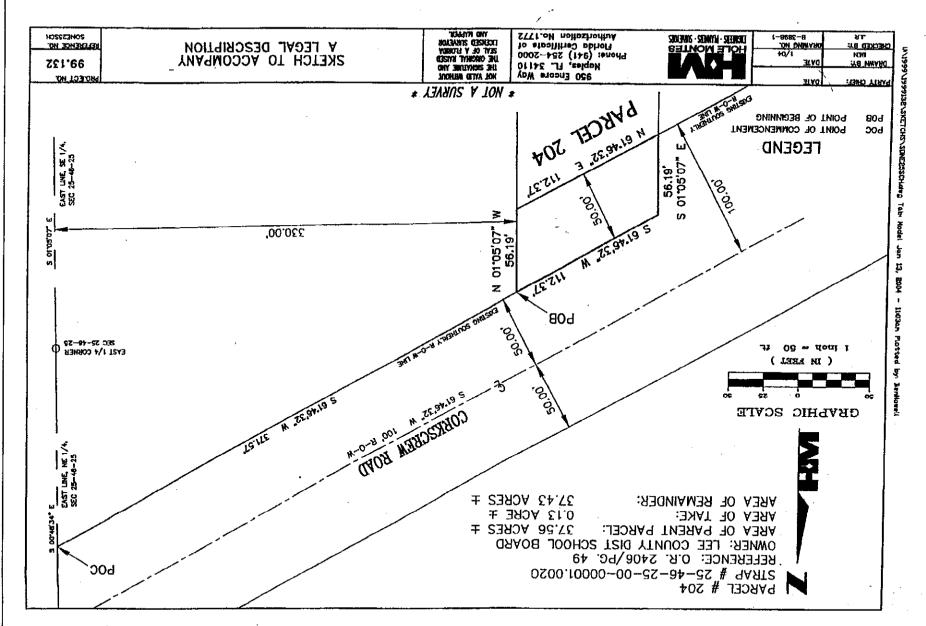
TEDDY I STUTET MACHED

P.S.M. #6130 STATE OF FLORIDA

7-7047

**EXHIBIT "C"**Page One of Six

WhisphipppipalEGALDESBOR-1.DOC





950 Encore Way · Naples, Florida 34110 · Phone: 239.254.2000 · Fax: 239.254.2075

HM PROJECT #1999132 1/14/2004 PARCEL 204-SE REF. DWG. #B-4364

#### LEGAL DESCRIPTION

A PARCEL OF LAND LOCATED IN SECTION 25, TOWNSHIP 46 SOUTH, RANGE 25 EAST, LEE COUNTY, FLORIDA, BEING MORE PARTICULARLY DESCRIBED AS FOLLOWS:

BEGIN AT THE MOST NORTHEASTERLY CORNER OF TRACT F-1, STONEYBROOK SUBDIVISION, ACCORDING TO THE PLAT THEREOF AS RECORDED IN PLAT BOOK 63 AT PAGES 1 THROUGH 50 OF THE PUBLIC RECORDS OF LEE COUNTY, FLORIDA, THE SAME BEING A POINT ON THE SOUTHEASTERLY RIGHT-OF-WAY LINE OF CORKSCREW ROAD; THENCE RUN N.61°46'32"E., PARALLEL WITH THE SOUTHEASTERLY RIGHT-OF-WAY LINE OF SAID CORKSCREW ROAD, FOR A DISTANCE OF 112.37 FEET; THENCE RUN S.61°46'32"W., FOR A DISTANCE OF 112.37 FEET; THENCE RUN S.61°46'32"W., FOR A DISTANCE OF 112.37 FEET TO A POINT ON THE BOUNDARY OF SAID TRACT F-1; THENCE RUN N.01°05'07"W. ALONG THE BOUNDARY OF SAID TRACT F-1, FOR A DISTANCE OF 16.86 FEET TO THE POINT OF BEGINNING; CONTAINING 1,685.58 SQUARE FEET, MORE OR LESS.

THIS PROPERTY IS SUBJECT TO EASEMENTS, RESERVATIONS OR RESTRICTIONS OF RECORD.

BEARINGS REFER TO THE SOUTHEASTERLY RIGHT-OF-WAY LINE OF CORKSCREW ROAD AS BEING N.61°46'32'E.

HOLE MONTES, INC.
CERTIFICATION OF AUTHORIZATION LB #1772

D.1 .....

ERRY L-RIFFELMACHER

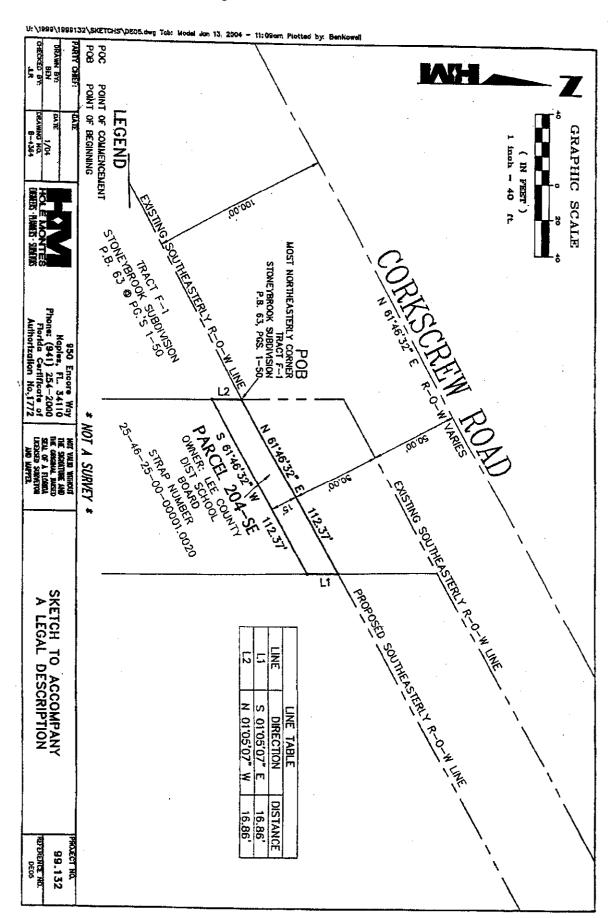
P.S.M. #6130

STATE OF FLORIDA

W:\1999\1999137\LEGALDESB4364.DOC

**EXHIBIT "C"**Page Three of Six

**EXHIBIT "C"**Page Four of Six





950 Encore Way · Naples, Florida 34110 · Phone: 239.254.2000 · Fax: 239.254.2075

HM PROJECT #1999132 1/14/2004 PARCEL 204-TCE

LEGAL DESCRIPTION

A PARCEL OF LAND LOCATED IN SECTION 25, TOWNSHIP 46 SOUTH, RANGE 25 EAST, LEE COUNTY, FLORIDA, BEING MORE PARTICULARLY DESCRIBED AS FOLLOWS:

COMMENCE AT THE MOST NORTHEASTERLY CORNER OF TRACT F-1, STONEYBROOK SUBDIVISION, ACCORDING TO THE PLAT THEREOF AS RECORDED IN PLAT BOOK 63 AT PAGES 1 THROUGH 50 OF THE PUBLIC RECORDS OF LEE COUNTY, FLORIDA, THE SAME BEING A POINT ON THE SOUTHEASTERLY RIGHT-OF-WAY LINE OF CORKSCREW ROAD, THENCE RUN S.01°05'07"E., ALONG THE BOUNDARY OF SAID TRACT F-1, FOR A DISTANCE OF 16.86 FEET; THENCE RUN N.61°46'32"E., PARALLEL WITH THE SOUTHEASTERLY RIGHT-OF-WAY LINE OF SAID CORKSCREW ROAD, FOR A DISTANCE OF 23.88 FEET TO THE POINT OF BEGINNING OF THE PARCEL OF LAND HEREIN DESCRIBED; THENCE CONTINUE N.61°46'32"E., PARALLEL WITH THE SOUTHEASTERLY RIGHT-OF-WAY LINE OF SAID CORKSCREW ROAD, FOR A DISTANCE OF 70.77 FEET; THENCE RUN S.01°05'59"E., FOR A DISTANCE OF 130.04 FEET; THENCE RUN S.88°54'01"W., FOR A DISTANCE OF 48.77 FEET; THENCE RUN N.01°33'28"W., FOR A DISTANCE OF 71.60 FEET; THENCE RUN N.28°38'27"W., FOR A DISTANCE OF 29.52 FEET TO THE POINT OF BEGINNING; CONTAINING 5,998.43 SQUARE FEET, MORE OR LESS.

THIS PROPERTY IS SUBJECT TO EASEMENTS, RESERVATIONS OR RESTRICTIONS OF RECORD.

BEARINGS REFER TO THE SOUTHEASTERLY RIGHT-OF-WAY LINE OF CORKSCREW ROAD AS BEING N.61°46'32"E.

HOLE MONTES, INC.

CERTIFICATION OF AUTHORIZATION LB #1772

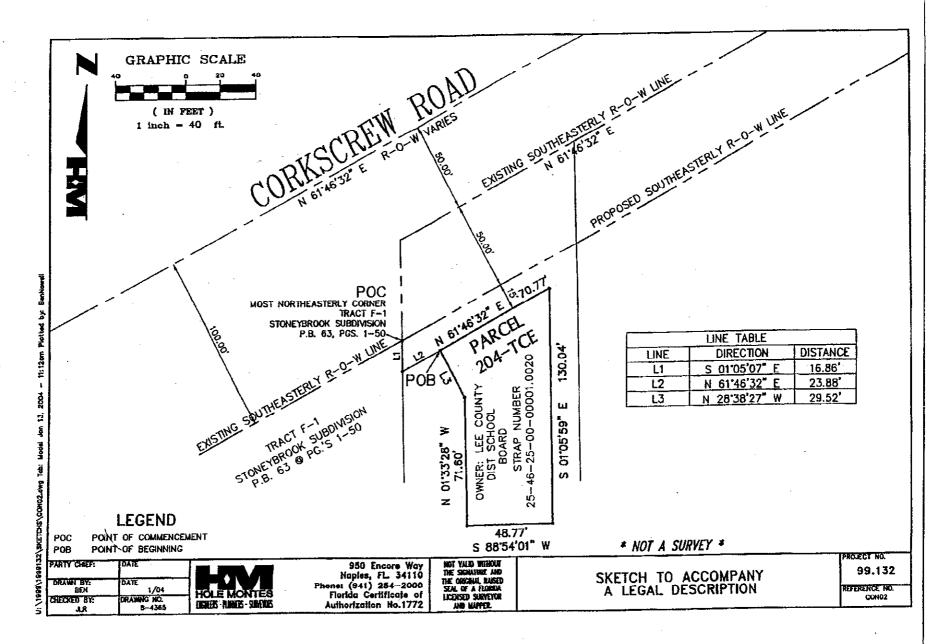
JERRY LATFFELMACHER

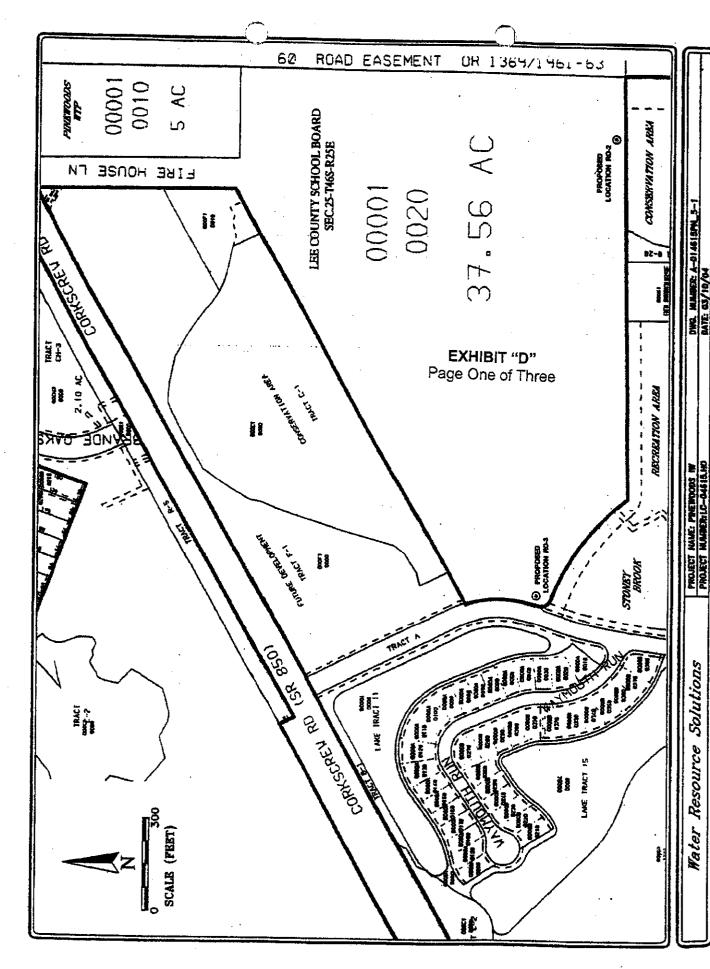
P.S.M. #6130

STATE OF FLORIDA

W:\1999\1999132\LEGALE:@B4365.DOC

**EXHIBIT "C"**Page Five of Six





MAP SHOWING LOCATIONS OF PROPOSED PINEWOODS RO SUPPLY WELLS NUMBERS 2 AND 3. (SEE TYPICAL EASMENT PLAN FOR EASEMENT DIMENSIONS) FIGURE 1.

#### Well Essement Description

(Within STRAP# 25-46-25-00-00001.0020) Lying in Section 25, T-46-S, R-25-B Lee County, Florida (Well Easement RO-2)

An easement over and across a parcel of land situated in the State of Florida, County of Lee, located within the southeast one quarter (SE 1/4) of Section 25, Township 46 South, Range 25 East and further bounded and described as follows:

Commencing at the southeast corner of said Section 25, Township 46 South, Range 25 East, thence S 89° 55' 46" W for 60.00 feet to the westerly line of a 60.00 foot strip of land deeded to the State of Florida D.O.T. as recorded in Official Record Book 1369 at Page 1961; thence N 01° 05' 07" W for 667.75 feet to the southeast corner of the Pinewoods Elementary School site, as recorded in Official Record Book 2406 at Page 0049; thence continue N 01° 05' 07" W along the east line of said school property for 15.00 to the point of beginning of the herein described easement; thence S 88° 54' 53" W, for 35.00 feet; thence N 01° 05' 07" W for 25.00 feet; thence N 88° 54' 53" E for 35.00 feet; thence S 01° 05' 07" E for 25.00 feet to the point of beginning.

Said parcel contains 875.00 square feet more or less.

Said parcel subject to all easements, rights-of-way and restrictions of record.

Bearings are based on the Stoneybrook Subdivision Plat (as recorded in Plat Book 63, Page 1, Lee County Records).

Together with the right to install and maintain water and utility lines from Lee County's water treatment plant, over land owned by the Lee County School District, to reach the wellhead site described above.

**EXHIBIT "D"**Page Two of Three

#### Well Easement Description

(Within STRAP# 25-46-25-00-00001.0020)
Lying in Section 25, T-46-S, R-25-E
Lee County, Florida
(Well Easement RO-3)

An easement over and across a parcel of land situated in the State of Florida, County of Lee, located within the southeast one quarter (SE 1/4) of Section 25, Township 46 South, Range 25 East and further bounded and described as follows:

Commencing at the southeast corner of said Section 25, Township 46 South, Range 25 East, thence S 89° 55' 46" W for 60.00 feet to the westerly line of a 60.00 foot strip of land deeded to the State of Florida D.O.T. as recorded in Official Record Book 1369 at Page 1961; thence N 01° 05' 07" W for 667.75 feet to the southeast corner of the Pinewoods Elementary School site, as recorded in Official Record Book 2406 at Page 0049; thence S 88° 54' 53" W along the south line of said school property for 1384.27 feet to an intersection with a curve concave to the southwest having a radius of 730.00 feet and to which point a radial line bears N 51° 14' 03" E; thence northwesterly along said curve through a central angle of 32° 53' 52" for 419.15 feet; thence N 18° 20' 11" E for 30.00 feet to the point of beginning of the herein described easement; thence continue N 13° 48' 30" E, for 35.00 feet; thence S 76° 11' 30" E for 25.00 feet; thence S 13° 48' 30" W for 35.00 feet; thence N 76° 11' 30" W for 25.00 feet to the point of beginning.

Said parcel contains 875.00 square feet more or less.

Said parcel subject to all easements, rights-of-way and restrictions of record.

Bearings are based on the Stoneybrook Subdivision Plat (as recorded in Plat Book 63, Page 1, Lee County Records).

Together with the right to install and maintain water and utility lines from Lee County's water treatment plant, over land owned by the Lee County School District, to reach the wellhead site described above.

**EXHIBIT "D"**Page Three of Three



## **EXHIBIT "A"**Page One of Two

950 Encore Way • Naples, Florida 34110 • Phone: 239,254.2000 • Fax: 239,254.2075

HM PROJECT #1999132 1/14/2004 PARCEL 204-TCE

LEGAL DESCRIPTION

A PARCEL OF LAND LOCATED IN SECTION 25, TOWNSHIP 46 SOUTH, RANGE 25 EAST, LEE COUNTY, FLORIDA, BEING MORE PARTICULARLY DESCRIBED AS FOLLOWS:

COMMENCE AT THE MOST NORTHEASTERLY CORNER OF TRACT F-1, STONEYBROOK SUBDIVISION, ACCORDING TO THE PLAT THEREOF AS RECORDED IN PLAT BOOK 63 AT PAGES 1 THROUGH 50 OF THE PUBLIC RECORDS OF LEE COUNTY, FLORIDA, THE SAME BEING A POINT ON THE SOUTHEASTERLY RIGHT-OF-WAY LINE OF CORKSCREW ROAD; THENCE RUN S.01°05'07"E., ALONG THE BOUNDARY OF SAID TRACT F-1, FOR A DISTANCE OF 16.86 FEET; THENCE RUN N.61°46'32"E., PARALLEL WITH THE SOUTHEASTERLY RIGHT-OF-WAY LINE OF SAID CORKSCREW ROAD, FOR A DISTANCE OF 23.88 FEET TO THE POINT OF BEGINNING OF THE PARCEL OF LAND HEREIN DESCRIBED; THENCE CONTINUE N.61°46'32"E., PARALLEL WITH THE SOUTHEASTERLY RIGHT-OF-WAY LINE OF SAID CORKSCREW ROAD, FOR A DISTANCE OF 70.77 FEET; THENCE RUN S.01°05'59"E., FOR A DISTANCE OF 130.04 FEET; THENCE RUN S.88°54'01"W., FOR A DISTANCE OF 48.77 FEET; THENCE RUN N.01°33'28"W., FOR A DISTANCE OF 71.60 FEET; THENCE RUN N.28°38'27"W., FOR A DISTANCE OF 29.52 FEET TO THE POINT OF BEGINNING; CONTAINING 5,998.43 SQUARE FEET, MORE OR LESS.

THIS PROPERTY IS SUBJECT TO EASEMENTS, RESERVATIONS OR RESTRICTIONS OF RECORD.

BEARINGS REFER TO THE SOUTHEASTERLY RIGHT-OF-WAY LINE OF CORKSCREW ROAD AS BEING N.61°46'32'E.

HOLE MONTES, INC.

CERTIFICATION OF AUTHORIZATION LB #1772

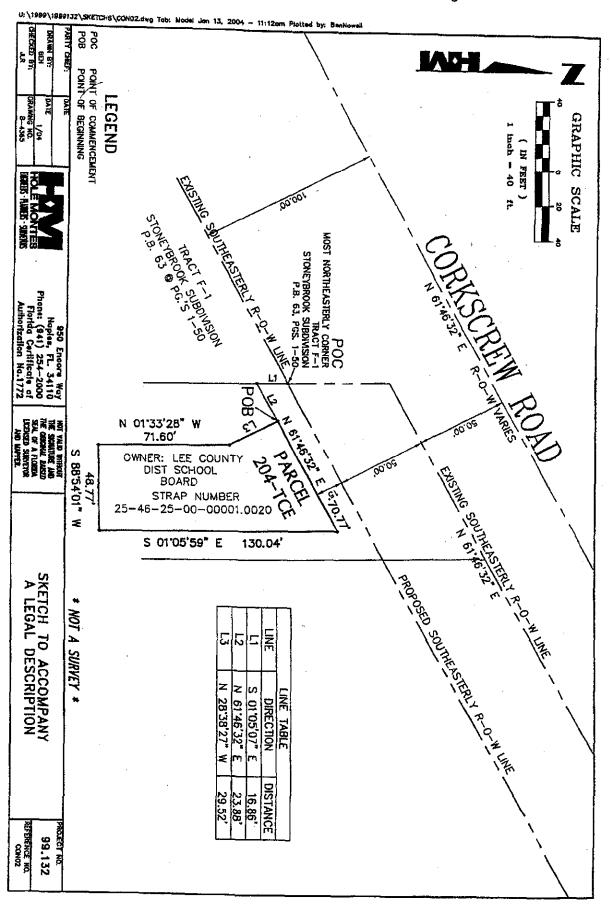
\_\_\_\_

JERRY LAIFFELMACHER

P.S.M. #6130

STATE OF FLORIDA

W:\1999\1999:1724\_EGA\_LDESB4365.DOC



#### ATTACHED EXHIBITS:

- Exhibit "A" Summerlin Road Widening Parcel 300: Legal description and sketch of the parcel or tract of land containing approximately 3,266 square feet (0.075 acres) of fee interest, being a portion of the real property located at Tanglewood Elementary School, 1620 Manchester Boulevard, Fort Myers, Florida (STRAP No. 11-45-24-P1-00061.0000).
- Exhibit "B" Three Oaks Parcels: Containing approximately 52,352 square feet (1.20 acres) of fee interest, consisting of 1) identified Parcel 103A (8,182 square feet) and 2) identified Parcel 103B (44,170 square feet), both being a portion of the 76-acre vacant parcel located on the east side Three Oaks Parkway (STRAP No. 26-46-25-00-0001.0000).
- Exhibit "C" Pinewoods Elementary School Parcel and Easements: consisting of 1) identified Parcel 204, containing approximately 5,619 square feet (0.129 acres) of fee interest; 2) a slope easement over identified Parcel 204-SE (1,685.58 square feet); and 3) a temporary construction easement over identified Parcel 204-TCE (5,998.43 square feet); all being a portion of the 37.56-acre parcel located on the south side of Corkscrew Road (STRAP No. 25-46-25-00-00001.0020).
- Exhibit "D" Pipeline Easement and Wellhead Sites to benefit the Pinewoods Water Treatment Plant: Consisting of two wellhead sites, identified as Well Easement No. 2 and No. 3, and a pipeline easement, identified as Pipeline Easement "A," to serve the two wellhead sites, all on the Pinewoods Elementary School site in Section 25, Township 46 South, Range 25 East, in Lee County, Florida. The wellhead site identified as Well Easement No. 2 being 5,625 square feet in area, and the wellhead site identified as Well Easement No. 3 being 875 square feet in area. Together with the right to enter onto the Pinewoods Elementary School site to install, repair and maintain water and utility service lines within the pipeline easement; and to install, repair and maintain water wells and any appurtenant equipment and facilities located on each of the wellhead sites, all being more particularly described in attached Exhibit "D."

### **EXHIBIT "A"**Page One of Two

#### SECTION 11, TOWNSHIP 45 SOUTH, RANGE 24 EAST LEE COUNTY, FLORIDA

LEGAL DESCRIPTION OF PARCEL 300

ALL THAT PART OF THE LEE COUNTY BOARD OF PUBLIC INSTRUCTION PROPERTY AS DESCRIBED IN OFFICIAL RECORDS BOOK 561 PAGES 813 AND 814, PUBLIC RECORDS OF LEE COUNTY FLORIDA LYING IN SECTION 11, TOWNSHIP 45 SOUTH, RANGE 24 EAST LEE COUNTY, FLORIDA AND BEING MORE PARTICULARLY DESCRIBED AS FOLLOWS; COMMENCING AT THE SUMMERLIN ROAD (C.R.869) (R.O.W. VARIES) SURVEY BASELINE POINT OF TANGENCY (P.T.) AT STATION 329+25.44; THENCE NORTH 15'43'59" EAST ALONG SAID SURVEY BASELINE A DISTANCE OF 87.67 FEET;

THENCE LEAVING SAID BASELINE NORTH 7476'01" WEST A DISTANCE OF 63.30 FEET TO A SOUTHEASTERLY CORNER OF THE AFOREMENTIONED PROPERTY SAID CORNER ALSO BEING THE BEGINNING OF A NON-TANGENT CURVE ON THE NORTHWESTERLY RIGHT OF WAY LINE OF SAID SUMMERLIN ROAD GONCAVE WESTERLY AND WHOSE RADIUS BEARS NORTH 79'52'57" WEST A DISTANCE OF 895.93 FEET AND THE POINT OF BEGINNING OF THE PARCEL HEREIN BEING DESCRIBED;

THENCE SOUTHERLY AND SOUTHWESTERLY ALONG THE ARC OF SAID NON-TANGENT CURVE AND ALONG SAID NORTHWESTERLY RIGHT OF WAY LINE AND ALONG THE SOUTHEAST LINE OF SAID PROPERTY THROUGH A CENTRAL ANGLE OF 21 17 21 AN ARC DISTANCE OF 332.89 FEET TO A SOUTHERLY CORNER OF SAID PROPERTY: THENCE LEAVING SAID RIGHT OF WAY LINE NORTH 24 45 07 EAST A DISTANCE OF 112.24 FEET:

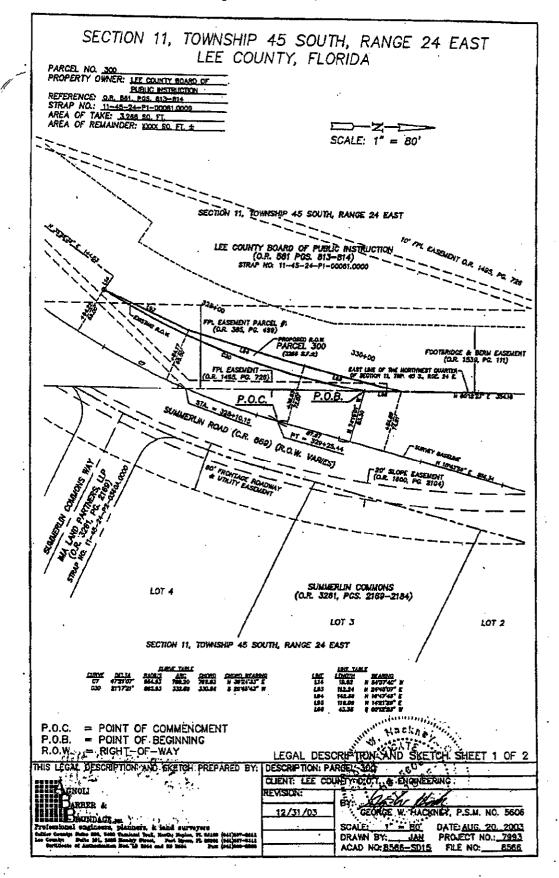
THENCE NORTH 16'47'45" EAST A DISTANCE OF 142.59 FEET;
THENCE NORTH 14'21'29" EAST A DISTANCE OF 118.09 FEET TO AN
INTERSECTION WITH THE AFOREMENTIONED NORTHWESTERLY RIGHT OF WAY LINE
AND THE SOUTHEASTERLY LINE OF SAID PROPERTY;
THENCE SOUTH 0'12'23" WEST ALONG SAID RIGHT OF WAY AND ALONG SAID
PROPERTY LINE A DISTANCE OF 43.36 FEET TO THE POINT OF BEGINNING OF THE
PARCEL HEREIN DESCRIBED;

CONTAINING 3266 SQUARE FEET OF LAND, MORE OR LESS;

	LEGAL DESCRIPTION AND SHEET 2 OF 2
THIS LEGAL DESCRIPTION AND SKETCH PREPARED BY:	
BEERSAM (FEE) 1.599 P. C. Proposition and	CLIENT: LEE COUNTY DOGS & ENGINEERING.
Actor	REVISION: 69 00 Max Clarke
HILL BUNDAGE	GEORGECHE, HACKINEY, E.S.M. NO. 5608
Projectional engineers, planners, & land surveyors	SCALE N.T.S BATE AUG. 20, 2003
Cultur-Grouply Suits May pold Sundant Stall, Source Statute, for State (ad) STI-10111 Los Donatos , Andre 1811, 1850 Sunday Strant, - Bart. Styre, 30, 8801, (ad) 500-5011 Confidents of Agreementation Sport 25 Syst. and 25 Syst. (ad) 1816-6111	DRAWN BY: JAN PROJECT NO: 7993 ACAD NO:8568-SD15 FILE NO: 8568

in seeding.

### **EXHIBIT "A"**Page Two of Two



#### **EXHIBIT "B"** Page One of Four

PARCEL 103A

\_

A portion of the lands described in Official Record Book 260, Page 3142, Iving In Section 26, Township 46 South, Range 25 East, Lee County Florida, being more particularly described as tollows:

COMMENCE at the southwest corner of said Section 26, Township 46 South, Range 25 East, said paint being a 3"x 3" concrete monument; thence N 89°43'll" E along the south line of said Section 26, 70.65 feet to survey base line station 113+08.25 of Three Oaks Parkway per Lee County Project No. CN-02-06 (Three Oaks Parkway Project Right of Way Maps); thence continue N 89° 43'll" E along the south line of said Section 26, 50.01 feet to the east right of way line of Three Oaks Parkway per Lee county Department of Transportation Corlico Parkway project 84-026 and the southwest corner of a 40 foot Road Easement recorded in Official Record Book 2934, Page 2113, Public Records of Lee County, Florida said point also being N 89°43'11" E, 50.00 feet right of survey base line station 113+07.35 said point also being the POINT OF BEGINNING; thence departing the south line of said Section 26, N OF18'25" W. along said east right of way line 30.45 feet; thence N 03°18'25" W along said east right of way line 219.86 feet to a point on the north line of the road easement described in Official Record Book 2934, page 2113 said point lying S 89°43'll" W. 50.07 feet of station II5+58.66; thence N 89°43'II" E along sold north line 37.02 feet; thence departing said north line S 01º18'46" E 247.39 feet; thence S 01º18'39" E 2.65 feet to the south line of the lands described in Official Record Book 2110, Page 3142, Public Records of Lee County, Florida; thence S 89°43'11" W, along said south line 29.37 feet to the east right of way line of Three Oaks Parkway and the POINT OF BEGINNING.

Said lands contain 8,182 square feet, more or less.

#### NOTE:

BEARINGS SHOWN HEREON ARE BASED UPON THE SURVEY BASE LINE OF THREE OAKS PARKWAY HAVING A BEARING OF N 03°18'25" W FROM P.I. STATION 113+36.93 BEING A SET PARKER-KALON NAIL AND DISK "LB 3114" TO P.I. STATION 119+30.02 BEING A SET PARKER-KALON NAIL AND DISK "LB 3114".

NOT VALID WITHOUT THE SIGNATURE AND THE ORIGINA RAISED SEAL OF A FLORIDA LICENSED SURVEYOR AND MAPPER.

IM Ragineering & Surveying, Inc.

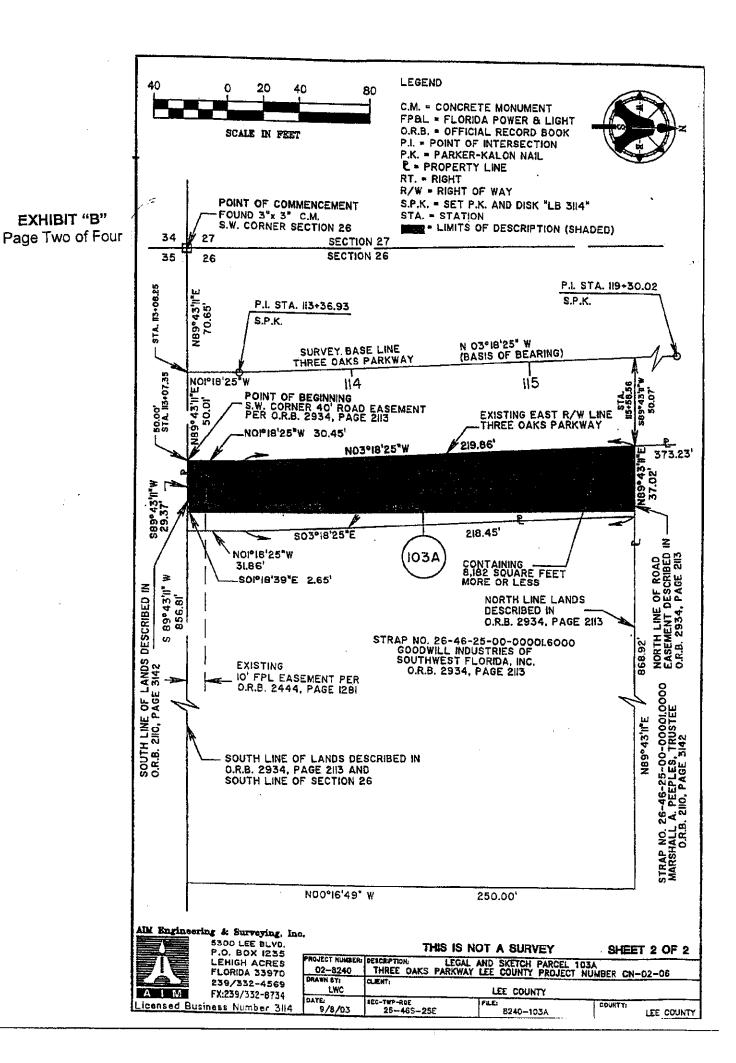
5300 LEE BLVD. P.O. BOX 1235 LEHIGH ACRES FLORIDA 33970 239/332-4569 FX:239/332-8734

THIS IS NOT A SURVEY

PROFESSIONAL SURVEYOR AND MAPPER FLORIDA CERTIFICATE NO. 5668 SHEET 1 OF 2

ESCRIPTION: LEGAL AND SKETCH PARCEL 103A THREE OAKS PARKWAY LEE COUNTY PROJECT NUMBER CN-02-06 ROJECT HUMBER: DESCRIPTION: 02-8240 LEE COUNTY LWC :37A0 26-465-25E 8240-103A LEE COUNTY 9/8/03 icensed Business Number 3/14

P.S.M.



#### EXHIBIT "B" Page Three of Four

PARCEL 1038

A partion of the lands described in Official Record Book 2110, Page 3142, lying in Section 26, Township 46 South, Range 25 East, Lee County Florida, being more particularly described as tollows:

COMMENCE at the southwest corner of sold Section 26, Township 46 South, Range 25 East, said point being a 3"x 3" concrete monument; thence N 89°43'II" E along the south line of said Section 26, 70.65 feet to survey base line station #3+08.25 of Three Oaks Parkway per Lee County Project No. CN-02-06 (Three Oaks Parkway Project Right of Way Maps); thence continue N 89°43'll" E along the south line of said Section 26, 50.01 test to the east right of way line of Three Oaks Parkway per Lee County Department of Transportation Corlico Parkway project 84-026; thence departing the south line of said Section 26, N 01º18'25" W, 30.45 feet along said east right of way line; thence N 03°18'25" W along sold east right of way line 219.86 fact to the south line of the lands described in Official Record Book 2110, page 3142 Public Records of Lee County, Florida said point lying N 89°43'll" E, 50.07 feet right of survey base line station 115+58.56 of Three Oaks Parkway per Lee County Project No. CN-02-06 (Three Oaks Parkway Project Right of Way Maps) and the POINT OF BEGINNING; thence continue N 03°18'25" W along said east right of way line 373.23 feet; thence N OP18'46" W along said east right of way line 559.11 feet to a point on the north line of the lands described in Official Record Book 2110, Page 3142; Public Records of Las County, Florida sald point being N 89\*56'46" E, 50.01 feet right of station 124+91.10; thence N 89°56'46" E along said north line 50.0i feet; thence S 01°18'46" E 931.68 feet to the north line of the lands described in Official Record Book 2934, Page 2113; Public Records of Lee County, Florida; thence S 89°43'll" W, along said north line 37.02 feet to the east right of way line of · Three Oaks Parkway and the POINT OF BEGINNING.

Said lands contain LO14 acres, more or less.

NOTE:

BEARINGS SHOWN HEREON ARE BASED UPON THE SURVEY BASE LINE OF THREE OAKS PARKWAY HAVING A BEARING OF N 03°18'25" W FROM P.I. STATION 113+36.93 BEING A SET PARKER-KALON NAIL AND DISK "LB 3114" TO P.I. STATION 119+30.02 BEING A SET PARKER-KALON NAIL AND DISK "LB 3114".

NOT VALID WITHOUT THE SIGNATURE AND THE ORIGINAL RAISED SEAL OF A FLORIDA LICENSED SURVEYOR AND MAPPER.

IN Engineering & Surveying, Inc.

5300 LEE BLVD. P.O. BOX 1235 LEHIGH ACRES 239/332-4569 FX:239/332-8734 Licensed Business Number 3114

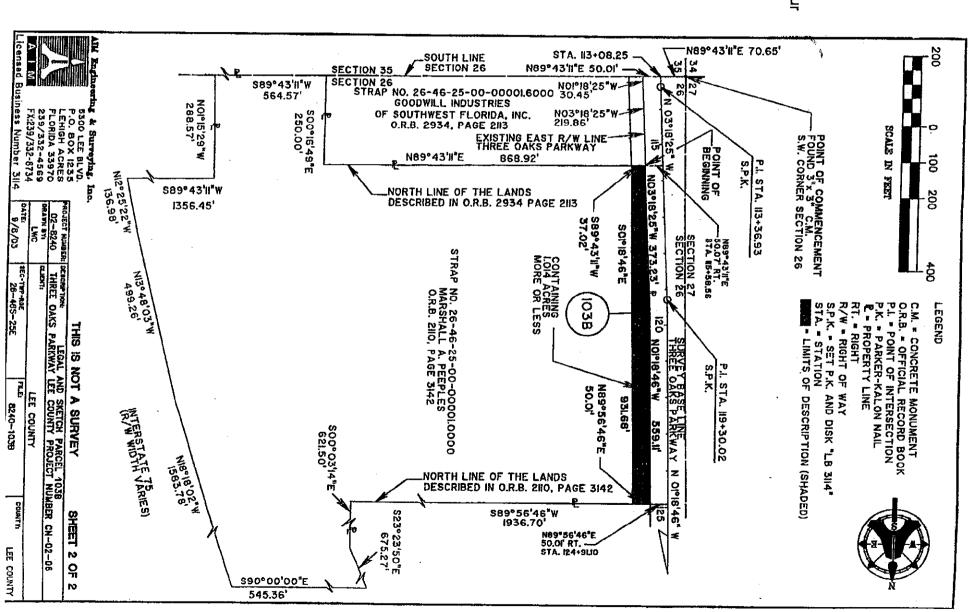
THIS IS NOT A SURVEY ROJECT NUMBER: DESCRIPTION:

PROFESSIONAL SURVEYOR AND MAPPER FLORIDA CERTIFICATE NO. 5588 SHEET 1 OF 2

ESCRIPTION: LEGAL AND SKETCH PARCEL 103B
THREE DAKS PARKWAY LEE COUNTY PROJECT NUMBER CN-02-08 02-8240 LWC LEE COUNTY 9EC-TWP-RGE 26-485-25E DATE COUNTY LEE COUNTY 8240-103B 9/8//03

PREPARED BY

**EXHIBIT "B"**Page Four of Four





950 Encore Way • Naples, Florida 34110 • Phone: 239.254.2000 • Fax: 239.254.2075

HM PROJECT #1999132 1/14/2004 PARCEL 204 REF. DWG. #B-3898-1

#### LEGAL DESCRIPTION

A PARCEL OF LAND LOCATED IN SECTION 25, TOWNSHIP 46 SOUTH, RANGE 25 EAST, LEE COUNTY, FLORIDA, BEING MORE PARTICULARLY DESCRIBED AS FOLLOWS:

COMMENCE AT THE INTERSECTION OF THE EAST LINE OF THE NORTHEAST QUARTER OF SECTION 25, TOWNSHIP 46 SOUTH, RANGE 25 EAST, LEE COUNTY, FLORIDA, WITH THE SOUTHEASTERLY RIGHT-OF-WAY LINE OF CORKSCREW ROAD, A 100.00 FOOT RIGHT-OF-WAY; THENCE RUN S.61°46'32"W., ALONG THE SOUTHEASTERLY RIGHT-OF-WAY LINE OF SAID CORKSCREW ROAD, FOR A DISTANCE OF 371.57 FEET TO A POINT 330.00 FEET WESTERLY OF, AS MEASURED AT RIGHT ANGLES TO, THE EAST LINE OF THE SOUTHEAST QUARTER OF SAID SECTION 25 AND THE POINT OF BEGINNING OF THE PARCEL OF LAND HEREIN DESCRIBED; THENCE CONTINUE S.61°46'32"W., ALONG THE SOUTHEASTERLY RIGHT-OF-WAY LINE OF SAID CORKSCREW ROAD, FOR A DISTANCE OF 112.37 FEET TO A POINT 430.00 FEET WESTERLY OF, AS MEASURED AT RIGHT ANGLES TO, THE EAST LINE OF THE SOUTHEAST QUARTER OF SAID SECTION 25; THENCE RUN S.01°05'07"E., PARALLEL WITH THE EAST LINE OF THE SOUTHEAST QUARTER OF SAID SECTION 25, FOR A DISTANCE OF 56.19 FEET TO A POINT 50.00 FEET SOUTHEASTERLY OF, AS MEASURED AT RIGHT ANGLES TO, THE SOUTHEASTERLY RIGHT-OF-WAY LINE OF SAID CORKSCREW ROAD; THENCE RUN N.61°46'32"E., PARALLEL WITH THE SOUTHEASTERLY RIGHT-OF-WAY LINE OF SAID CORKSCREW ROAD, FOR A DISTANCE OF 112.37 FEET TO A POINT 330.00 FEET WESTERLY OF, AS MEASURED AT RIGHT ANGLES TO, THE EAST LINE OF THE SOUTHEAST QUARTER OF SAID SECTION 25; THENCE RUN N.01°05'07"W., PARALLEL WITH THE EAST LINE OF THE SOUTHEAST QUARTER OF SAID SECTION 25, FOR A DISTANCE OF 56.19 FEET TO THE POINT OF BEGINNING; CONTAINING 0.129 ACRE, MORE OR LESS.

THIS PROPERTY IS SUBJECT TO EASEMENTS, RESERVATIONS OR RESTRICTIONS OF RECORD.

BEARINGS REFER TO THE EAST LINE OF THE SOUTHEAST QUARTER OF SECTION 25, TOWNSHIP 46 SOUTH, RANGE 25 EAST, LEE COUNTY, FLORIDA, AS BEING S.01°05'07"E.

HOLE MONTES, INC.
CERTIFICATION OF AUTHORIZATION LB #1772

JERRY LANGELMACHER

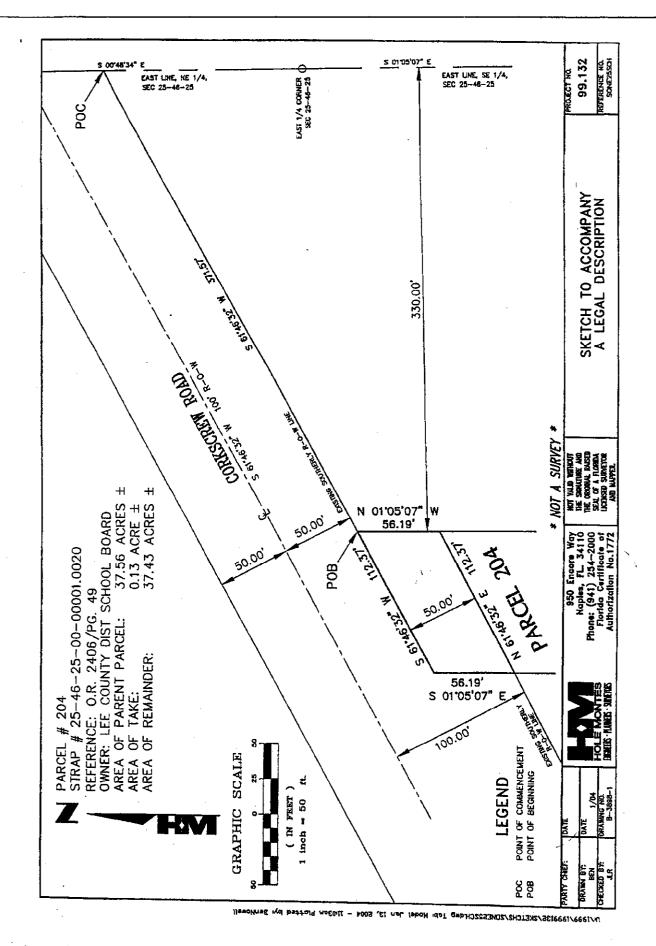
.P.S.M. #6130

STATE OF FLORIDA

- - ·

**EXHIBIT "C"**Page One of Six

W:\1999\1999132\LBGALBE\$B319\$-1.DOC



Page Two of Six



950 Encore Way • Naples, Florida 34110 • Phone: 239.254.2000 • Fax: 239.254.2075

HM PROJECT #1999132 1/14/2004 PARCEL 204-SE REF. DWG. #B-4364

#### LEGAL DESCRIPTION

A PARCEL OF LAND LOCATED IN SECTION 25, TOWNSHIP 46 SOUTH, RANGE 25 EAST, LEE COUNTY, FLORIDA, BEING MORE PARTICULARLY DESCRIBED AS FOLLOWS:

BEGIN AT THE MOST NORTHEASTERLY CORNER OF TRACT F-1, STONEYBROOK SUBDIVISION, ACCORDING TO THE PLAT THEREOF AS RECORDED IN PLAT BOOK 63 AT PAGES 1 THROUGH 50 OF THE PUBLIC RECORDS OF LEE COUNTY, FLORIDA, THE SAME BEING A POINT ON THE SOUTHEASTERLY RIGHT-OF-WAY LINE OF CORKSCREW ROAD; THENCE RUN N.61°46'32"E., PARALLEL WITH THE SOUTHEASTERLY RIGHT-OF-WAY LINE OF SAID CORKSCREW ROAD, FOR A DISTANCE OF 112.37 FEET; THENCE RUN S.61°46'32"W., FOR A DISTANCE OF 112.37 FEET; THENCE RUN S.61°46'32"W., FOR A DISTANCE OF 112.37 FEET TO A POINT ON THE BOUNDARY OF SAID TRACT F-1; THENCE RUN N.01°05'07"W. ALONG THE BOUNDARY OF SAID TRACT F-1, FOR A DISTANCE OF 16.86 FEET TO THE POINT OF BEGINNING; CONTAINING 1,685.58 SQUARE FEET, MORE OR LESS.

THIS PROPERTY IS SUBJECT TO EASEMENTS, RESERVATIONS OR RESTRICTIONS OF RECORD.

BEARINGS REFER TO THE SOUTHEASTERLY RIGHT-OF-WAY LINE OF CORKSCREW ROAD AS BEING N.61°46'32"E.

HOLE MONTES, INC. CERTIFICATION OF AUTHORIZATION LB #1772

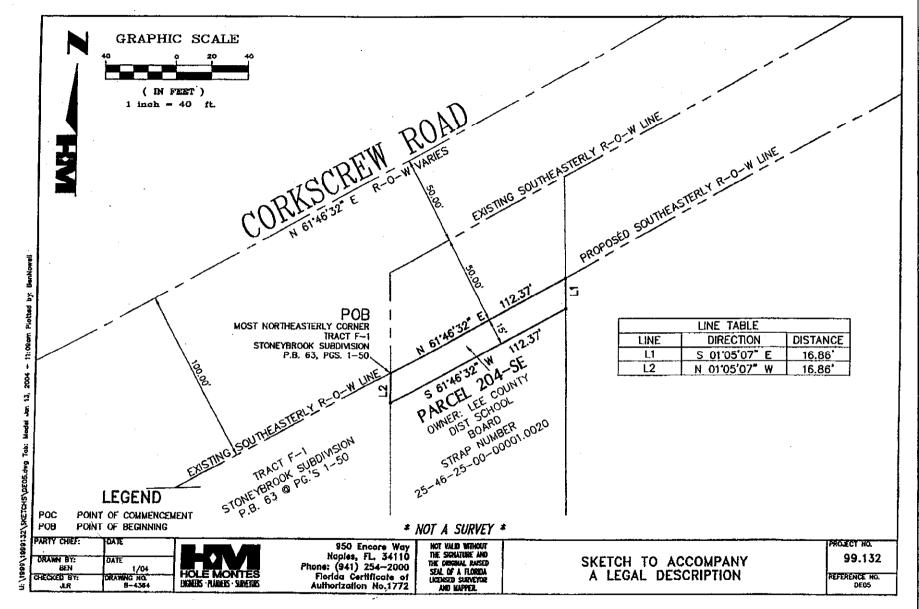
JERRY L-KIFFELMACHER

P.S.M. #6130

STATE OF FLORIDA

W:\1999\1999\334EGALDE5B4364DOC

**EXHIBIT "C"**Page Three of Six





950 Encore Way • Naples, Florida 34110 • Phone: 239,254,2000 • Fax: 239,254,2075

HM PROJECT #1999132 1/14/2004 PARCEL 204-TCE

LEGAL DESCRIPTION

A PARCEL OF LAND LOCATED IN SECTION 25, TOWNSHIP 46 SOUTH, RANGE 25 EAST, LEE COUNTY, FLORIDA, BEING MORE PARTICULARLY DESCRIBED AS FOLLOWS:

COMMENCE AT THE MOST NORTHEASTERLY CORNER OF TRACT F-1, STONEYBROOK SUBDIVISION, ACCORDING TO THE PLAT THEREOF AS RECORDED IN PLAT BOOK 63 AT PAGES 1 THROUGH 50 OF THE PUBLIC RECORDS OF LEE COUNTY, FLORIDA, THE SAME BEING A POINT ON THE SOUTHEASTERLY RIGHT-OF-WAY LINE OF CORKSCREW ROAD; THENCE RUN S.01°05'07"E., ALONG THE BOUNDARY OF SAID TRACT F-1, FOR A DISTANCE OF 16.86 FEET; THENCE RUN N.61°46'32"E., PARALLEL WITH THE SOUTHEASTERLY RIGHT-OF-WAY LINE OF SAID CORKSCREW ROAD, FOR A DISTANCE OF 23.88 FEET TO THE POINT OF BEGINNING OF THE PARCEL OF LAND HEREIN DESCRIBED; THENCE CONTINUE N.61°46'32"E., PARALLEL WITH THE SOUTHEASTERLY RIGHT-OF-WAY LINE OF SAID CORKSCREW ROAD, FOR A DISTANCE OF 70.77 FEET; THENCE RUN S.01°05'59"E., FOR A DISTANCE OF 130.04 FEET; THENCE RUN S.88°54'01"W., FOR A DISTANCE OF 48.77 FEET; THENCE RUN N.01°33'28"W., FOR A DISTANCE OF 71.60 FEET; THENCE RUN N.28°38'27"W., FOR A DISTANCE OF 29.52 FEET TO THE POINT OF BEGINNING; CONTAINING 5,998.43 SQUARE FEET, MORE OR LESS.

THIS PROPERTY IS SUBJECT TO EASEMENTS, RESERVATIONS OR RESTRICTIONS OF RECORD.

BEARINGS REFER TO THE SOUTHEASTERLY RIGHT-OF-WAY LINE OF CORKSCREW ROAD AS BEING N.61°46'32"E.

HOLE MONTES, INC.

CERTIFICATION OF AUTHORIZATION LB #1772

JERRY LATEFEL MACHER

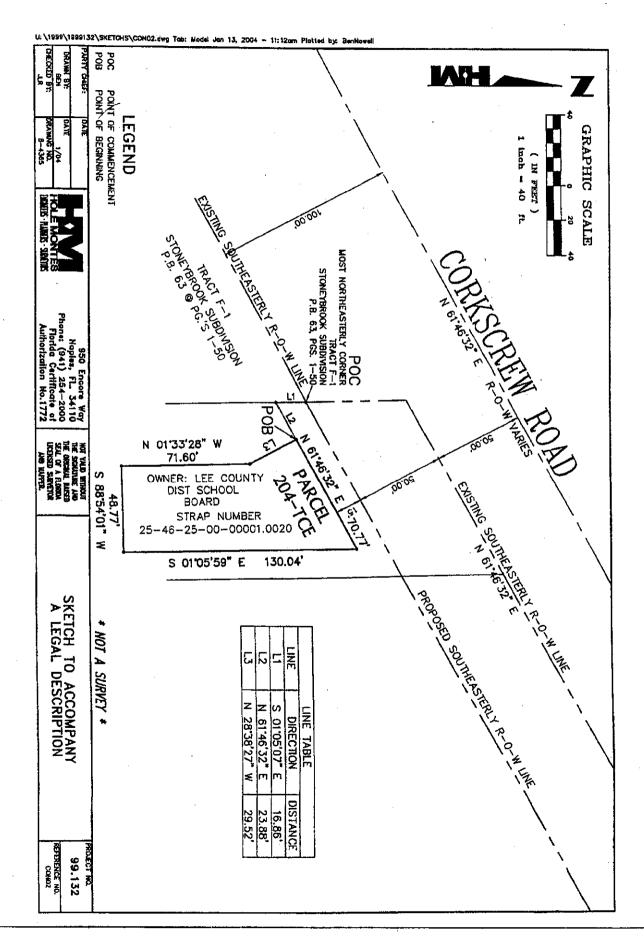
P.S.M. #6130

STATE OF FLORIDA

W:\1999x1999137\LEGALDESB4365.DOC

**EXHIBIT "C"**Page Five of Six

**EXHIBIT "C"**Page Six of Six



#### E.F. Gaines Surveying Services, Inc.



#### PIPELINE EASEMENT "A" FOR PINEWOODS WATER TREATMENT PLANT

Located on the Pinewoods Elementary School Property (Official Record Book 2406, Page 49) Section 25, Township 46 South, Range 25 East, Lee County, Florida

All that part of Section 25, Township 46 South, Range 25 East, Lee County, Florida being more particularly described as follows;

Commencing at the southeast corner of said Section 25; thence S.89°55'46"W. for 60.00 feet to the east line of Stoneybrook, according to the plat thereof as recorded in Plat Book 63, Pages 1 through 50, Public Records of Lee County, Florida; thence along said east line of Stoneybrook N.01°05'07"W. for 667.75 feet to the southeast corner of those lands as described in Official Record Book 2406, page 49, Public Records of Lee County, Florida; thence along the south line of said lands S.88°54'53"W. for 75.00 to the Point of Beginning of the Parcel herein described:

thence continue along the south line of said lands S.88°54'53"W. for 1309.27 feet to a point on a curve; thence along the southerly line of said lands, northwesterly 398.31 feet along the arc of a non-tangential circular curve concave to the southwest, having a radius of 730.00 feet, a delta angle of 31°15'45" and being subtended by a chord which bears N.54°23'50"W. for 393.39 feet to a point on said curve; thence leaving said curve and the southerly boundary of said lands N.39°24'04"W. for 53.25 feet; thence N.20°00'00"E, for 92.00 feet; thence S.70°00'00"E, for 31.00 feet; thence N.20°00'00"E, for 58.63 feet; thence N.90°00'00"E, for 20.50 feet; thence S.00°00'00"E, for 15.00 feet; thence S.90°00'00"W, for 10.00 feet; thence S.20°00'00"W. for 63.12 feet; thence N.70°00'00"W. for 31.00 feet; thence S.20°00'00"W. for 68.44 feet; thence S.39°24'04"E. for 40.61 feet to a point of a curve that lies 15 feet northeasterly of and parallel to the southerly line of aforesaid described lands; thence along said parallel line, southeasterly 362.88 feet along the arc of a non-tangential circular curve concave to the southwest, having a radius of 745.00 feet, a delta angle of 27°54'29" and being subtended by a chord which bears S.55°45'25"E. for 359.30 feet to a point on said curve; thence S.65°04'07"E. for 56.47 feet to a line which lies 15 feet northerly of and parallel with the south line of aforesaid described lands; thence along said parallel line N.88°54'53"E. for 1271.61 feet; thence S.01°05'07"E. for 15.00 feet to the Point of Beginning of the Parcel herein described;

Containing 29,420 Square Feet, more or less; Bearings are based on the east line of Section 25, Township 46 South, Range 25 East, Lee County, Florida being N.01°05'07"W.

Subject to easements, restrictions and reservations of record;

Prepared by:

Exhibit "D"
Page One of Six

E.F. Gaines Surveying Services, Inc.

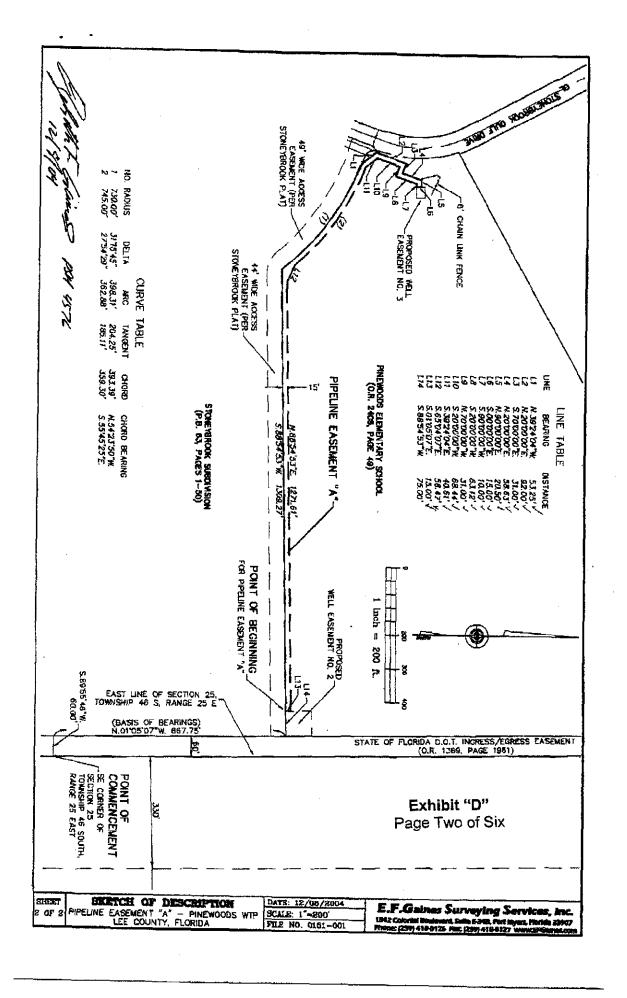
Elevabeth F. Gaines, PSM

Florida License No. 4576

Date

Not valid unless signed and embossed with the seal of the above named surveyor. See sheet 2 of 2 for the sketch that accompanies this legal description.

1342 Colonial Boulevard, Suite E-34B, Fort Myers, Florida 33907 Phone: 239-418-0126 • Fax: 239-418-0127 • www.EFGaines.com



#### E.F. Gaines Surveying Services, Inc.



#### WELL EASEMENT NO. 2 FOR PINEWOODS WATER TREATMENT PLANT

Located on the Pinewoods Elementary School Property (Official Record Book 2406, Page 49) Section 25, Township 46 South, Range 25 East, Lee County, Florida

All that part of Section 25, Township 46 South, Range 25 East, Lee County, Florida being more particularly described as follows;

Commencing at the southeast corner of said Section 25; thence S.89°55'46"W. for 60.00 feet to the east line of Stoneybrook, according to the plat thereof as recorded in Plat Book 63, Pages 1 through 50, Public Records of Lee County, Florida; thence along said east line of Stoneybrook N.01°05'07"W. for 667.75 feet to the southeast corner of those lands as described in Official Record Book 2406, page 49, Public Records of Lee County, Florida and the Point of Beginning of the Parcel herein described; thence along the south line of said lands S.88°54'53"W. for 75.00 feet; thence N.01°05'07"W. for 75.00 feet; thence N.88°54'53" E. for 75.00 feet to the east line of said described lands; thence S.01°05'07"E. for 75.00 feet to the Point of Beginning of the Parcel herein described;

Containing 5625 Square Feet, more or less; Bearings are based on the east line of Section 25, Township 46 South, Range 25 East, Lee County, Florida being N.01°05'07"W.

Subject to easements, restrictions and reservations of record;

Prepared by:

E.F. Games Surveying Services, Inc.

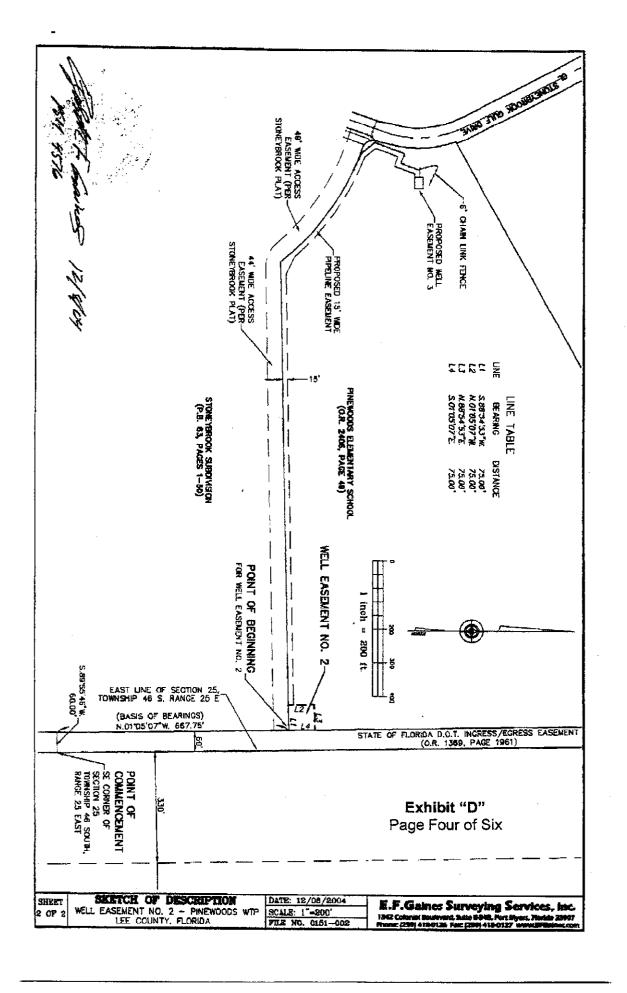
Elizebeth F Gaines; PSM

Flerida License No. 4576

Not valid timless signed and embossed with the seal of the above named surveyor.

See sheet 2 of 2 for the sketch that accompanies this legal description.

Exhibit "D"
Page Three of Six



### E.F. Gaines Surveying Services, Inc.



#### WELL EASEMENT NO. 3 FOR PINEWOODS WATER TREATMENT PLANT

Located on the Pinewoods Elementary School Property
(Official Record Book 2406, Page 49)
Section 25, Township 46 South, Range 25 East, Lee County, Florida

All that part of Section 25, Township 46 South, Range 25 East, Lee County, Florida being more particularly described as follows;

Commencing at the southeast corner of said Section 25; thence S.89°55'46"W. for 60.00 feet to the east line of Stoneybrook, according to the plat thereof as recorded in Plat Book 63, Pages 1 through 50, Public Records of Lee County, Florida; thence along said east line of Stoneybrook N.01°05'07"W. for 667.75 feet to the southeast corner of those lands as described in Official Record Book 2406, page 49, Public Records of Lee County, Florida; thence along the south line of said lands S.88°54'53"W. for 1384.27 to a point on a curve; thence along the southerly line of said lands northwesterly 398.31 feet along the arc of a non-tangential circular curve concave to the southwest, having a radius of 730.00 feet, a delta angle of 31°15'45" and being subtended by a chord which bears N.54°23'50"W. for 393.39 feet to a point on said curve; thence leaving said curve and the southerly boundary of said lands N.39°24'04"W. for 53.25 feet; thence N.20°00'00"E. for 92.00 feet; thence S.70°00'00"E. for 31.00 feet; thence N.20°00'00"E. for 58.63 feet; thence N.90°00'00"E. for 20.50 feet to the Point of Beginning of the Parcel herein described; thence N.00°00'00"E. for 10.00 feet; thence N.90°00'00"E. for 35.00 feet; thence S.90°00'00"W. for 25.00 feet; thence S.90°00'00"W. for 35.00 feet; thence N.90°00'00"E. for 15.00 feet to the Point of Beginning of the Parcel herein described;

Containing 875 Square Feet, more or less; Bearings are based on the east line of Section 25, Township 46 South, Range 25 East, Lee County, Florida being N.01°05'07"W.

Subject to easements, restrictions and reservations of record;

Prepared by:

E.F. Gaines Surveying Services, Inc.

Elizabeth F. Gaines, PSM

Florida License No. 4576

Date

Not valid unless signed and embossed with the seal of the above named surveyor. See sheet 2 of 2 for the sketch that accompanies this legal description.

Exhibit "D" Page Five of Six

