Lee County Board of County Commissioners Agenda Item Summary

Blue Sheet No. 20050940-UTL

08-02-200

Public Works

Utilities

5. Meeting Date:

Commissioner

Department

Division

8. Request Initiated:

1. Action Requested/Purpose:

Approve final acceptance by Resolution and recording of one (1) utility easement as a donation of water and gravity main extensions to provide potable water service, fire protection and sanitary sewer service to *Pangola*, a recently constructed 6-lot single-family residential development. This is a developer contributed asset project located on the northwest side of Hancock Bridge Parkway approximately ½ mile east of Orange Grove Boulevard.

2. What Action Accomplishes:

4. Departmental Category: 10

Administrative

SEENGROW PIBLUE SHEETSPANGOLA - WM EXT & GM EXT - EASE - FA-TAK BS 20050940.DOC-6/28/05 4:10 PM

Consent

Appeals

6. Agenda:

Places the water and gravity main extensions into operation and complies with the Lee County Utilities Operations Manual.

3. Management Recommendation:

Lee County Utilities requests that the County Manager's office recommend approval of this item.

7. Requirement/Purpose (specify)

Statute

Ordinance

Admin. Code

Pul	olic		X Other	A	pproval	By: _	H	<u> </u>	17/05 lities Director
Wa	łk-On						Rick Diad, P.	E., Uti	lities Director
9. Background: The Board granted permission to construct on 9/0 The installation has been inspected for conformal Satisfactory pressure and bacteriological testing of Satisfactory closed circuit television inspection of Record Drawings have been provided. Engineer's Certification of Completion has been Project location mapcopy attached. Warranty has been providedcopy attached. Waiver of lien has been providedcopy attached. Certification of Contributory Assets has been provided of the connection fees have been paid. Funds are available for recording fees in account SECTIONS 09 TOWNSHIP 44S R.				nce to the I of the wate of the gravit provided d. ovidedco	Lee County r system h ty collection -copy attack py attache D5360748	y Utiliti as been on syste ched. d. 700.504	es Operations completed. m has been pe	Manual	ł.
Department Director	Purchasing or Contracts	Human Resources	Other	County Attorney		Budge	t Services		County Manager / P.W. Director
J. Lavender Date / 8/2	N/A	N/A	T. Osterhout Date:	S. Coovert Date:	Analyst	Risk	Grants N	Mgr.	MAHEL. d. Lavender (10) Date: 7/8/05
11. Co	mmission Ac Approved Deferred Denied Other	tion:	- cache discourse to the	103 TAN 10 TAN 1			RECEIVED BY COUNTY ABYOM COUNTY ABYOM FORWARDED	10 PK	

FLORIDA DEPARTMENT OF REVENUE RETURN FOR TRANSFERS OF INTEREST IN REAL PROPERTY

FDOR10240300 DR-219 R. 07/98

Ш		(PLEASE READ II							
		Use black ink. Enter	numbers as 4 5 6			numbers as s			
1.	Parcel Identification Number (If Parcel ID not available	0 1 2 3 4	ָם כּיִּ	7 8 9	01	2345678	9	-	
	please call County Property Appraiser's Office)		09442	43300000	050-70-	90-110			
2.	Mark (x) all Multi-parcel		Transaction or cutout	on is a split			was improved ling(s) at time		
	that apply transaction?		another p	arcel?		of sale/tr	ansfer? →		
3.	Grantor (Seller):	ASEMENT DONA	TION BY			INS - SOM porate Name (
	3800 COLONIAL BL	First VD-#206	FORT	MYERS	FL Cor,	33912	()		
	Mailing Addre	ess	Ci	•	State	Zip Code	Phone No.		
4.	Grantee (Buyer): RICK DIA	Z, P.E. UTII	. DIREC	TOR FOR		BD. OF orate Name (CO. COMMI	<u> </u>	NERS
	P. O. BOX 3		FT. N	IYERS	FL Ooi,	33902	(239,4798	3181	
<u> </u>	Mailing Addre	ess	Ci Sale/Transi	•	State	Zip Code	Phone No.		
5.		005 \$		10	Λ	n Propert	' 11 🕰		
	Month Day	and the second s		earest dollar.)		U Located	in <u>1200</u>		
6.	•	ct/Agreement X Othe		e any mortgages or tstanding mortgage		? If "Yes",	YES	/	X NO
	Warranty Quit Cla			the nearest dollar.)	Œ	*	я.		0 0
R.	Deed To the best of your knowledge,	were there unusual circ	umstances o	r conditions to the s	sale/transfer	,	,		
	such as: Forced sale by court ord Sale of a partial or undivided inter-	ler? Foreclosure pendin	g? Distress S	Sale? Title defects?	Corrective D	eed? Mineral r	rights? YES	1	X NO
9.	Was the sale/transfer financed? \	res / X NO	If "Yes", plea	ase indicate type or	r types of fina	ncing:			
	0	allan Danidahad	Agreem		Other				
	Conventional S	eller Provided	Contrac	ot for Deed Institutional/					
	1 3 31	Commercial Industrial	Agricultu			nent Vacar	nt Acreage	Times	hare
	Mark (x) all that apply					×	N =		
	To the best of community and a		\/FO	/ × NO	\$				Cents
	To the best of your knowledge, included in the sale/transfer? If "Yo	es", please state the	YES		Ψ	*	y .	•	0 0
12.	amount attributable to the person Amount of Documentary Stamp Ta		ne nearest do	ollar.) <mark>↑ ↑ </mark>	\$			_	70
	If no tax is due in number 12, is de		oontany Stard	h ty Indexs 201	02(6) Florida	7: Statutes?	YES	7	NO
13.	II <u>no tax</u> is due in humber 12, is de		- 1	' F \	.02(0), 1 10/100	, Glatales .	TES	rage of the	, *
ı	this hitch toxplayer in singhing	Mary Paris, in the base of the second	of the tisting	of the on his medical	or a grant grant	4,	7/7	105	
L	Signature of Granton or Gran	des or Agent					_ Date		
	milian may have been under a								
	To be completed by the	e Clerk of the Circui	it Court's	Office		Clerks I	Date Stamp		
	This copy to Property	/ Appraiser							
(D. R. Book and								
Pa	age Number								
_	and	·							
Γ	ile Number		 						
Da	ite Recorded	/							

Day

Month

FLORIDA DEPARTMENT OF REVENUE RETURN FOR TRANSFERS OF INTEREST IN REAL PROPERTY

FDOR10240300 DR-219 R. 07/98

(PLEASE READ INSTRUCTIONS BEFORE COMPLETING) Enter numbers as shown below.

If typing, enter numbers as shown below.

Parcel Identification Number (If Parcel ID not available please call County Property Appraiser's Office)

0 1 2 3 4 5 6 7 8 9

0123456789

0944243300000050-70-90-110

2.	Mark (x) all that apply	Multi-pare	_		or cuto	ction is a split ut from r parcel?				Property with building of sale/tra	ing(s) a		
3.	Grantor (Seller):		EASEME	NT DONA				M.		S-SOM			•
	3800 CO	Last LONIAL	BLVD-#2	First 06	FORT	MYERS		FL		te Name (it 3912	f applica	able) \	
4.	Grantee (Buyer)	RICK	Address DIAZ, P.1		L. DIR		FOR	State LEE	CO. B			COMMIS	SIONERS
	Р.	O. BO	x 398	First	FT.	MYERS		FL		te Name (it 3 3 9 0 2	r applica 2 3	394798	181
_	Data of Colo/Too	•	Address		Salo/Tra	City nsfer Price		State	Z	ip Code	Phon	e No.	
Э.	Date of Sale/Tra	2 2	2005	\$		\$10			n n	Property		6 Count	ty Code
	Month	_ Day	Year	(Ro		nearest dolla	ır.)	•	0 0	Located	ın		
6.	Type of Docume		ontract/Agreemer r Deed	nt 🗶 Othe		Are any morto outstanding n				"Yes",		YES	× _{NO}
	Warranty Deed		uit Claim eed		(Round	to the neares	t dollar.)	\$.00
8.		your knowle		osure pendir	ng? Distres	s Sale? Title				? Mineral ri	ights?	YES	× NO
9.	Was the sale/tra	ansfer financ	ed? YES	× NC		olease indicat	e type o	r types o	f financin	ıg:			
	Convention	nal	Seller Provid	led	_	ract for Deed		Ot	her				
10.	Property Type: Mark (x) all that apply	Residenti	al Commercial	Industria	l Agricu		itutional. :ellaneou		vernmen	t Vacan	t A	Acreage	Timeshare
		sale/transfer able to the p	? If "Yes", please ersonal property	state the	YES		ON .	\$ \$		0.7	0		. 0 0
13.	. If <u>no tax</u> is due i	n number 12	2, is deed exemp	t from Docur	mentary Sta	amp Tax unde	ers. 201	02(6), F	lorida Sta	atutes?		YES	NO
I	over the te		en itto Britain v		i da Heriotzak	j dis site e et word be		}	en i. Na object			2/2/0	√
	Signature c	of Grant-Incr	Grantee or Ager				\mathcal{T}				_ Uate:	11	
	Tak sama Bir s					7							
	To be co	mpleted b	y the Clerk of	the Circu	it Court's	Office				Cle	erks D	ate Stam	p
	•	This copy	to Departm	ent of Re	venue								
	O. R. Book and age Number												
	and File Number												
Da	ate Recorded	Month	/ / /	Year									

RESOLUTION ESTABLISHING UTILITY ACCEPTANCE OF <u>DEVELOPER CONTRIBUTED ASSETS</u> IN LEE COUNTY, FLORIDA

WHEREAS, it is the desire of "Martins-Somrak Corporation", owner of record, to make a contribution to Lee County Utilities of <u>water</u> facilities (water main extension) and <u>sewer</u> facilities (gravity main extension) serving **"PANGOLA"**; and,

WHEREAS, Lee County Utilities requires proof of a Release of Lien, a warranty (one-year) on all labor and materials, an accurate value of contributed assets, and right-of-way and/or easement-indemnity granted for all systems being contributed to Lee County Utilities; and,

WHEREAS, all of the above information has been received and approved as complete by Lee County Utilities; and,

WHEREAS, Lee County Utilities has recommended to the Board of County Commissioners that the above-named system be accepted for ownership, operation, and maintenance.

NOW, THEREFORE, BE IT RESOLVED BY THE BOARD OF COUNTY COMMISSIONERS OF LEE COUNTY, FLORIDA, that the above facilities, for a contributed value of **\$54,826.25** is hereby ACCEPTED and acknowledged as an addition to Lee County Utilities.

THE FOREGOING RESOLUTION was of	Ffered by Commissioner	
who moved for its adoption. The m	notion was seconded by Commissing put to a vote, the vot	ioner -e was as
follows:	This put to a vote, the vot	e nas as
Commissioner Bob Janes:		_ (1)
Commissioner Douglas St. Ce	erny:	_ (2)
Commissioner Ray Judah:		_ (3)
Commissioner Tammy Hall:	<u></u>	_ (4)
Commissioner John Albion:		_ (5)
DULY PASSED AND ADOPTED this	day of	
ATTEST: CHARLIE GREEN, CLERK	BOARD OF COUNTY COMMISSIONERS OF LEE COUNTY, FLORIDA	;
Ву:	Ву:	
DEPUTY CLERK	CHAIRMAN	

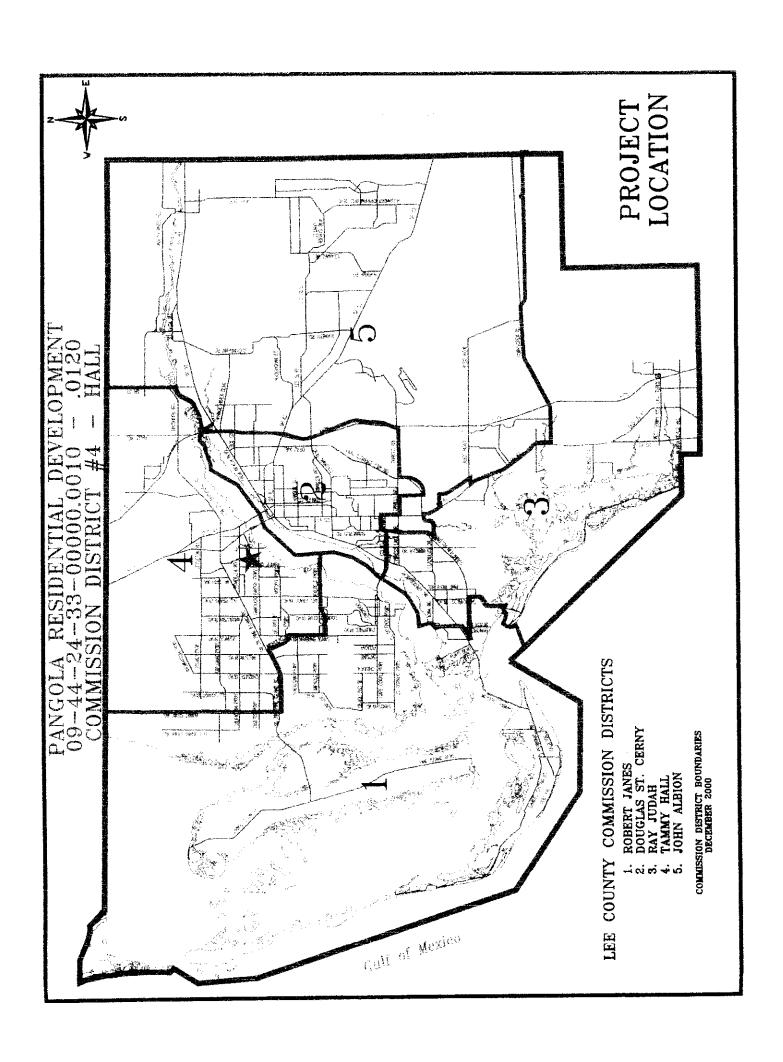
APPROVED AS TO FORM

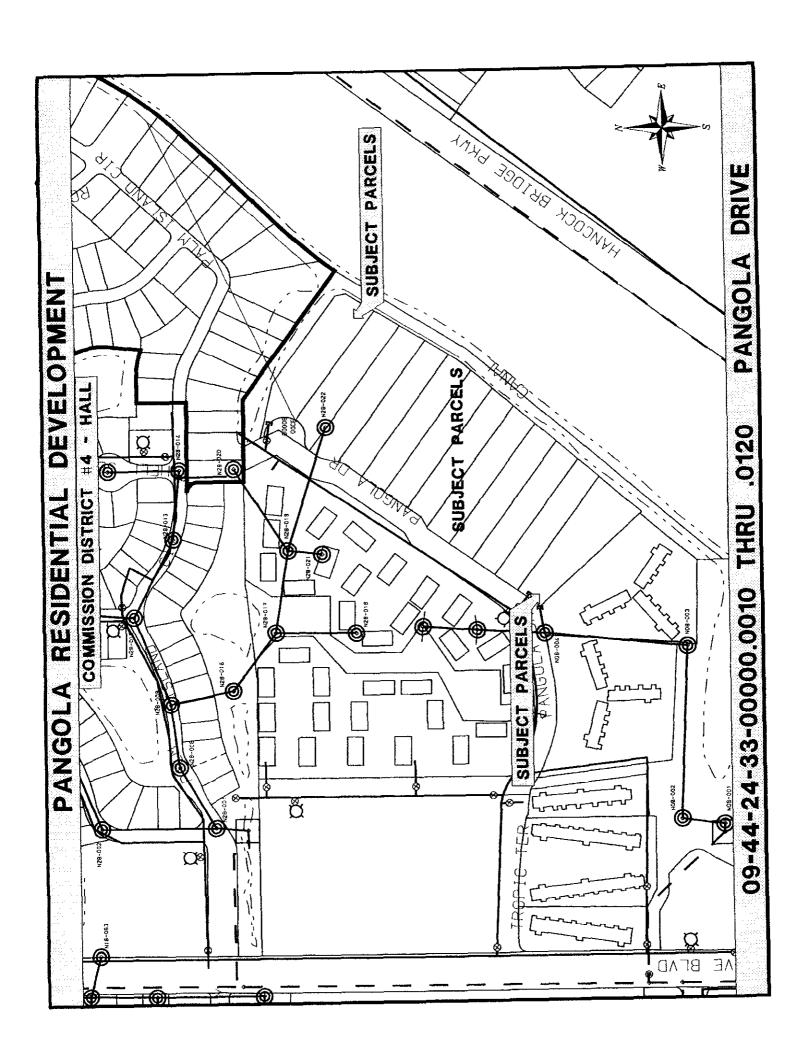
OFFICE OF COUNTY ATTORNEY

LETTER OF COMPLETION

	DATE: <u>1/26/05</u>
Department of Lee County Utilities Division of Engineering Post Office Box 398 Fort Myers, FL 33902	
Gentlemen:	
This is to certify that the water distribution and/or Pangola	sewage collection system(s) located in:
(Name of De were designed by me and have been constructed	
the approved plans	★ the revised plans, attached
and	
★ the approved specifications	the revised specifications, attached
Upon completion of the work, we observed the fo Bacterial Test, Pressure Test on Water Main, Gra	
Very truly yours, John T. Wojdak, WilsonMiller (Owner or Name of Corporation) (Signature)	
Project Manager, Associate (Title)	SEAL OF ENGINEERING FIRM







WARRANTY

THE UNDERSIGNED parties do hereby warrant and/or guaranty all work executed by the contractor on the <u>water and sewer systems</u> of <u>Pangola</u> to be free from defects in material and workmanship for a period of one (1) year from the date of acceptance by the Lee County Board of County Commissioners. The undersigned parties further agree that they will, at their own expense, repair and replace all such defective work and all other work damaged by said defective work under this Warranty-Guaranty

It is furthermore understood that the consideration for the giving of this warranty and/or guaranty is the requirement by the General Conditions and Specifications under which the contract was let that such warranty and/or guaranty would be given.

Michael Sappah	
(Name of Owner/Contractor)	
BY: Muhael Segre	
(Signature of Owner/Contractor)	

STATE OF	FL	
) SS:
COUNTY OF	Lee)

The foregoing instrument was signed and acknowledged before me this <u>12 th</u> day of <u>JAN</u>, 2005 by <u>Michael Sappah</u> who is personally known to me - _____, and who did not take an oath.

Notary Public Signature

BRUCE MONNIER
MY COMMISSION # DD 277360
EXPIRES: Decamber 25, 2007
Bonded Thru Budget Notary Services

Bruce Monnier
Printed Name of Notary Public

(Notary Seal & Commission Number)

WAIVER AND RELEASE OF LIEN UPON FINAL PAYMENT

The undersigned lienor, in consideration of the final payment in the amount of <u>Fifty Four Thousand Eight Hundred Twenty Six & 25/100's (\$54,826.25)</u> hereby waivers and releases its lien and right to claim a lien for labor, services, or materials furnished to <u>Martins-Somrak Corp</u> on the job of <u>Pangola</u> to the following described property:

Pangola (Name of Development/Project)	water distribution and sanitary sewer systems (Facilities Constructed)					
Pangola Rd N Fort Myers (Location)	09-44-24-33-0000.0010 and .0030 / .0050 / .0070 / (Strap # or Section, Township & Range)					
Dated on: June 20, 2005						
0:111						
By: Muluel Jen	B.J. Enterprises, Inc.					
(Signature of Authorized Representative)	(Name of Firm or Corporation)					
By: Michael Sappah	8102 Grady Dr					
(Print Name of Authorized Representative)	(Address of Firm or Corporation)					
Title: President	N Fort Myers, FL 33917-					
	(City, State & Zip Of Firm Or Corporation)					
Phone #: (239)731-2333 Ext.	Fax#: (239)731-5205					
STATE OF						
) SS:						
COUNTY OF Lee)						
The foregoing instrument was signed and acknowledged be	oforo mo this 20 th day of June 2005 ha					
Michael Sappah who is personally known to me						
who to percentary the time	, and who are not take all call.					
BRUCE MONNIER MY COMMISSION # DD 277360						
EXPIRES: December 25, 2007 (Notary Pub	lic Signature)					
Bonded Thru Budget Notary Services (1901all y 1 au	ne organic)					
Bruce Monn						
(Notary Seal & Commission Number) (Printed Nam	e of Notary Public)					

CERTIFICATION OF CONTRIBUTORY ASSETS

PROJECT NAME:	Pangola
STRAP NUMBER:	09-44-24-33-0000.0010 and .0030 / .0050 / .0070 / .0090 / .0110
LOCATION:	Pangola Rd N Fort Myers
OWNER'S NAME:	Martins-Somrak Corp
OWNER'S ADDRESS:	3800 Colonial Dr., Ste 206
OWNER'S ADDRESS:	Fort Myers,FL 33912-

TYPE UTILITY SYSTEM: POTABLE WATER

(Please provide separate 'Certifications' for potable water, sanitary sewer and effluent reuse facilities.)

DESCRIPTION AND COST OF MATERIAL, LABOR, AND SERVICES

Please list each element of the system from the drop-down list provided.

ITEM	SIZE	QUANTITY	UNIT	UNIT COST	TOTAL
FIRE HYDRANT ASSEMBLY Water Main		1.0	EA	\$4,525.00	\$4,525.00
GATE VALVE Water Main	4"	2.0	EA	\$525.00	\$1,050.00
ASSORTED FITTINGS Water Main	4"	8.0	EA	\$175.00	\$1,400.00
PVC C-900 DR-18 Water Main	4"	715.0	LF	\$12.75	\$9,116.25
SINGLE WATER SERVICE/COMPLETE Water Main	1"	6.0	EA	\$450.00	\$2,700.00
CL-50 DIP	4"	50.0	LF	\$19.50	\$975.00
		,			
	-		<u> </u>		
					
		<u>.</u>			
	·	············			
	· · · · · · · · · · · · · · · · · · ·				
TOTAL					\$19,766.25
(If more space is required, use additional forms(s).				······································	

(If more space is required, use additional forms(s).



RECEIVED APR 4 - 2005

I do hereby certify that the quantities of material and services described above are a true and accurate representation of the as-installed cost of the system being contributed to Lee County and corresponds with the record drawings.

	CERTIFYING:
	x Muluel Ann
	(Signature of Certifying Agent)
	Michael Sappah
	(Name & Title of Certifying Agent)
	B.J. Enterprises, Inc.
	(Name of Firm or Corporation)
	8102 Grady Dr
	(Address of Firm or Corporation)
	N Fort Myers, FL 33917 -
OTTA TO OF THE	
STATE OF <u>FL</u>)) SS:	
COUNTY OF Lee)	
	acknowledged before me this 12 th day of January, 2005 by known to me, and who did not take an oath.
Notary Public Signature	
Bruce Monnier Printed Name of Notary Public	BRUCE MONNIER MY COMMISSION # DD 277360 EXPIRES; December 25, 2007
	Bonded Thru Budget Notary Services
Notary Commission Number	(NOTARY SEAL)

CERTIFICATION OF CONTRIBUTORY ASSETS

PROJECT NAME:	Pangola
STRAP NUMBER:	09-44-24-33-0000.0010 and .0030 / .0050 / .0070 / .0090 / .0110
LOCATION:	Pangola Rd N Fort Myers
OWNER'S NAME:	Martins-Somrak Corp
OWNER'S ADDRESS:	3800 Colonial Dr., Ste 206
OWNER'S ADDRESS:	Fort Myers,FL 33912-

TYPE UTILITY SYSTEM: SANITARY SEWER

(Please provide separate 'Certifications' for potable water, sanitary sewer and effluent reuse facilities.)

DESCRIPTION AND COST OF MATERIAL, LABOR, AND SERVICES

Please list each element of the system from the drop-down list provided.

ITEM	SIZE	QUANTITY	UNIT	UNIT COST	TOTAL
MANHOLE Gravity Main	4'	5.0	EA	\$2,625.00	\$13,125.00
MANHOLE Gravity Main	6'	0.1	EA	\$3,850.00	\$3,850.00
PVC SDR-26 Gravity Main	8"	646.0	LF	\$22.50	\$14,535.00
SINGLE SEWER SERVICE W/CLEANOUT Gravity Main	4"	6.0	EA	\$450.00	\$2,700.00
REMOVE AND DISPOSE EX. M.H.	4'	1.0	EA	\$850.00	\$850.00
					74
TOTAL					\$35,060.00



Contractor's Certification of Contributory Assets – Form (May 2004)

 $C: \label{locality} C: \label{locality} Comments and Settings \label{locality} Bruce \ Monnier\ My \ Documents \ Volume \ ASSETS-TABTHRUFORM-Sewer. doc$

I do hereby certify that the quantities of material and services described above are a true and accurate representation of the as-installed cost of the system being contributed to Lee County and corresponds with the record drawings.

	CERTIFYING:
	x Mahal Lon
	(Signature of Certifying Agent)
	Mishael Saurah
	Michael Sappah (Name & Title of Certifying Agent)
	(Name & Title of Certifying Agent)
	B.J. Enterprises, Inc.
	(Name of Firm or Corporation)
	8102 Grady Dr
	(Address of Firm or Corporation)
	N. F
	N Fort Myers, FL 33917 -
STATE OF FL)	· ·
) SS: COUNTY OF Lee	
)	
The foregoing instrument was signed and a	acknowledged before me this 20 th day of June, 2005 by known to me, and who did not take an oath.
	and the time and the time and the time and time.
Near-Public Ci and	
Notary Public Signature	BRUCE MONNIER
Bruce Monnier	* ★ 【之道,* MY COMMISSION # DD 277360
Printed Name of Notary Public	EXPIRES: December 25, 2007 Bonded Thru Budget Notary Services
Notary Commission Number	(NOTARY SEAL)
rowry Commission rumoer	(NOTAKT SEAL)

LEE COUNTY
CONTractor's Certification of Contributory Assets – Form (May 2004)

TO: LEE COUNT	TY FINANCE DEPARTMENT		
FROM: UTIL	ITIES ENGINEERING	V#111463	
(Department)		BS 20050940-UTL	
SUE	GULLEDGE		
A. AUTHORIZATION			
office to incur expens	ttal authorizes the		
Purchase Order #	N/A for PANGOLA pr EASEMENT: MARTI	oject. NS-SOMRAK CORP.	
	360748700.504930	She Gulle	,
	NT TO MINUTES AFTER RECORDING, E GULLEDGE, UTILITIES	SUE GULLEDGE 6-28-05	Signature Authorization
B. SERVICE RECEIVE RECORDING	T 1 C T 1 CT 1 T 1		
O. R. COPIES	3		
PLAT COPIES	s		
CASE # INDE	X FEE		
DESCRIPTION OF SE	RECORDING		
AMOUNT OF FEE INC	CURRED \$		·
(date)	(DEPUTY CLERK)	
	THIS FORM GOES TO CASHIER WITH	(CUSTOMER) (DEPT.) I REGULAR RECEIPT ATTACHED	ŗ
C. INVOICE INFORMA	TION: (FOR CLERK'S DEPARTMENT ONLY)		
REC'D			
ENTERED			
CUST. #	500283		
INV. #			
PLEASE REMITTO:	Clerk's Accounting		

P.O. BOX 2396

FORT MYERS, FLORIDA 33902-2396

This Instrument Prepared By: Lee County Utilities 1500 Monroe Street - 3rd Floor Fort Myers, Florida 33901

Strap Number(s): 09-44-24-33-00000.0050, 09-44-24-33-00000.0070, 09-44-24-33-00000.0090 and 09-44-24-33-00000.0110

THIS SPACE RESERVED FOR RECORDING

GRANT OF PERPETUAL PUBLIC UTILITY EASEMENT

THIS INDENTURE is made and entered into this ____ day of _____ 20__, by and between Martins-Somrak Corporation, Owner, hereinafter referred to as GRANTOR(S), and LEE COUNTY, a political sub-division of the State of Florida, hereinafter referred to as GRANTEE.

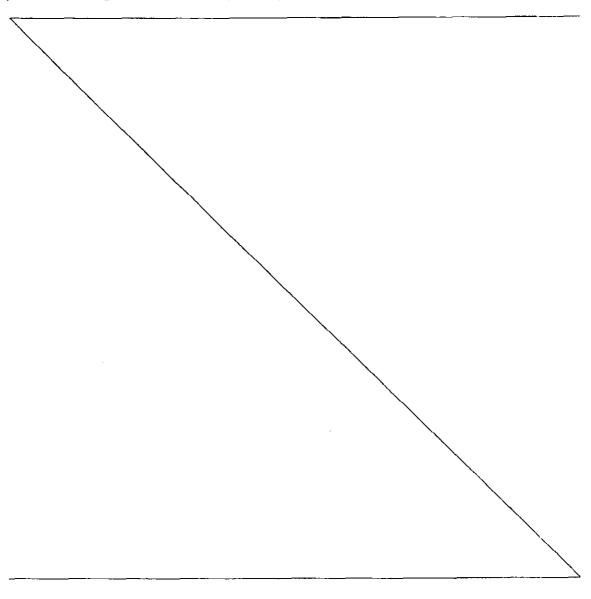
WITNESSETH:

- 1. For and in consideration of the sum of TEN DOLLARS (\$10.00) and other good and valuable consideration, the receipt of which is hereby acknowledged and accepted, GRANTOR hereby grants, bargains, sells and transfers to the GRANTEE, its successors and assigns, a perpetual public utility easement situated in Lee County, Florida, located and described as set forth in Exhibit "A", attached hereto and made a part hereof.
- 2. GRANTEE, its successors, appointees and assigns, are granted the right, privilege, and authority to construct, replace, renew, extend and maintain a wastewater collection and/or water distribution system, together with, but not limited to, all necessary service connections, manholes, valves, fire hydrants, lift stations and appurtenances, to be located on, under, across and through the easement which is located on the property described (Exhibit "A"), with the additional right, privilege and authority to remove, replace, repair and enlarge said system, and to trim and remove roots, trees, shrubs, bushes and plants, and remove fences or other improvements which may affect the operation of lines, mains and/or utility facilities.

- 3. The public utility easement will not be limited to any particular diameter size or type and/or number of connections to other water/sewer mains for providing water/sewer service to this and any adjacent properties. The total area of this public utility easement is reserved for utility lines, mains, or appurtenant facilities and for any landscaping (excluding trees), walkways, roadways, drainage ways, or similar uses. Houses, fences, buildings, carports, garages, storage sheds, overhangs, or any other structures or portions of structures may not be constructed on or placed within this easement at anytime, present or future, by GRANTOR, or its heirs, successors or assigns.
- 4. Title to all utilities constructed and/or placed hereunder by GRANTEE or its agents will remain in the GRANTEE, GRANTEE's successors, appointees, and/or assigns.
- 5. Subject to any pre-existing easements for public highways or roads, railroads, laterals, ditches, pipelines and electrical transmission or distribution lines and telephone and cable television lines covering the land herein described, GRANTOR(S) covenant that they are lawfully seized and possessed of the described real property (Exhibit "A"), have good and lawful right and power to sell and convey it, and that the said property is free from any and all liens and encumbrances, except as herein stated, and accordingly, GRANTOR(S) will forever defend the right, title and terms of this said easement and the quiet possession thereof by GRANTEE against all claims and demands of all other entities.
- 6. GRANTOR(S), its heirs, successors or assigns, agrees to assume all liability for any consequential damages to any houses, fences, buildings, carports, garages, storage sheds, overhangs, or any other structures or portions of structures subsequently constructed by GRANTOR(S) in violation of paragraph 3. within the above easement, which result from the required activities of the GRANTEE for any construction, maintenance or repairs to the utilities located within the above-described easement.
- 7. GRANTEE will be liable for money damages in tort for any injury to or loss of property, personal injury, or death caused by the negligent or wrongful act(s) or omission(s) of any official or employee of the GRANTEE while acting within the scope of the official's or employee's office or employment under circumstances in which a private person would be found to be liable in accordance with the general laws of the State of Florida, and subject to the limitations as set out in Section 768.28, Florida Statutes, as it may be revised, amended or renumbered from time to time.
- 8. GRANTEE will have reasonable right of access across GRANTOR's property for the purposes of reaching the described easement (Exhibit "A") on either paved or unpaved surfaces. Any damage to GRANTOR's property or permitted improvements thereon as the result of such access to the described easement or the construction, maintenance, or repairs located within the described easement shall be restored by GRANTEE, to the condition in which it existed prior to the damage, as is reasonably practicable.

- 9. By acceptance of this easement, the GRANTEE assumes no responsibility for ownership or maintenance of any associated roads. The easement is strictly for utility purposes.
- 10. This easement will be binding upon the parties hereto, their successors in interest and any assigns.

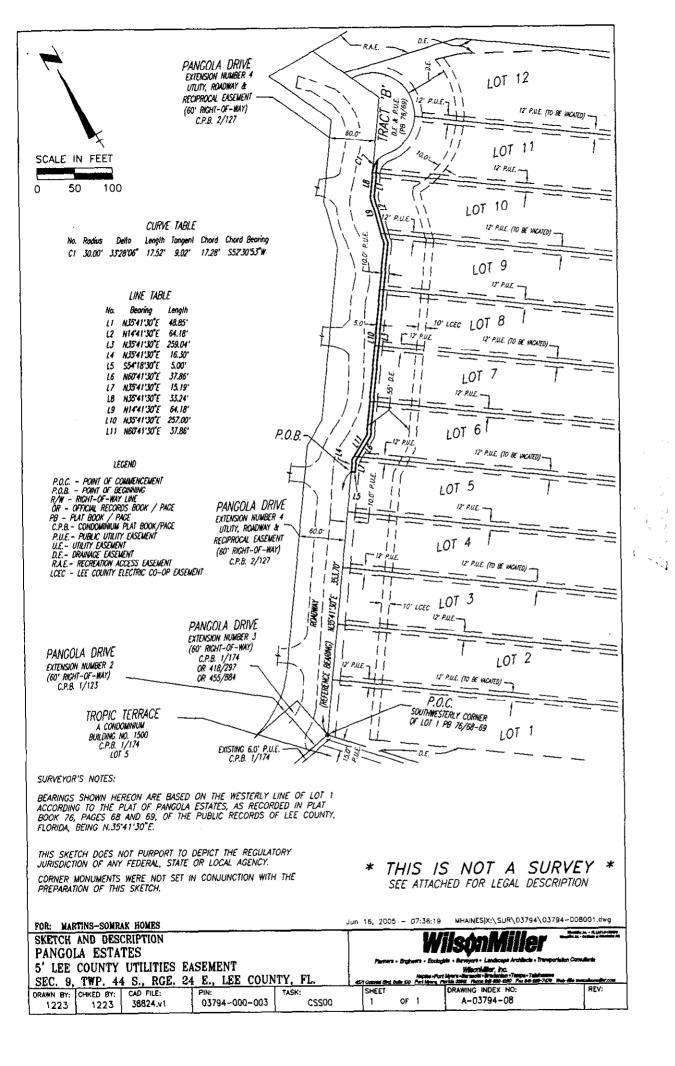




IN WITNESS WHEREOF, the GRANTOR has caused this document to be signed on the date and year first above written. BY: [1st Witness' Signature] [Signature Grantor's/Owner's] Type or Print Name] Type or Print Name PRESIDENT 12nd Witness Signature [Title] USTAVO NHRISALZ Type or Print Name STATE OF FLORIDA COUNTY OF Little The foregoing instrument was signed and acknowledged before me this 19 me of 1000 by who produced the following as identification or is personally know to me. and who did/did not take an oath. [stamp or seal] [Signature of Notary]

[Typed or Printed Name]

Approved and accepted for a	and on behalf of Lee County, Florida, this
day of	, 20
ATTEST: CHARLIE GREEN, CLERK	BOARD OF COUNTY COMMISSIONERS OF LEE COUNTY, FLORIDA
BY:	BY: Chairman
	APPROVED AS TO FORM
	BY: Office of the County Attorney





New Directions In Planning, Design & Engineering

LEGAL DESCRIPTION PANGOLA ESTATES 5' LEE COUNTY UTILITIES EASEMENT Section 9, Township 44 South, Range 24 East, Lee County, Florida

A five (5) foot wide easement lying within the plat of Pangola Estates, as recorded in Plat Book 76, pages 68 and 69, of the Public Records of Lee County, Florida, and being more particularly described as follows:

COMMENCE at the Northeast corner of Tropic Terrace, a condominium, Building #1500, as recorded in Condominium Plat Book 1, Page 174, of the aforementioned Public Records (said point also being the Southwesterly corner of Lot 1 according to the aforementioned plat of Pangola Estates); thence, along the Westerly boundary of said plat of Pangola Estates, N.35°41'30"E., 353.70 feet to the **POINT OF BEGINNING**; thence, continue, along said Westerly boundary of Pangola Estates for the following five (5) courses:

- 1. N.35°41'30"E., 16.30 feet;
- 2. N.60°41'30"E., 37.86 feet;
- 3. N.35°41'30"E., 257.00 feet;
- 4. N.14°41'30"E., 64.18 feet;
- 5. N.35°41'30"E., 33.24 feet;

thence, along the arc of a non-tangent circular curve concave to the Southeast and having for its elements a radius of 30.00 feet, a central angle of 33°28'06", a chord distance of 17.28 feet, a chord bearing of N.52°30'53"E., an arc distance of 17.52 feet; thence S.35°41'30"W., 48.85 feet; thence S.14°41'30"W., 64.18 feet; thence S.35°41'30"W., 259.04 feet; thence S.60°41'30"W., 37.86 feet; thence S.35°41'30"W., 15.19 feet; thence N.54°18'30"W., 5.00 feet to the **POINT OF BEGINNING**.

Said parcel contains 2,090 square feet, more or less.

Subject to easements, reservations, restrictions and rights of way of record.

This legal description is not valid without the signature and raised seal of a Florida licensed surveyor and mapper. Bearings referred to herein are based on the plat of Pangola Estates as recorded in Plat Book 76, pages 68 and 69, of the Public Records of Lee County, Florida, fixing the Westerly line of Lots 1 and 2 as N.35°41'30"E.

SEE ATTACHED SKETCH

Prepared by:

WilsonMiller, Inc.

Mark D. Haines

Professional Surveyor and Mapper No. LS5312

State of Florida

PIN: 03794-000-003 CSS00 ; Ref.: A-03794-05; Date: June 10, 2005

Offices strategically located to serve our clients 800.649.4336

6/16/05 Date

Fort Myers Office 4571 Colonial Boulevard • Fort Myers, Florida 33912 • 239.939.1020 • Fax 239.939-3412

wilsonmiller.com

