Lee County Board of County Commissioners Agenda Item Summary

Blue Sheet No. 20040565

I. REQUESTED MOTION:

ACTION REQUESTED: Approve the Resolution of Necessity for the acquisition and condemnation of parcels required for the Summerlin Road Six-Laning (Cypress Lake Drive to Boy Scout Drive), Project No. 6007.

<u>WHY ACTION IS NECESSARY</u>: The Board must formally approve the Resolution of Necessity prior to proceeding with condemnation of parcels necessary for the project.

WHAT ACTION ACCOMPLISHES: Allows the County to proceed with condemnation, if necessary, so parcels can be acquired for the Summerlin Road Six-Laning (Cypress Lake Drive to Boy Scout Drive), Project No. 6007.

	MENTAL CATE N DISTRICT #:	GORY: 12		A 12	A	3.	MEETING DA	ATE: 7-2004
4. AGENDA:		5. REQUIREM	/IENT/PURI	POSE:	6. <u>R</u>	EQUESTOR C	F INFORMATION	
CONSEN		(Specify)						
X ADMINISTRATIVE APPEALS		X STATUTE 73. 74. 125. 127 ORDINANCE				A. B. DEPARTMENT County Attorney		
PUBLIC		ADMIN. CODE			C. DI	C. DIVISION Litigation		
WALK ON TIME REQUIRED:	1	OTHER		BY _	BY John Renner Assistant County Attorney			
7.BACKGROU								
. BACKGROU	<u> </u>							
The Summerli	n Road Six-Lani	ing Project No	o. 6007 _l	provides for	construction	of overpas	s intersection	improvements at
College Parkw	ay, and widenir	ig the segme	nt of Sur	mmerlin Roa	id from Cypre	ess Lake D	rive to Boy S	cout Drive, in Fort
Myers, to a six	-lane roadway,	with sidewalk	s, bike p	oaths, storm	water drainag	e, and utili	ties.	
Amagazial afilia	Doodution of N	loopositu is to	auirad a	hould condo	mnation proc	eadings h	necessarifo	r the acquisition of
	ed for the projec		quii c a S	Hould Conde	milation proc	ecunys De	, necessary to	i inc acquisition of
parceis require	od for the project							
1								
8. MANAGE	MENT RECOMN	MENDATION!	8.					
U. INAINAGE	TILITI ILLOCITI	<u> </u>	<u>~.</u>					
			-					
		9.	RECO	<u>MMENDED</u>	<u>APPROVAL</u> :			
А	В	С	D	E		F		G
Department	Purchasing or	Human	Other	County	Bu	dget Servi		County Manager
Director	Contracts	Resources		Attorney	00 1		sk GC	
				- Line was	7 10 10			Ott 1.04
allement lot				1	6/15/04/16/1	F 04 14	ુ ા 'યાકાવા	06-16-09
10. COMN	IISSION ACTION	·		L	<u> </u>	CAL		
		•					COUN	VED BY TY ADMIN:
APPRO							0/1	1/04
DENIE DEFER	-			Rec.	by CoAtty		<u>\$3</u>	JM 367
OTHEI	₹			h_4	(2/1/10)		FORW/	Y ADMIN ARDED TO:
				vace:	1.00			1/2 / /
				Time:	7.5%	6/4/20	<i>ta 1</i>	:50pm
				Commo	A To	~ \Z	7	,

RESOLUTION OF NECESSITY OF THE BOARD OF COUNTY COMMISSIONERS OF LEE COUNTY, FLORIDA

WHEREAS, after consideration of the availability of alternative routes, the costs of the project, environmental factors, long range area planning, and safety concerns, The Board of County Commissioners of Lee County, Florida, desires to exercise its right to condemn property for public use or purpose, and that the property to be condemned is necessary for that use.

NOW, THEREFORE, BE IT RESOLVED BY THE BOARD OF COUNTY COMMISSIONERS OF LEE COUNTY FLORIDA, that:

The Capital Improvement Project provides for the construction of the Summerlin Road Six Laning, Project No. 6007, by acquiring the necessary land to expand the existing right-of-way for construction of overpass intersection improvements at College Parkway and the widening of Summerlin Road (designated a controlled access road per Resolution No. 93-11-112) from Cypress Lake Drive to Boy Scout Drive.

SECTION ONE: USE, NECESSITY AND DESCRIPTION OF PROPERTY

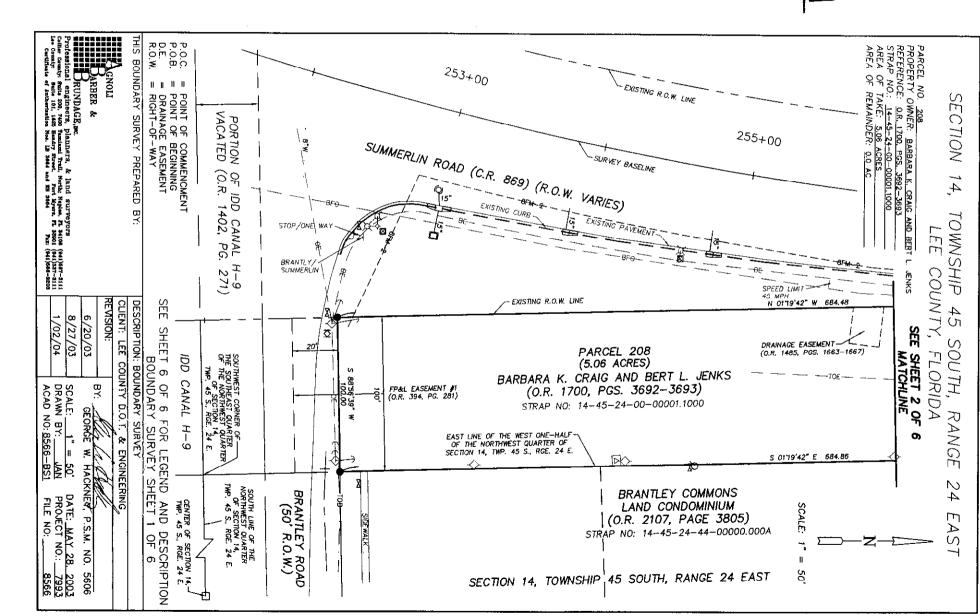
The Board of County Commissioners finds that the fee simple rights to property described in the attached Exhibit "A" are necessary for the Summerlin Road Six-Laning Project, and are being acquired for the following specific public use or purpose:

To improve traffic flow and transportation safety by providing right-of-way for an increased traffic flow for public as well as private vehicles, and improvement of evacuation routes. Provides for overpass intersection improvements at College Parkway, and widening this segment of Summerlin Road (designated a controlled access road per Resolution No. 93-11-112) to a six-lane roadway with sidewalk, bike path, stormwater drainage, and utilities. Exhibit "A" consists of Parcels 208, 209, 210, and 211.

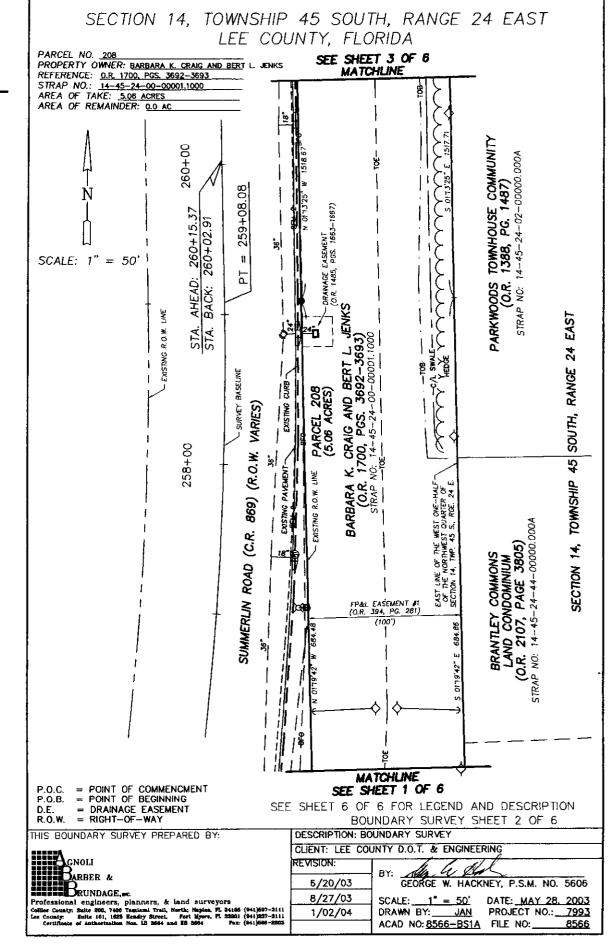
SECTION TWO: AUTHORITY AND ESTATE

By virtue of the authority granted to the Board of County Commissioners of Lee County by Chapters 73, 74, 125 and 127, Florida Statutes, and all other statutory or common law which grant to the Board of County Commissioners the power to institute and proceed with acquiring property under the exercise of the power of eminent domain, the Board of County Commissioners hereby authorizes and directs the County Attorney's Office to commence and prosecute any and all proceedings necessary to acquire the fee simple interest in the properties described in Exhibit "A" for the above described public use or purpose.

CHARLIE GREEN, CLERK BOARD OF COUNTY COMMISSIONE	The foregoing Resolution was	s offered by Commissio	oner, who moved its adoption.
Douglas St. Cerny Ray Judah Andrew W. Coy John E. Albion DULY PASSED AND ADOPTED this	The motion was seconded by Commi	ssioner, an	nd upon being put to a vote was as follows:
Douglas St. Cerny Ray Judah Andrew W. Coy John E. Albion DULY PASSED AND ADOPTED this	Deb Janes		
Ray Judah Andrew W. Coy John E. Albion DULY PASSED AND ADOPTED this		.	
Andrew W. Coy John E. Albion DULY PASSED AND ADOPTED this	•		
DULY PASSED AND ADOPTED this	·		
DULY PASSED AND ADOPTED this	·		
ATTEST: CHARLIE GREEN, CLERK By: Deputy Clerk LEE COUNTY, FLORIDA, BY ITS BOARD OF COUNTY COMMISSIONE Chairman APPROVED AS TO FORM:	John E. Albion		
ATTEST: CHARLIE GREEN, CLERK By: Deputy Clerk LEE COUNTY, FLORIDA, BY ITS BOARD OF COUNTY COMMISSIONE Chairman APPROVED AS TO FORM:			
CHARLIE GREEN, CLERK BOARD OF COUNTY COMMISSIONE By: Deputy Clerk Chairman APPROVED AS TO FORM:	DULY PASSED AND ADOPTED this	day of	_, 2004.
CHARLIE GREEN, CLERK BOARD OF COUNTY COMMISSIONE By: Deputy Clerk Chairman APPROVED AS TO FORM:			
Deputy Clerk Chairman APPROVED AS TO FORM:	ATTEST:	LE	EE COUNTY, FLORIDA, BY ITS
Deputy Clerk Chairman APPROVED AS TO FORM:	CHARLIE GREEN, CLERK	ВС	OARD OF COUNTY COMMISSIONERS
Deputy Clerk Chairman APPROVED AS TO FORM:			
		Ch	nairman
Office of County Attorney		AF	PPROVED AS TO FORM:
•		—- Of	ffice of County Attorney



Page 2 of 11



Page 3 of 11

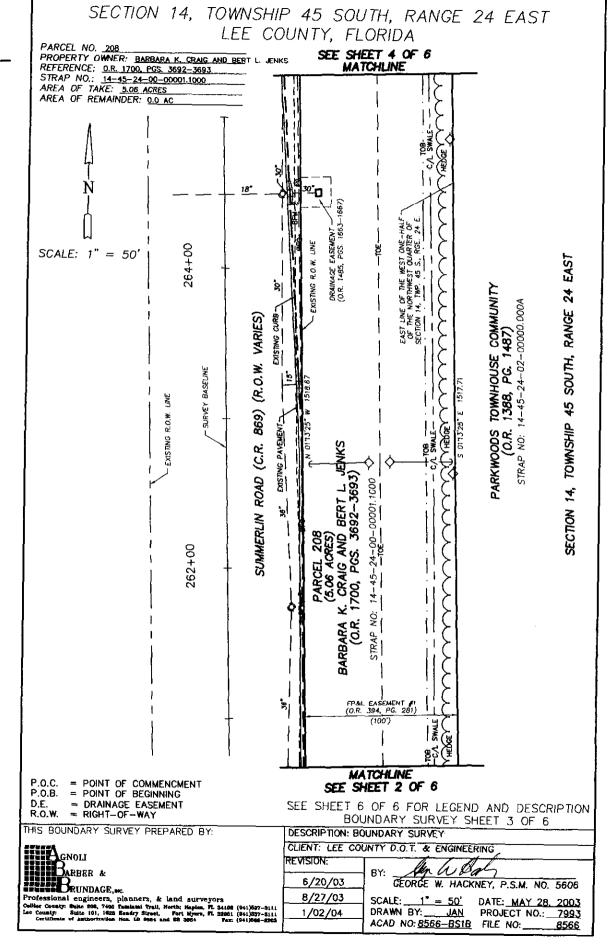


Exhibit "A"
Page 4 of 11

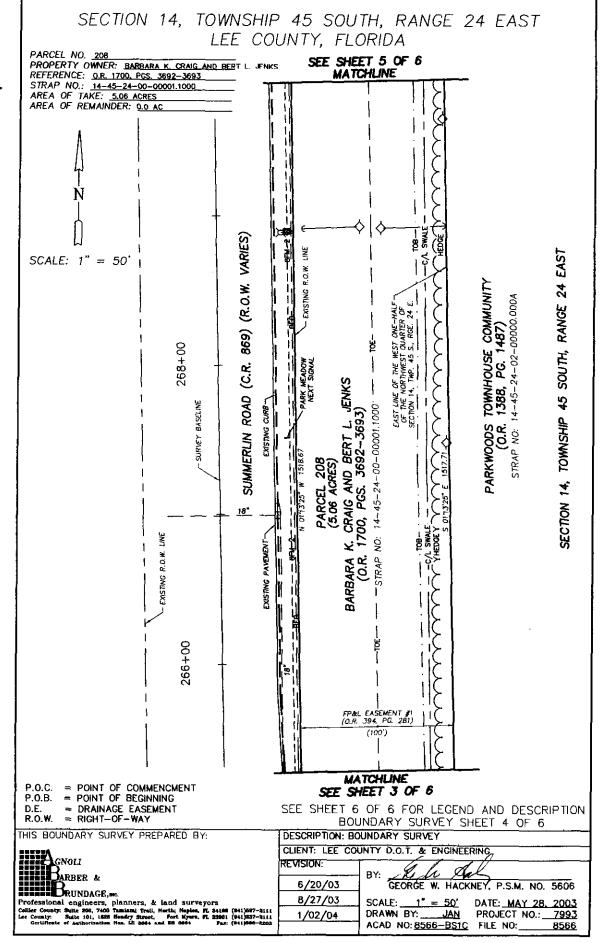
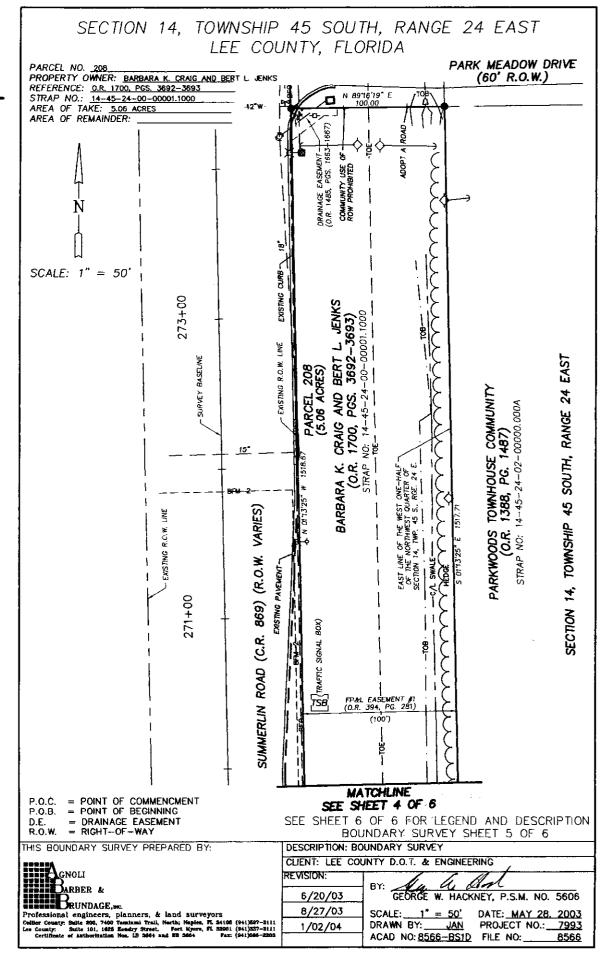


Exhibit "A"

Page 5 of 11



Page 6 of ||

SECTION 14, TOWNSHIP 45 SOUTH, RANGE 24 EAST LEE COUNTY, FLORIDA

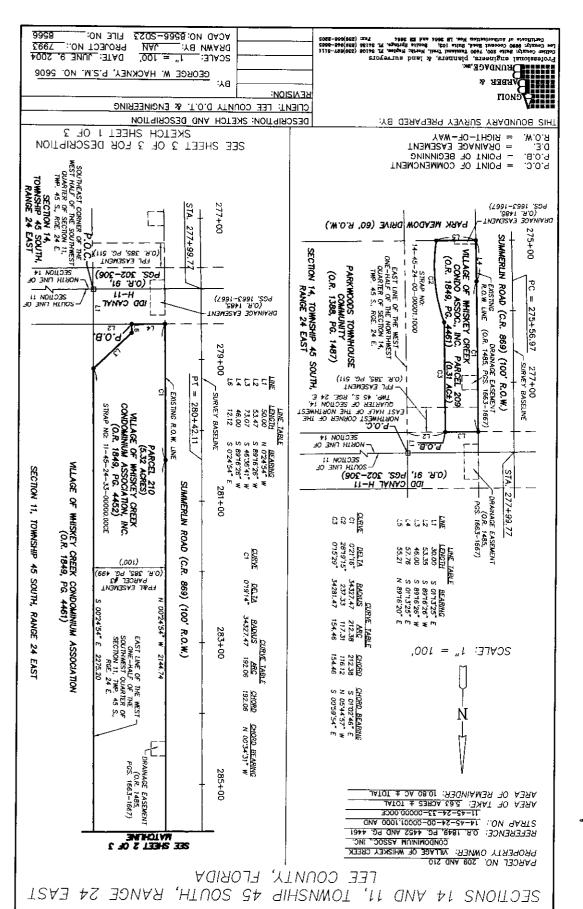
LEGAL DESCRIPTION OF PARCEL 208

A PARCEL OF LAND LYING IN SECTION 14, TOWNSHIP 45 SOUTH, RANGE 24 EAST, LEE COUNTY, FLORIDA, BEING MORE PARTICULARLY DESCRIBED AS FOLLOWS;

ALL THAT PART OF THE WEST ONE—HALF (W 1/2) OF THE NORTHWEST ONE QUARTER (NW 1/4) OF THE AFORESAID SECTION 14 LYING EAST OF THE SUMMERLIN ROAD (C.R. 869) RIGHT OF WAY AND LYING NORTH OF BRANTLEY ROAD, AND LYING SOUTH OF PARK MEADOWS DRIVE;

CONTAINING 5.06 ACRES OF LAND, MORE OR LESS;

	EXISTING SYMBOLS LEGEND SIGN BELEC. BOX C WATER HYDRANT C ELECTRIC MAN HOLE D ELECTRIC TRANS. E GUY WIRE C GUY WIRE C GUY WIRE C S SANITARY SEWER M CATCH BASS C POLELIGHT C STORM DRAIN MANI C-POWER POLE—CONCRETE C POWER POLE—WOOD D MITERED END SECTION SURVEYORS NOTES: 1. UNDERGROUND UTILITIES LOCATIONS HEREON A	* NUMBER INDICATES PIPE SIZE IN INCHES
	THIS BOUNDARY SURVEY PREPARED BY:	DESCRIPTION: BOUNDARY SURVEY
1	<u> </u>	CLIENT: LEE COUNTY D.O.T. & ENGINEERING
	GNOLI BARBER & BRUNDAGE, suc. Professional engineers, planners, & land surveyors Collect County: State 500, 7000 Tamalami Tvall, North; Naples, FL 84106 (941)897-3111 Lee County: State 101, 1823 Sendry Street, Fort Syurs, FL 23001 (941)837-3411 Certificate of Asthortsution Nos. 18 2004 and ES 2004 Fax: (941)696-2203	BY:



"A" jidinx3

Exhibit "A" Page 8 of ||

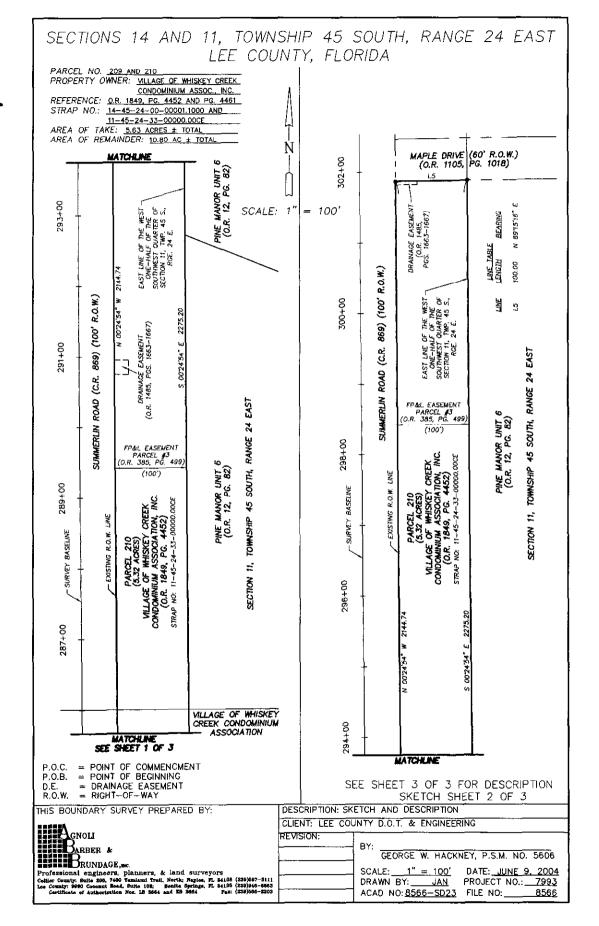


Exhibit "A" Page 9 of 11

SECTIONS 14 AND 11, TOWNSHIP 45 SOUTH, RANGE 24 EAST LEE COUNTY, FLORIDA

LEGAL DESCRIPTION OF PARCEL 209

A PARCEL OF LAND LYING IN SECTION 14, TOWNSHIP 45 SOUTH, RANGE 24 EAST, LEE COUNTY FLORIDA, BEING A PART OF THE LANDS AS DESCRIBED IN OFFICIAL RECORDS BOOK 1803 PAGES 490-492, PUBLIC RECORDS OF LEE COUNTY, FLORIDA AND BEING MORE PARTICULARLY DESCRIBED AS FOLLOWS;

COMMENCING AT THE NORTHWEST CORNER OF THE EAST 1/2 OF THE NORTHWEST 1/4 OF SAID SECTION 14;

SAID SECTION 14;
THENCE SOUTH 1'3'25" EAST ALONG THE WEST LINE OF SAID FRACTION A
DISTANCE OF 30.00 FEET TO THE SOUTHERLY LINE OF IDD CANAL H-11;
THENCE LEAVING SAID WESTERLY LINE SOUTH 89'16'26" WEST ALONG SAID
SOUTHERLY LINE A DISTANCE OF 53.35 FEET TO THE POINT OF BEGINNING OF THE
PARCEL HEREIN BEING DESCRIBED;
THENCE CONTINUING ALONG SAID SOUTHERLY LINE SOUTH 89'16'26" WEST A
DISTANCE OF 46.00 FEET TO AN INTERSECTION WITH THE EASTERLY RIGHT OF WAY
LINE OF SAID SUMMERLIN ROAD AND THE ARC OF A NON-TANGENT CURVE CONCAVE
EASTERLY AND WHOSE RADIUS BEARS NORTH 89'07'52" EAST A DISTANCE OF
34327.47 FEET;

34327 47 FFFT

THENCE SOUTHERLY ALONG THE ARC OF SAID CURVE AND ALONG SAID EASTERLY RIGHT OF WAY LINE THROUGH A CENTRAL ANGLE OF 0'21'16" AN ARC DISTANCE OF 212.38 FEET;

OF 212.30 FEEL;

THENCE CONTINUING ALONG SAID EASTERLY RIGHT OF WAY LINE SOUTH 113'25"

EAST A DISTANCE OF 57.76 FEET TO AN INTERSECTION WITH THE NORTHERLY RIGHT OF WAY LINE OF SAID PARK MEADOW DRIVE;

THENCE NORTH 89'16'20" EAST ALONG SAID NORTHERLY RIGHT OF WAY LINE A DISTANCE OF 55.21 FEET TO THE BEGINNING OF A NON-TANGENT CURVE CONCAVE

WESTERLY AND WHOSE RADIUS BEARS NORTH 81'35'19" WEST A DISTANCE OF 237.33 FEET;

THENCE NORTHERLY ALONG THE ARC OF SAID NON-TANGENT CURVE THROUGH A THENCE NORTHERLY ALONG THE ARC OF SAID NON-TANGENT CURVE THROUGH A CENTRAL ANGLE OF 28'19'15" AN ARC DISTANCE OF 117.31 FEET TO THE BEGINNING OF THE ARC OF A NON TANGENT CURVE CONCAVE EASTERLY AND WHOSE RADIUS BEARS NORTH 88'58'22" EAST A DISTANCE OF 34281.47 FEET; THENCE NORTHERLY ALONG THE ARC OF SAID CURVE THROUGH A CENTRAL ANGLE OF 0' 15'29" AN ARC DISTANCE OF 154.46 FEET TO AN INTERSECTION WITH THE AFOREMENTIONED SOUTHERLY LINE OF IDD CANAL H-11 AND THE POINT OF BEGINNING OF THE PARCEL HEREIN DESCRIBED;

CONTAINING 0.31 OF AN ACRE OF LAND MORE OR LESS:

LEGAL DESCRIPTION OF PARCEL 210

A PARCEL OF LAND LYING IN SECTION 11, TOWNSHIP 45 SOUTH, RANGE 24 EAST, LEE COUNTY, FLORIDA, SAID PARCEL BEING A PORTION OF THE LANDS DESCRIBED IN OFFICIAL RECORDS BOOK 1849, PAGE 4452 PUBLIC RECORDS OF LEE COUNTY FLORIDA AND BEING MORE PARTICULARLY DESCRIBED AS FOLLOWS;

COMMENCING AT THE SOUTHEAST CORNER OF THE WEST 1/2 OF THE SOUTHWEST 1/4 OF SAID SECTION 11;

COMMENCING AT THE SOUTHEAST CURNER OF THE WEST 1/2 OF THE SOUTHWEST 1/4
OF SAID SECTION 11;
THENCE NORTH 0'24'54" WEST ALONG THE EASTERLY LINE OF SAID FRACTION A
DISTANCE OF 50.00 FEET TO THE NORTHERLY LINE OF IDD CANAL H-11;
THENCE SOUTH 89'6'26" WEST ALONG SAID NORTHERLY LINE A DISTANCE OF 53.47
FEET TO THE POINT OF BEGINNING OF THE PARCEL HEREIN BEING DESCRIBED;
THENCE CONTINUING ALONG SAID NORTHERLY LINE SOUTH 89'16'26" WEST A
DISTANCE OF 46.00 FEET TO AN INTERSECTION WITH THE EASTERLY LINE OF
SUMMERLIN ROAD (C.R. 869) (100' R.O.W.) AND THE ARC OF A NON-TANGENT CURVE
CONCAVE EASTERLY AND WHOSE RADIUS BEARS NORTH 89'15'52" EAST A
DISTANCE OF 34327.47 FEET;
THENCE NORTHERLY ALONG THE ARC OF SAID NON-TANGENT CURVE AND ALONG
SAID EASTERLY LINE OF SUMMERLIN ROAD THROUGH A CENTRAL ANGLE OF
0'9'14" AN ARC DISTANCE OF 192.06 FEET;
THENCE CONTINUING ALONG SAID EASTERLY RIGHT OF WAY LINE NORTH 0'24'54"
WEST A DISTANCE OF 2144.74 FEET TO AN INTERSECTION WITH THE SOUTHERLY LINE
OF MAPLE DRIVE (60' R.O.W.);
THENCE LEAVING SAID EASTERLY LINE NORTH 89'15'16" EAST A DISTANCE OF
100.00 FEET TO AN INTERSECTION WITH THE EASTERLY LINE OF THE AFOREMENTIONED
WEST 1/2 OF THE SOUTHWEST 1/4 OF SAID SECTION 11 A DISTANCE OF 100.00 FEET;
THENCE SOUTH 0'24'54" EAST ALONG SAID EASTERLY LINE OF THE AFOREMENTIONED

THENCE SOUTH 0'24'54" EAST ALONG SAID EASTERLY LINE A DISTANCE OF 2275.20

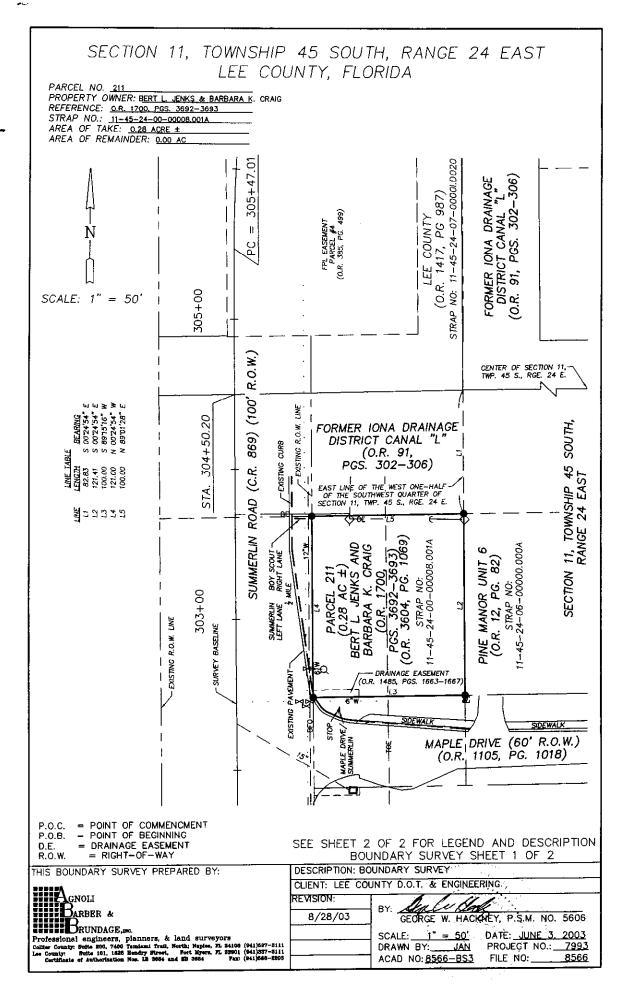
THENCE LEAVING SAID EASTERLY LINE SOUTH 46"36"41" WEST A DISTANCE OF 73.07

THENCE SOUTH 0'24'54" EAST A DISTANCE OF 12.12 FEET TO AN INTERSECTION WITH THE AFOREMENTIONED NORTHERLY LINE OF IDD CANAL H-11 AND THE POINT OF BEGINNING OF THE PARCEL HEREIN DESCRIBED;

CONTAINING 5.32 ACRES OF LAND MORE OR LESS:

		DESCRIPTION SHEET 3 OF 3
THIS BOUNDARY SURVEY PREPARED BY:	DESCRIPTION: SK	ETCH AND DESCRIPTION
IIIIA GNOLI	CLIENT: LEE COL	JNTY D.O.T. & ENGINEERING
Barber & Brundage, mc.	REVISION:	BY: GEORGE W. HACKNEY, P.S.M. NO. 5606
Professional engineers, planners, & land surveyors Collec County: Suite 260, 7400 Tamismi Trail, North; Maples, Pt. 34106 (233)687-2111 Lee County: 9900 Geocaut Read, Suite 1015; Benite Syrings, FI 54155 (286)646-8683 Certificate of Authorisation Nos. LE 3664 and EB 3664 Far: (239)666-2203		SCALE: N.T.S. DATE: JUNE 9, 2004 DRAWN BY: JAN PROJECT NO.: 7993 ACAD NO: 8566-SD23 FILE NO: 8566

Exhibit "A"
Page 10 of 11



Page 11 of 11

SECTION 11, TOWNSHIP 45 SOUTH, RANGE 24 EAST LEE COUNTY, FLORIDA

LEGAL DESCRIPTION OF PARCEL 211

A PARCEL OF LAND LYING IN SECTION 11, TOWNSHIP 45 SOUTH, RANGE 24 EAST, LEE COUNTY, FLORIDA, SAID PARCEL BEING A PORTION OF THE LANDS DESCRIBED IN OFFICIAL RECORDS BOOK 1700, PAGES 3692—3693 PUBLIC RECORDS OF LEE COUNTY FLORIDA AND BEING MORE PARTICULARLY DESCRIBED AS FOLLOWS;

ALL THAT PART OF THE WEST 1/2 OF THE SOUTHWEST 1/4 OF SAID SECTION 11 LYING EAST OF SUMMERLIN ROAD (C.R. 869) (100' R.O.W.) AND LYING NORTH OF MAPLE DRIVE AND LYING SOUTH OF IDD CANAL "L";

CONTAINING 0.28 OF AN ACRE OF LAND MORE OR LESS;

SURVEYORS NOTES:

1. UNDERGROUND UTILITIES LOCATIONS HEREON ARE APPROXIMATE.

EXISTING SYMBOLS LEGEND

FM VALVE ELEC. BOX WATER HYDRANT * NUMBER INDICATES PIPE SIZE IN INCHES ________STORM SEWER ELECTRIC MAN HOLE WATER METER ® X € ELECTRIC TRANS. WATER VALVE .W W . _ WATER MAIN GUY WIRE SANITARY SEWER MANHOLE LAMP POST STORM CATCH BASIN POLELIGHT STORM DRAIN MANHOLE DRAINAGE INLET POWER POLE-CONCRETE MITERED END SECTION POWER POLE-WOOD TENSION POLE BOUNDARY SURVEY SHEET 2 OF 2 THIS BOUNDARY SURVEY PREPARED BY: DESCRIPTION: BOUNDARY SURVEY CLIENT: LEE COUNTY D.O.T. & ENGINEERING Agnoli Barber & Brundage,sec REVISION: 8/28/03 GEORGE W. HACKNEY, P.S.M. NO. 5606 SCALE: N.T.S. DATE: JUNE 3, 2003 DRAWN BY: JAN PROJECT NO.: 7993 Professional engineers, planners, & land surveyors Coller County: Suite 200, 7400 Fandami Tradi, North: Naples, El 34106 (941)697-3111 Les County: Suite 101, 1825 Headry Sirved, Fort Syers, Fl. S3001 (941)537-3111 Cartificate of Authorization Nos. 12 3084 and El 8864. Par. (941)568-2203 7993 ACAD NO: 8566-BS3 FILE NO:

EXISTING LINE-TYPE LEGEND