LEE COUNTY BOARD OF COUNTY COMMISSIONERS BLUE SHEET NO: 20040515-UTL

AGENDA ITEM SUMMARY

1. REQUESTED MOTION:
ACTION REQUESTED:
Approve final acceptance, by Resolution, and recording of one (1) Utility Easement as a donation of a water main extension, fire hydrant, 6" diameter fire line and a force main connection serving SUNCOAST CONTRACTORS SUPPLY. This is a Developer Contributed asset project located on the south side of Kutak Road, approximately 1,000 feet east of Metro Parkway.

WHY ACTION IS NECESSARY:

To provide potable water service, fire protection and sanitary sewer service to the recently constructed industrial building.

WHAT ACTION ACCOMPLISHES:

Places the water main and force main into operation and complies with the Lee County Utilities Operations Manual.

COMMISSION DISTRICT #: 2									
4. AGENDA:		5. REQUIRE	MENT/PURPOSE	<u>6.</u>	6. REQUESTOR OF INFORMATION:				
X CONSENT ADMINISTRA APPEALS PUBLIC WALK ON TIME REQUI		(Specify)STATUTEORDINANGADMIN. COX_OTHER_R	CEODE	B.	A. COMMISSIONER: B. DEPARTMENT: Lee County-Public Works C. DIVISION/SECTION: Utilities Division Rick Diaz, P.E., Utilities Director DATE: 5 20 64				
7. BACKGROUND:									
Fire hydrants, fire lines and force mains considered as single service connections do not require permission to construct by the Board, therefore, no previous Blue Sheet number is provided. The only portion of the force main constructed that will be accepted as a contributory asset is the tapping sleeve and valve which connects the private force main to the existing LCU force main adjacent to the subject parcel. The force main constructed will serve this project only. The installation has been inspected for conformance to the Lee County Utilities Operations manual. Satisfactory pressure and bacteriological testing has been completed. Record drawings have been received. Engineer's Certification of Completion has been provided—copy attached. Warranty has been provided—copy attached. Waiver of Lien has been provided—copy attached. Certification of Contributed Assets has been provided—copy attached. 100% connection/capacity fees have been paid. Sanitary sewer service will be provided by Lee County Utilities via a recently constructed privately owned & maintained lift station and force main which now ties into existing Lee County Utilities' infrastructure located adjacent to the subject parcel. Funds are available for Easement recording fees in Account # OD5360748700.504930. SECTION 33 TOWNSHIP 44S RANGE 25E DISTRICT #2 COMMISSIONER ST. CERNY									
MANAGEMENT RECOMMENDATIONS:									
<u> </u>	_		9. RECOMM	ENDED APPRO	DVAL				
(A) DEPARTMENT DIRECTOR	(B) PURCH. OR CONTRACTS	(C) HUMAN RESOURCES	(D) OTHER	(E) COUNTY ATTORNEY		(F) BUDGET SERVICES M/// 5 12/04	(G) COUNTY MANAGER		
Huull J. Lavender Date SHOU	N/A Date:	N/A Date:	T. Osterhout	Date:	5/26/04/5/1	104 golder &	GC Hey Flauch Lavender Date: 5:34:04		
10. COMMISS	SION ACTION:			Rec.	by CoAtty	RECE COUN	IVED BY TY ADMIN: 1		
APPROVED DENIED DEFERRED OTHER Date 5 5 5 5 Signal S									
Admin 6:30									

FLORIDA DEPARTMENT OF REVENUE RETURN FOR TRANSFERS OF INTEREST IN REAL PROPERTY



FDOR10240300 DR-219

R. 07/98

Parcel Identification Number

(PLEASE READ INSTRUCTIONS BEFORE COMPLETING) If typing, enter numbers as shown below.

Use black ink. Enter numbers as shown below. 0 1 2 3 4 5 6 7 8 9

0123456789

	please call County Prop			20112	ED4001	00 00				
	Appraiser's Office)	,		30442	5P4001	08.00				
2	Mark (x) all Multi	, ,		ansaction is a spl	it			y was imp		
۷.		i-parcel saction? →		cutout from other parcel?	+			lding(s) at ransfer?	— →	
3.	Grantor (Seller):	EASEMENT		N BY:	SUNCOA		ONTRACT	CORS	SUPPLY,	INC.
•	` Last		First	MI	_		porate Name	(if applica	able)	
		MESAW ST.	FC	RT MYERS		FL	33916)	
		ailing Address		City		State	Zip Code	Phone	eno. TY COMMI	CCTON
4.	Grantee (Buyer):	CK DIAZ, P.E.			TEE		porate Name			
	Last P O	BOX 398	First	MI T. MYERS	1	FL Con	33902		9479818	1
		ailing Address		City		State	Zip Code	Phone		
5.	Date of Sale/Transfer	ming Address	Sale	/Transfer Price	•					
	/	7	\$			Λ	∩ Proper	· 11 🗅	<u></u> -	
	/ Month Day	Year	/Round to	the nearest doll	ar)	. 0	U Locate	ea in [=0		i
	Month Day		(Notific to	o the hearest don	ui.,					;
6.	Type of Document	Contract/Agreement for Deed	★ Other	Are any more outstanding	tgages on the mortgage bal		? If "Yes",		YES /	NO
	Warranty	Quit Claim	(Ro	und to the neare	¢					0.0
	Deed	Deed	(110	and to the neare	st donar.		3	# 7	•	, 0 0
8.	To the best of your kn	owledge, were there un	nusual circumsta	nces or condition	is to the sale	/transfer				
		y court order? Foreclos			defects? Cor	rrective D	eed? Mineral	rights?	YES /	, NO
	Sale of a partial or undi	ivided interest? Related	to seller by bloo	o or marnage.						
9.	Was the sale/transfer fir	nanced? YES	NO If "Ye	es", please indica	te type or typ	oes of fina	incing:			
			,	Agreement or						
	Conventional	Seller Provided	t t	Contract for Deed	1	Other				
				Ins	titutional/					
10.	Property Type: Resident Mark (x) all that apply	dential Commercial	Industrial A	gricultural Mis	cellaneous	Governi	ment Vaca	int A	creage Tim	eshare
										Cents
11.	To the best of your kn		property	YES / 🧎	NO \$					0.0
		nsfer? If "Yes", please st the personal property. (I		arest dollar.)	\$,	"	•	·
12.	Amount of Documentar				→ *		. %	,		
40	16 A !	40 in dead accommod 6	Desumenter	. Stamp Toy und	or a 201 02/	(6) Elorid	- Statutos?	,	YES /	/ NO
13.	If no tax is due in numb	er 12, is deed exempt i	om Documentar	y Stairip Tax und	ei 5. 201.02(o), Florida	a Statutes:		160 /	· NO
			121	a.				11.	í	." .
ı		• • • •		_4_					3 20 04	
L										
					•		•			
	To be complete	ed by the Clerk of t	he Circuit Co	urt's Office			Clerks	Date \$	tamp	
	This copy to F	Property Appraise	r							
	, oop,									
(O. R. Book									
ъ.	and									
۲	age Number and									
_	File Number									
	iio Numbol									
Da	ate Recorded									
	Month	h Day	Year							



FLORIDA DEPARTMENT OF REVENUE RETURN FOR TRANSFERS OF INTEREST IN REAL PROPERTY

(PLEASE READ INSTRUCTIONS BEFORE COMPLETING)



FDOR10240300 DR-219 R. 07/98

Enter numbers as shown below. 0 1 2 3 4 5 6 7 8 9 If typing, enter numbers as shown below.

0123456789

	old (If Parcel ID not available please call County Property Appraiser's Office) →			3044	25P400	108.	004A			
2.	,	-parcel		ransaction is a s	split			erty was im ouilding(s) a		
	that apply trans	action? →	a	nother parcel?			of sa	le/transfer?	\rightarrow	
3.	Grantor (Seller): Last	EASEMENT	DONATION First		SUNC		CONTRA Corporate Nan		SUPPLY,	INC.
		NESAW ST.		ORT MYER		FL	3391	6 ` (`)	
4.		iling Address CK DIAZ, P.E.,	UTIL.	DIR. FOR	LEE		Zip Coc BOARD O	F COUN	e No. ITY COMMI	SSION
		BOX 398		T. MYER	лі S	FL	Corporate Nan 3390	ne (п аррію) 2 (2.	39479818	31
5.	Mai Date of Sale/Transfer	ling Address	Sal	City le/Transfer Price		State	Zip Cod	le Phon	e No.	
		;	\$			_		perty 4 ated In	6 County C	Code
	Month Day	Year	(Round	to the nearest d	ollar.)	•				
6.	Type of Document	Contract/Agreement for Deed	X Other	7. Are any mo	ortgages on : ig mortgage t		erty? If "Yes",		YES	NO
	Warranty Deed	Quit Claim Deed	(Re	ound to the nea		\$.00
8.	To the best of your kno such as: Forced sale by Sale of a partial or undiv	court order? Foreclosus	e pending? Di	istress Sale? Tit				ral rights?	YES	NO
9.	Was the sale/transfer fin	anced? YES	NO If "Y	⁄es", please indi	cate type or t	types of f	inancing:			
	Conventional	Seller Provided		Agreement or Contract for De	ed	Othe	ЭГ			
10.	Property Type: Resid Mark (x) all that apply	ential Commercial i	ndustrial A		nstitutional/ fiscellaneous	Gove	rnment Va	icant /	Acreage Tim	neshare
11.	To the best of your kno	owledge, was personal r	property	YES	X NO	\$				Cents
	included in the sale/trans amount attributable to the Amount of Documentary	sfer? If "Yes", please sta ne personal property. (Re	te the		→	\$	0	.00	•	. 00
13.	If no tax is due in number	er 12, is deed exempt fro	m Documenta	ıry Stamp Tax uı	nder s. 201.0	2(6), Flo	rida Statutes?		YES	NO
•			17				e de	* *.	and the second	4 4
ı	and the excitation at the		<u> </u>	<u> </u>					5 /28/2y	<u> </u>
				U						
	To be complete	d by the Clerk of the	e Circuit Co	urt's Office				Clerks D	ate Stamp	
	This co	ppy to Department	of Revenu	ıe						
(O. R. Book									
p.	and age Number									
1 6	age Number									
F	ile Number									
Da	ite Recorded									
	Month	Dav	Year							

RESOLUTION ESTABLISHING UTILITY ACCEPTANCE OF <u>DEVELOPER CONTRIBUTED ASSETS</u> IN LEE COUNTY, FLORIDA

WHEREAS, it is the desire of Suncoast Contractors Supply, Inc., owner of record, to make a contribution to Lee County Utilities of water facilities (water main extension, fire hydrant, 6" diameter fire line) and sewer facilities (force main connection) serving "SUNCOAST CONTRACTORS SUPPLY": and.

WHEREAS, Lee County Utilities requires proof of a Release of Lien, a Warranty (one-year) on all labor and materials, an accurate value of contributed assets, and right-of-way and/or easement-indemnity granted for all systems being contributed to Lee County Utilities; and,

WHEREAS, all of the above information has been received and approved as complete by Lee County Utilities; and,

WHEREAS, Lee County Utilities has recommended to the Board of County Commissioners that the above-named system be accepted for ownership, operation, and maintenance.

NOW, THEREFORE, BE IT RESOLVED BY THE BOARD OF COUNTY COMMISSIONERS OF LEE COUNTY, FLORIDA, that the above facilities, for a contributed value of **\$26,720.00**, is hereby ACCEPTED and acknowledged as an addition to Lee County Utilities.

THE FOREGOING RESOLUTION was of who moved for its adoption. The m and, upon befollows:	notion was seconded by Commissi	oner e was as
Commissioner Bob Janes:		(1)
Commissioner Douglas St. Ce		
Commissioner Ray Judah:		
Commissioner Andrew Coy:		
Commissioner John Albion:		(5)
DULY PASSED AND ADOPTED this	day of	,
ATTEST: CHARLIE GREEN, CLERK	BOARD OF COUNTY COMMISSIONERS OF LEE COUNTY, FLORIDA	
By: DEPUTY CLERK	By:CHAIRMAN	

APPROVED AS TO FORM

OFFICE OF COUNTY ATTORNEY

LETTER OF COMPLETION

DATE: 3/5/2004

Department of Lee County Utilities Division of Engineering Post Office Box 398 Fort Myers, FL 33902

Gentlemen:

This is to certify that the <u>water distribution and sanitary sewer</u>, systems located in <u>Suncoast Contractors Supply</u>
(Name of Development)

were designed by me and have been constructed in conformance with:

the approved plans and the approved specifications

Upon completion of the work, we observed the following successful tests of the facilities:

Bacteriological Test, Pressure Test(s) - Water Main, Pressure Test(s) - Force Main, Lift Station Start-up

Very truly yours,

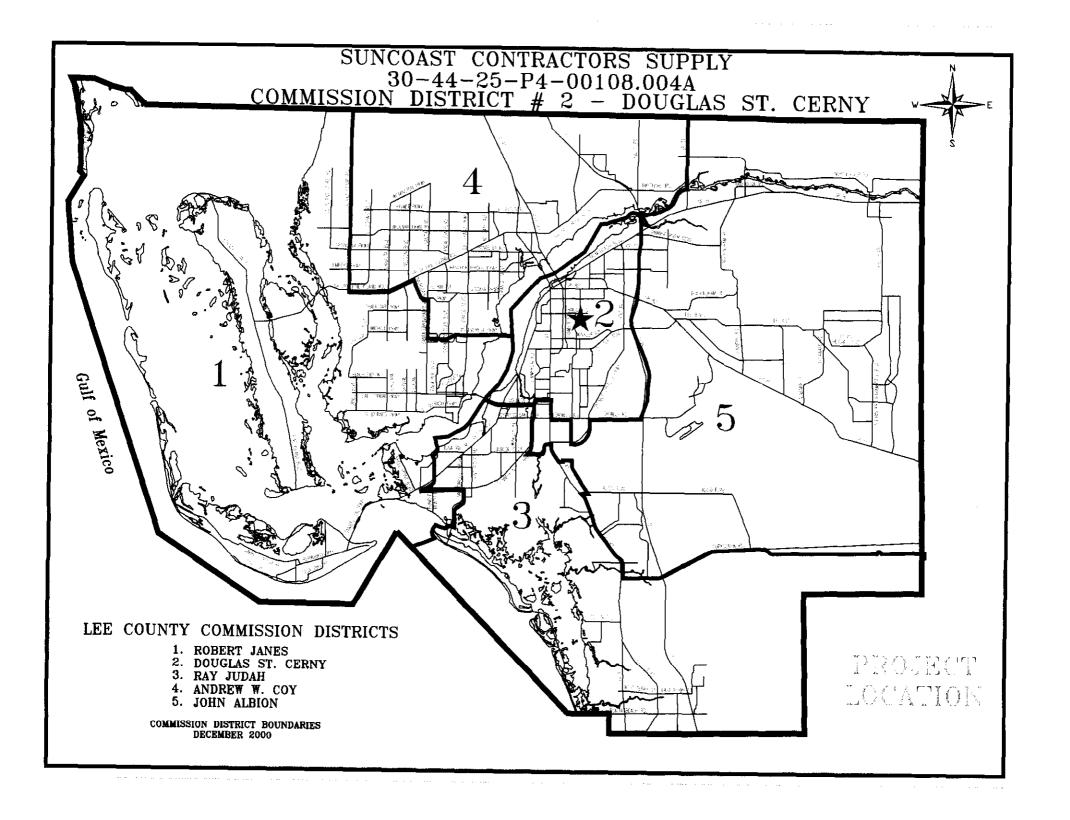
Quattrone and Associates, Inc. (Owner or Name of Corporation)

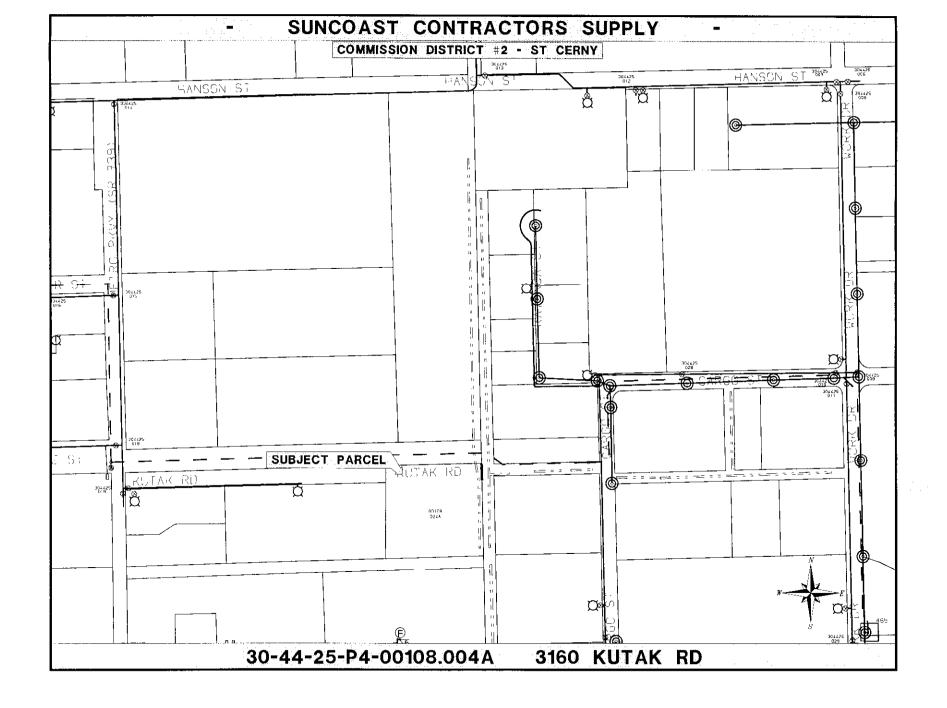
(Signature)

<u>P.E.</u>

(Title)

(Seal of Engineering Firm)





WARRANTY

1

THE UNDERSIGNED parties do hereby	warrant and/or gua	aranty all work executed by the contractor on the
water and sewer systems of (Name of Develo	pment):	SUN COAST CONTRACTORS SUPPLY
	3160 KUTAK	ROAD FORT MYERS, FL
	STRAP#	30-44-25-P4-00108.004A
to be free from defects in material and workman	nship for a period o	of one (1) year from the date of acceptance by the Lee County
Board of County Commissioners. The undersign	gned parties further	er agree that they will, at their own expense, repair and replace
all such defective work and all other work dame	nged by said defect	tive work under this Warranty-Guaranty
It is furthermore understood that the con-	sideration for the g	giving of this warranty and/or guaranty is the requirement by
the General Conditions and Specifications unde	r which the contra	act was let that such warranty and/or guaranty would be given
		CHRISTO, INCORPORATED
	•	(NAME OF OWNER OR CONTRACTOR)
	BY :	Stolht a Xulma
	(SIGNA	ATURE & TITLE) ROBERT A. KEILING-PRÉSIDENT
STATE OF FLORIDA) SS: COUNTY OF LEE)		
The foregoing instrument was signed and	acknowledged bef	fore me this 3 RD day of
MAY , 20 <u>04</u> by ROBERT A	A. KEILING	who has produced (Print or Type Name)
PERSONALLY KNOWN TO M	E 26.	identification, and who (did) (did not) take an oath.
(Type of Identification and Number		identification, and who (did) (did not) take an oam.
Mul X. Tolk	- MARK K.	. NOTTINGHAM
Notary Public Signature		ic, State of Florida exp. Jan. 6, 2008
MARK K. NOTTINGHAM Printed Name of Notary Public		Ng. DD 261445
DD 261445 JAN. 6, 2008 Notary Commission Number		(NOTARY SEAL)
Notary Commission Number		(MOTART SEAL)

LCDUOPMAN - July 1, 1996 - Sect 11

WAIVER AND RELEASE OF LIEN UPON FINAL PAYMENT

The undersigned lienor, in consideration of the final payment in the amount

Of	TW	ENTY SIX THOUSAND SEV	<u>VEN HUNDRED TWENTY</u>	DOLLARS & NO/	(\$ 26,720.00)
	Hereby wa	ives and releases its lie	n and right to claim a	lien for labor, se	ervice, or materials
	Furnished	toEAGLE CRES	T CONSTRUCTION		on the job
			(Insert name of your customer)		<u> </u>
Of		SUN COAST CONTR.	ACTORS SUPPLY, []	NC	_to the following describe
			(Insert name of the owner)		•
	Property:	SUN	COAST CONTRAC	CTORS SUPPL	<u>Y</u>
			(Name of Development/Project)		
		SEE	EXHIBIT 'A' & 'B' FOR	DESCRIPTION	· · · · · · · · · · · · · · · · · · ·
			(Facilities Constructed)		
		3160 KU	TAK ROAD FORT M	1YERS, FL	
			(Project Location)		
	•	STRAP#	30-44-25-P4-00108.0	004A	
Dated	on <u>FEBR</u>	UARY 19, 2004	_		
By: (Hla	9. Kerling	CI	HRISTO, INCO	ADDOD A TED
_	4	rized Representative)		(Name of Firm or	
By: F	ROBERT A.	KEILING	44	K1-B HANCOC	CK BRIDGE PKWY
-		norized Representative)		(Address)	DIN DINIDOLT I W I
Title:	PRESI	DENT	N.	FORT MYERS	S. FL 33903
_				(City, State & Zip	
Phone	#: <u>239-99</u>	7-2823	Fax#:	239-997-46	72
	f FLORIDA of LEE	<u>.</u>			
Т	he foregoing in	nstrument was signed and ac	knowledged before me thi	is 19 TH day of	f <u>FEBRUARY</u>
2004 , by	Robert	A. Keiling , who produce	d <u>personally known to</u>	<u>o me</u> as identificat	ion or who is personally
Known t	o me, and who	did/did not take an oath.		M	12 2/11
NOTARY	SEAL	MARK K. NOTTINGHAI Notary Public, State of Fil My comm. exp. Jan. 6, 2 Comm. No. DD 261445	orida Notary Pu 008	(Sig	mature) MARK K. NOTTINGHAM Print) JAN. 6, 2008

(Forms-Waiver of Lien-Revised December 2002)

EXHIBIT 'A' WAIVER ATTACHMENT

DATE:

FEBRUARY 19, 2004

PROJECT NAME: SUN COAST CONTRACTORS SUPPLY

PROJECT ADDRESS:

3160 KUTAK ROAD FORT MYERS, FL

STRAP#:

30-44-25-P4-00108,004A

DESCRIPTION OF THE UTILITY SYSTEM CONSTRUCTED: WATER

TIED INTO EXISTING 6" WATERLINE WITH 6" X 6" TEE, 6" GATE VALVES AND 10" X 6" REDUCER. INSTALLED 268 LF 10" DIP CL 50, 192 LF 10" PVC DR-18, 1-FIRE HYDRANT ASSY, 5" FIRE SERVICE UP TO AND INCLUDING 6" O S & Y VALVE, AND 1" X 3/4" WATER SERVICE TO PROVIDE FIRE PROTECTION AND DOMESTIC WATER TO NEW COMMERCIAL BUILDING.

EXHIBIT 'B' WAIVER ATTACHMENT

DATE:

FEBRUARY 19, 2004

PROJECT NAME: SUN COAST CONTRACTORS SUPPLY

PROJECT ADDRESS: 3160 KUTAK ROAD FORT MYERS, FL

STRAP#:

30-44-25-P4-00108.004A

DESCRIPTION OF THE UTILITY SYSTEM CONSTRUCTED: SEWER

1-6" X 4" HOT TAP, 40 LF PVC DR-18, 54 LF PVC DR-14 TO PROVIDE SEWER SERVICE TO PRIVATE LIFT STATION TO SERVE NEW COMMERCIAL BUILDING.

COMPLETED BY: CHRISTO, INCORPORATED

CERTIFICATION OF CONTRIBUTORY ASSETS

PROJECT NAME:	SUN	I COAST CONTR	ACTORS SUPPLY	<u> </u>		
LOCATION:	LOCATION: 3160 KUTAK ROAD FORT MYERS, FL					
2	STRAP#	30-44-25-P4-00	108.004A		<u> </u>	
	(Including STRAP)					
NAME AND ADDRESS OF OWNER: SUN COAST CONTRACTOR SUPPLY, INC.						
			W STREET FOR	MYERS, FL	33916	
		(as shown on Dee	d)			
TYPE UTILITY SYSTEM: WATER (List water, sewer and effluent reuse separately)						
DESCRIPTION AND COST OF MATERIAL, LABOR, AND SERVICES						
Please list each element of the system, e.g., pipe, manholes; lift stations, meters, valves, fittings, etc.						
ITEM		SIZE QUA	ANTITY/UNIT	COST	TOTAL	

ITEM	SIZE	QUANTITY/UNIT	COST	TOTAL
DIP CL 50	10"	268 LF	35.00	9380.00
DIP CL 50	6"	5 LF	20.00	100.00
PVC C-900, DR-18	10"	192 LF	16.00	3072.00
PVC C-900, DR-14	6"	4 LF	12.00	48.00
MJ TEE	10" X 6"	1 EA	500,00	500,00
MJ TEE	6" X 6"	1 EA	1000.00	1000.00
MJ 45 degree BEND	10"	1 EA	400.00	400.00
MJ SLEEVE	10"	3 EA	350.00	1050.00
GATE VALVE	6"	2 EA	1000.00	2000.00
MJ REDUCER	10" X 6"	2 EA	300.00	600.00
MJ 90degree BEND	6"	1 EA	300.00	300.00
FIRE HYDRANT	5 1/4"	1 EA	2000.00	2000.00
FLANGED 90degree BEND	6"	1 EA	350.00	350.00
FLANGE X P.E. SPOOL PIECE	6" X 5'	1 EA	300.00	300.00
FLANGE X PE SPOOL PIECE	6" X 2'	1 EA	150,00	150.00
OS&YVALVE	6"	1 EA	900,00	900.00
WATER SERVICE	1" X ¾"	1 EA	550.00	550.00
			22,7	00.00

I do hereby certify that the quantities of material and services described above are a true and accurate representation of the as-installed cost of the system being contributed to Lee County and corresponds with the record drawings.

CERTIFYING: Delta Colling
(Name & Title of Certifying Agent) ROBERT A. KEILING-PRESIDENT

OF: CHRISTO, INCORPORATED

(Firm or Corporation)

ADDRESS: 4461-B HANCOCK BRIDGE PKWY.

N. FORT MYERS, FL 33903

STATE OF FLORIDA	
) SS: COUNTY OF LEE	
The foregoing instrument was sign	ned and acknowledged before me this
day of FEBRUARY , 200	04 by ROBERT A. KEILING (Print or Type Name)
who has produced Personally (Type (Anown to Me as identification, Of Identification and Number)
and who (did) (did not) take an oath.	
Maye X Tolkha Notary Public Signature	MARK K. NOTTINGHAM Notary Public, State of Florida My comm. exp. Jan. 6, 2008 Comm. No. DD 261445
MARK K. NOTTINGHAM Printed Name of Notary Public	
DD261445 JAN. 6, 2008 Notary Commission Number	(NOTARY SEAL)

LCDUMan - September 19, 2001

CERTIFICATION OF CONTRIBUTORY ASSETS

Ç

LOCATION: STRAF NAME AND ADDRESS OF OW		ГАК ROAD 5-P4-00108.	FORT MYE	RS, FL				
	P# 30-44-2!	5-P4-00108.		LOCATION: 3160 KUTAK ROAD FORT MYERS, FL				
NAME AND ADDRESS OF OW			004A					
NAME AND ADDRESS OF OW	(In	cluding STRA	AP)					
	NER:	SUN CO	AST CONTE	RACTOR SUPP	PLY, INC.			
				FORT MYER				
	(as shown							
TYPE UTILITY SYSTEM:	SEWER (List w	ater, sewer an	d effluent reu	se separately)				
<u>DESCRIPT</u>	TION AND COS	T OF MATE	RIAL, LABO	R, AND SERVIO	<u>CES</u>			
Please list each element of the sys	stem, e.g., pipe, 1	manholes; lift	stations, mete	ers, valves, fitting	gs, etc.			
ITEM	SIZE	QUANTI	TY/UNIT	COST	TOTAL			
TAPPING SLEEVE	6" X 4"	1	EA	2010.00	2010.00			
TAPPING VALVE	4"	1	EA	2010.00	2010.00			
		· · · · · · · · · · · · · · ·						
			тот	4,02 AL AMOUNT	20.00			

LCDUMan - Sepember 19, 2001

MAY 05 2004

I do hereby certify that the quantities of material and services described above are a true and accurate representation of the as-installed cost of the system being contributed to Lee County and corresponds with the record drawings.

CERTIFYING: Dud a Chiling
(Name & Title of Certifying Agent) ROBERT A. KEILING-PRESIDENT

OF: CHRISTO, INCORPORATED

(Firm or Corporation)

ADDRESS: 4461-B HANCOCK BRIDGE PKWY.

N. FORT MYERS, FL 33903

STATE OFFLORIDA)	
COUNTY OF LEE	
The foregoing instrument was sign	ned and acknowledged before me this
day of FEBRUARY	, 20 by ROBERT A. KEILING (Print or Type Name)
	Of Identification and Number) as identification,
and who (did) (did not) take an oath.	
Marke Z. Tolkha. Notary Public Signature	MARK K. NOTTINGHAM Notary Public, State of Florida My comm. exp. Jan. 6, 2008 Comm. No. DD 261445
MARK K. NOTTINGHAM Printed Name of Notary Public	
DD261445 JAN. 6, 2008 Notary Commission Number	(NOTARY SEAL)

LCDUMan - September 19, 2001

This Instrument Prepared By: Lee County Utilities 1500 Monroe Street - 3 rd Floor Fort Myers, Florida 33901	
Strap Number:	
30-44-25-P4-00108.004A	
:	THIS SPACE RESERVED FOR RECORDING

GRANT OF PERPETUAL PUBLIC UTILITY EASEMENT

	THIS INDENTURE	E is made and en	tered into this _	day of		
20	, by and between Si	uncoast Contracto	ors Supply, Inc.,	Owner, he	reinafter ref	erred
to as	GRANTOR(S), and	LEE COUNTY, a	political sub-div	vision of the	State of Flo	orida,
herei	nafter referred to as	GRANTEE.				

WITNESSETH:

- 1. For and in consideration of the sum of TEN DOLLARS (\$10.00) and other good and valuable consideration, the receipt of which is hereby acknowledged and accepted, GRANTOR hereby grants, bargains, sells and transfers to the GRANTEE, its successors and assigns, a perpetual public utility easement situated in Lee County, Florida, located and described as set forth in Exhibit "A", attached hereto and made a part hereof.
- 2. GRANTEE, its successors, appointees and assigns, are granted the right, privilege, and authority to construct, replace, renew, extend and maintain a wastewater collection and/or water distribution system, together with, but not limited to, all necessary service connections, manholes, valves, fire hydrants, lift stations and appurtenances, to be located on, under, across and through the easement which is located on the property described (Exhibit "A"), with the additional right, privilege and authority to remove, replace, repair and enlarge said system, and to trim and remove roots, trees, shrubs, bushes and plants, and remove fences or other improvements which may affect the operation of lines, mains and/or utility facilities.

- 3. The public utility easement will not be limited to any particular diameter size or type and/or number of connections to other water/sewer mains for providing water/sewer service to this and any adjacent properties. The total area of this public utility easement is reserved for utility lines, mains, or appurtenant facilities and for any landscaping (excluding trees), walkways, roadways, drainage ways, or similar uses. Houses, fences, buildings, carports, garages, storage sheds, overhangs, or any other structures or portions of structures may not be constructed on or placed within this easement at anytime, present or future, by GRANTOR, or its heirs, successors or assigns.
- 4. Title to all utilities constructed and/or placed hereunder by GRANTEE or its agents will remain in the GRANTEE, GRANTEE's successors, appointees, and/or assigns.
- 5. Subject to any pre-existing easements for public highways or roads, railroads, laterals, ditches, pipelines and electrical transmission or distribution lines and telephone and cable television lines covering the land herein described, GRANTOR(S) covenant that they are lawfully seized and possessed of the described real property (Exhibit "A"), have good and lawful right and power to sell and convey it, and that the said property is free from any and all liens and encumbrances, except as herein stated, and accordingly, GRANTOR(S) will forever defend the right, title and terms of this said easement and the quiet possession thereof by GRANTEE against all claims and demands of all other entities.
- 6. GRANTOR(S), its heirs, successors or assigns, agrees to assume all liability for any consequential damages to any houses, fences, buildings, carports, garages, storage sheds, overhangs, or any other structures or portions of structures subsequently constructed by GRANTOR(S) in violation of paragraph 3. within the above easement, which result from the required activities of the GRANTEE for any construction, maintenance or repairs to the utilities located within the above-described easement.
- 7. GRANTEE will be liable for money damages in tort for any injury to or loss of property, personal injury, or death caused by the negligent or wrongful act(s) or omission(s) of any official or employee of the GRANTEE while acting within the scope of the official's or employee's office or employment under circumstances in which a private person would be found to be liable in accordance with the general laws of the State of Florida, and subject to the limitations as set out in Section 768.28, Florida Statutes, as it may be revised, amended or renumbered from time to time.
- 8. GRANTEE will have reasonable right of access across GRANTOR's property for the purposes of reaching the described easement (Exhibit "A") on either paved or unpaved surfaces. Any damage to GRANTOR's property or permitted improvements thereon as the result of such access to the described easement or the construction, maintenance, or repairs located within the described easement shall be restored by GRANTEE, to the condition in which it existed prior to the damage, as is reasonably practicable.

- By acceptance of this easement, the GRANTEE assumes no responsibility for ownership or maintenance of any associated roads. The easement is strictly for utility purposes.
- This easement will be binding upon the parties hereto, their successors 10. in interest and any assigns.

(Balance of Page Left Intentionally Blank)

IN WITNESS WHEREOF, the GRANTOR has caused this document to be signed on the date and year first above written.

		//
Systelation	BY:	Jamel W. Marie
[1 st Witness' Signature]		[Signature/Grantor's/Owner's]
Judith Taylor	_	Lanny, Moore
[Type or Print Name]		[Type or Print Name]
Rotabin-sli:	_	President
[2 nd Witness' Signature]		[Title]
BetRubinski	_	
[Type or Print Name]		
STATE OF FLORIDA		
COUNTY OF <u>Lee</u>		
, -		
The foregoing instrument was	s signed and	acknowledged before me this 13
day of May 2004 by Lanny u) Moore	who produced the following as
identification		or is personally
know to me, and who did/did not take	e an oath.	
[stamp or seal]		
[stamp or sear]		^
_	Beatre	o Petrozavio
SEATRICE PETROZZINO	(Signature o	f Notary]
MY COMMISSION # DD 073177 EXPIRES: January 29, 2006 Scholed Thru Notary Public Underwriters	Beatric	e lettozzino
Service Control of the Control of th	[Typed or Pr	rinted Name]

Approved and accepted for and or	n behalf of Lee County, Florida, this
day of, 20	<u></u> .
ATTEST:	BOARD OF COUNTY COMMISSIONERS
CHARLIE GREEN, CLERK	OF LEE COUNTY, FLORIDA
BY:	BY:
Deputy Clerk	Chairman
	APPROVED AS TO FORM
	ALL TO LED AG TO FORM
	BY:
	Office of the County Attorney



LEGAL DESCRIPTION
OF AN EASEMENT LYING IN
SECTION 30, TOWNSHIP 44 SOUTH, RANGE 25 EAST,
LEE COUNTY, FLORIDA

(20' WIDE PUBLIC UTILITY EASEMENT)

A 20 FOOT WIDE PUBLIC UTILITY EASEMENT SITUATED IN THE STATE OF FLORIDA, COUNTY OF LEE, LYING OVER, ACROSS AND THROUGH A PART OF LOT 37, EAST STADLER FARMS AS RECORDED IN PLAT BOOK 5, PAGE 6 OF THE PUBLIC RECORDS OF LEE COUNTY, FLORIDA, LYING IN SECTION 30, TOWNSHIP 44 SOUTH, RANGE 25 EAST, BEING FURTHER DESCRIBED AS FOLLOWS:

COMMENCING AT THE NORTHEAST CORNER OF SAID LOT 37, THENCE S.89°59'20"W. ALONG THE NORTH LINE OF SAID LOT 37 FOR 348.48 FEET; THENCE S.00°26'00"W. FOR 42.69 FEET TO THE POINT OF BEGINNING OF THE HEREIN DESCRIBED EASEMENT; THENCE N.89°47'19"E. FOR 19.80 FEET; THENCE S.61°08'57"E. FOR 76.18 FEET; THENCE S.28°51'03"W. FOR 20.00 FEET; THENCE N.61°08'57"W. FOR 71.00 FEET; THENCE S.89°47'19"W. FOR 14.84 FEET; THENCE N.00°26'00"E. FOR 20.00 FEET TO THE POINT OF BEGINNING.

EASEMENT CONTAINS 1,818 SQUARE FEET, MORE OR LESS.

EASEMENT SUBJECT TO EASEMENTS, RESTRICTIONS, RESERVATIONS AND RIGHTS-OF-WAY (RECORDED AND UNRECORDED, WRITTEN AND UNWRITTEN)

BEARINGS ARE BASED ON THE NORTH LINE OF SAID LOT 37 BEING S 89°59'20"W

METRON SURVEYING & MAPPING, LLC FLORIDA CERTIFICATE OF AUTHORIZATION LB# 7071

SCOTT M. SHORE

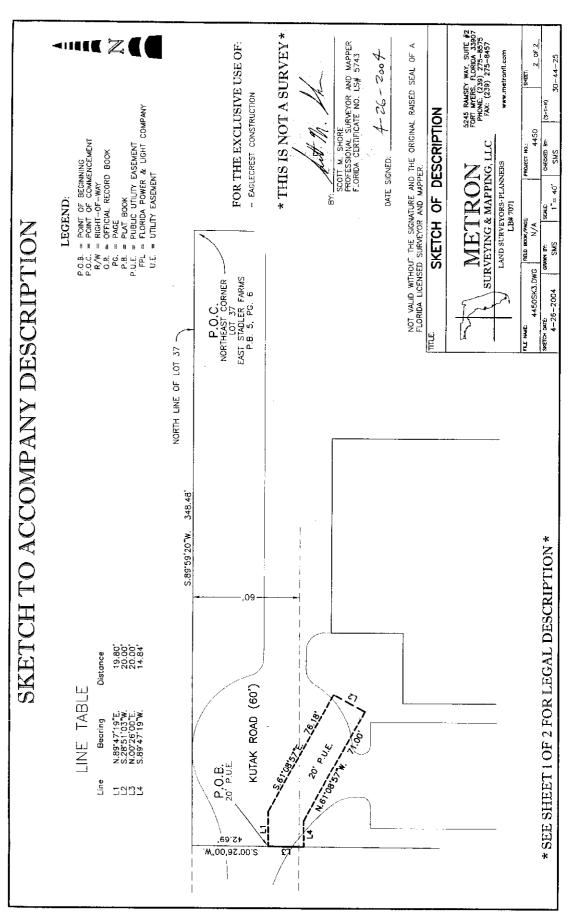
PROFESSIONAL SURVEYOR AND MAPPER

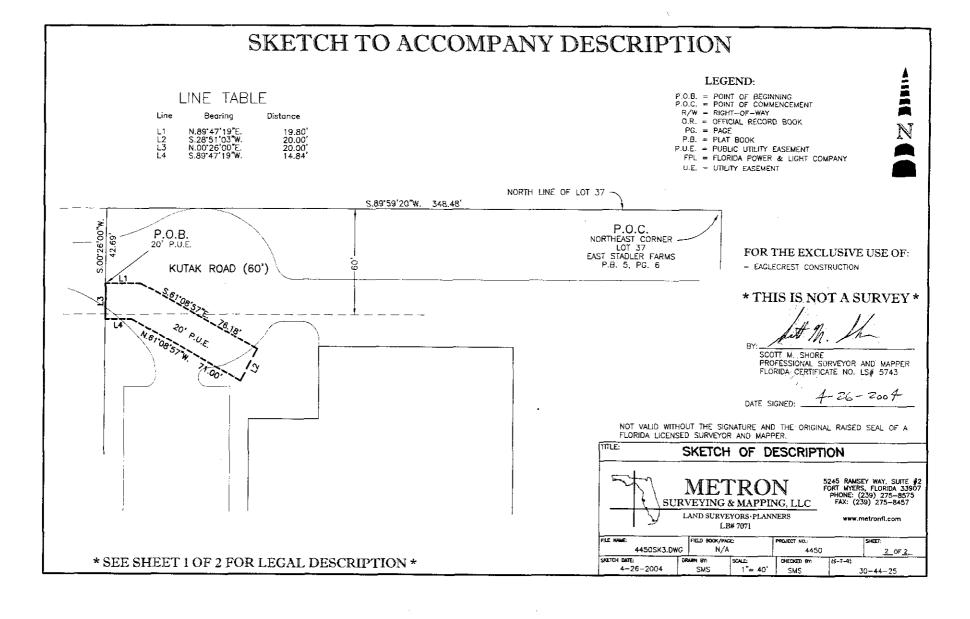
FLORIDA CERTIFICATE NO. 5743

SHEET 1 OF 2

4-26-2004

4450\$K3.doc





TO: LEE CO	UNTY FINANCE DEPARTMENT	•
FROM: UT	ILITIES ENGINEERING	BS 20040515-UTL
(Department)		
SU	E GULLEDGE	
A. AUTHORIZA	ATION:	
office to incur	ittal authorizes the UTIL. ENGINEERING expenses for filing/records against:	V CIIDDI V
Purchase Orde	er # for pro OD5360748700.504930	S SUPPLY oject. EASEMENT: SUNCOAST CONTRACTORS SUPPLY INC.
	SEMENT TO MINUTES AFTER RECORDING, O SUE GULLEDGE, UTILITIES	Sue Juledge Signature Authorization
B. SERVICE RI RECORDI	ECEIVED: EASEMENT	
O. R. CO	PIES	
PLAT CO	PIES	
CASE #/	INDEX FEE	
DESCRIPTION	OF SERVICERECORDING	
AMOUNT OF I	FEE INCURRED \$	
(date)		(DEPUTY CLERK)
		,,
	THIS FORM GOES TO CASHIER WITH	(CUSTOMER) (DEPT.) I REGULAR RECEIPT ATTACHED
C. INVOICE IN	FORMATION: (FOR CLERK'S DEPARTMENT O	NLY)
REC'D		
ENTERED	50000	
CUST. #	500283	
INV. #		

PLEASE REMIT TO:

Clerk's Accounting P.O. BOX 2396

FORT MYERS, FLORIDA 33902-2396

White - FINANCE Yellow - DEPT FISCAL OFFICER Pink - CLERK'S OFFICE