			<u>.</u>		<u>.</u>				
		I		Board Of Co genda Item S	unty Commi Summary	ssioners	Blue Sheet	No. 2003	0973
. REQUEST	TED MOTIO	<u>N</u> :		<b>5</b>	, , , , , , , , , , , , , , , , , , ,				
1360 and 1	QUESTED: A 1370 Longwa ay of Octob	ater Chase C	ourt, Ft. My	ers, Florida	t wide Drain and adopt a	age and P a resolutio	ublic Utility Ease n, setting a Publi	ment loca c Hearing	ated between for 5:00 PM on
onstructed on the ease	within the eas	sement. The necessary	vacation o to accomm	of this ease nodate any	ment will no future drain	age and u	ulted from improv isting drainage utility requireme	or utility	nat were conditions
. <u>DEPARTI</u>	MENTAL CA	TEGORY:					MEETING DATE		
COMMISSION DISTRICT #: 5			C4A			09-16-2003			
. <u>AGENDA</u>			5. REQU (Specif	IREMENT/	PURPOSE:	6. <u>F</u>	REQUESTOR OF		
	ISENT IINISTRATI	VF	X STAT		F.S. Ch. 17		COMMISSIONE DEPARTMENT		nunity Development
	EALS	¥ ,113		IN. CODE	13-1		DIVISION	Deve	elopment Services
PUB			OTH	ER			BY		05/03
	LK ON E REQUIRE	D:						Peter J. E	kenrode, Directo
. <u>BACKG</u>	KOUND:								
on the lot line Pages 1-4, SEXCEPT the Florida 3390 Documentation There are no Attached to the Pages 1 to 1 t	es common to section 30, To South 10-fee 8. on pertaining objections to	o Lots 28 and pwnship 45 Set thereof. To this Petition this the Petition to the Petition the Pet	d 29, Gulf Head South, Rang he site is lower to Vacate tion to Vacate. TIONS:	larbour Yacl le 24 East, o cated between te is availab Staff recor te, Resolution	nt and Count of the Public en 11360 and de for viewing nomends the	try Club, F Records on and 11370 l g at the Of schedulin- olic Hearin	age and Public Uhase One, as re of Lee County, Fl Longwater Chase fice of Lee Cares g of the Public H	corded in orida, LE: e Court. F s. earing.	Plat Book 56, SS and it Myers, g and Exhibits.
A Department	B Purchasing	C Human	D Other	E County		Budge	F et Services (1446-)		G County Manager
Director	or Contracts	Resources		Attorney	/OA	LOM		GC	
Marin	N/A	N/A	N/A	John J Newyour 9-303	914/03	11/103	9/4	1/07	Majora
lo. COMMI	SSION ACTI	ON:	<u> </u>				RECEIVE COUNTY A		
		DENI	RRED	Rec Dat Tim	by Coatty =: 4/3/3 =: 2/18		COUNTY A FORWARD	DMIN AL	

RLM / September 2, 2003 U:\200307\VAC20030.003\6\BluesheetforCHesmt.doc

Forwarded To: 100 Helm. 414/03 8:35A

SOSO COUNTY ADMIN FORWARDED TO:B

### NOTICE OF PUBLIC HEARING FOR PETITION TO VACATE

Case Number: <u>VAC2003-00036</u>

TO WHOM IT MAY CONCERN:

Notice is hereby given that on the <u>14th day of OCTOBER</u>, 2003 at 5:00PMin the County Commissioners' Meeting Room, Old Lee County Courthouse, 2120 Main Street, Fort Myers, Florida, the Board of County Commissioners of Lee County, Florida, will consider and take action on a Petition vacating the public's interest in the easement, plat or portion of a plat legally described in the attached Exhibit "A".

Interested parties may appear in person or through a representative and be heard with respect to the Petition to Vacate.

Anyone wishing to appeal the decision made by the Board with respect to any matter considered at this meeting will need a record of the proceeding for such appeal, and may need a verbatim record, to include all testimony and evidence upon which the appeal is to be based.

A copy of the Petition to Vacate is on file in the Office of the Clerk of the Circuit Court of Lee County, Florida, Minutes Office, 2115 Second Street, Fort Myers, Florida.

				CHARLIE	E GREI	EN, CL	ERK				Ž
S	0	/ """ ·	) ) ) ) ) )	Deputy	Člerk	Signatu	ıre		R	prossore	A
				Pleas	se Prin	t Name	<del></del>				
				APPROV	ED AS	TO FO	ORM				
				County A	ttorney	/ Signa	ture	_			
				Pleas	se Print	t Name					

#### **EXHIBIT** A

Petition to Vacate - Case No. VAC2003-00036

A legal description of the area proposed for vacation:

A Twelve (12) foot wide Drainage and Public Utility Easement lying Six (6) feet on either side of the common property line lying between Lots 28 and 29, Gulf Harbour Yacht and Country Club, Phase One, as shown and recorded in Plat Book 56, Page 1, of the Public Records of Lee County, Florida, LESS and EXCEPT the South Ten (10) feet thereof.

FOR PETITION T	TO  TO VACATE Case Nur	SET PUBLIC I ber: <u>VAC2003-</u>	
WHEREAS, a Petition and	to Vacate was filed with t	ne Board of Count	y Commissioners;
WHEREAS, the Petition of a plat, easement, parcel of	oner seeks to abandon, o or right-of-way legally de		
WHEREAS, under FI Board must hold a Public Hea public right-of-way or platted			
BE IT THEREFORE I County, Florida, as follows:	RESOLVED by the Boa	d of County Com	missioners of Lee
1. A Public Hearing o	on Petition to Vacate No. in the l		6 is set for the lission Chambers.
2. A Notice of Publ accordance with the Lee Co	lic Hearing on this Peti unty Administrative Cod		I be published in
County Commissioners of Le		BOARD OF CO	UNTY ERS OF
ATTEST: CHARLIE GREEN, CLERK	WEST	LEE COUNTY,	FLORIDA A
Deputy Clerk Signature		Chairman Signa	ture
Please Print Name		Please Print Na	me
	APPROVED AS TO F	ORM	
	County Attorney Sign	ture	
	Please Print Nam	<del></del>	

#### **EXHIBIT** A

Petition to Vacate - Case No. VAC2003-00036

A legal description of the area proposed for vacation:

A Twelve (12) foot wide Drainage and Public Utility Easement lying Six (6) feet on either side of the common property line lying between Lots 28 and 29, Gulf Harbour Yacht and Country Club, Phase One, as shown and recorded in Plat Book 56, Page 1, of the Public Records of Lee County, Florida, LESS and EXCEPT the South Ten (10) feet thereof.

# **PETITION TO VACATE**

Case Number: <u>\</u>	14-02-00-00-60-
PAUL S. BUSH, TRUST Petitioner(s), JERRY P. AND ELISTE	
requests the Board of County Commission	ers of Lee County, Florida, to grant this Petition
to Vacate and states as follows:	sell P. Schropp, attorney for Petitioners
1. Petitioner(s) mailing address, P.O. Box	x 280, Fort Myers, FL 33902-0280
	<ul> <li>Chapter 177 and Lee County Administrative scate the public's interest in the easement, plat attached Exhibit "A".</li> </ul>
3. A sketch showing the area the Petitions	er desires to vacate is attached as Exhibit "B".
4. Proof Petitioner paid all applicable state	e and county taxes is attached as Exhibit "C".
5. Petitioner is fee simple title holder to the	e underlying land sought to be vacated.
<ol> <li>Petitioner did provide notice to all affecte Petition in accordance with the LCAC 13-</li> </ol>	ed property owners concerning the intent of this  1.
governmental and utility entities, it is appare	and recommendation provided by various ent if the Board grants the Petitioner's request, it enient access of persons owning other parts of
Wherefore, Petitioner respectfully readopt a Resolution granting the Petition to	equests the Board of County Commissioners Vacate.
Respectfully Submitted	Ву:
Petitioner Signature Russell P. Schropp Attorney for Petitioners	Petitioner Signature
Printed Name	Printed Name

# **LETTER OF AUTHORIZATION**

TO:	Lee County Department of Communit	y Development					
FROM:	Paul S. Bush, Trustee						
RE:	Petition to Vacate Draina Gulf Harbour, Phase I, Pl County, Florida	Petition to Vacate Drainage and Utility Easement between Lots 28 and 29, Gulf Harbour, Phase I, Plat Book 56, Page 1, Public Records of Lee County, Florida					
Please be Henderson referenced	n, Franklin, Starnes & Holt, P	rize Russell P. Schropp of the law firm of P.A., to represent me in connection with the above Paul S. Bush, Trustee					
The forego	on John John John John John John John Jo	edged before me this <u>6</u> day of <u>Ququs</u> t, 2003 onally known to me or who has produced					
		Success J. Mars Notary Public Signature					
My Commi	ssion Expires:	Type/Print Notary Public Name					
A Prince of the Control of the Contr	Allen and the second	Commission No.:					
		LUCILLE G. MARTS, #4646039 Notary Public, State of New York					
The second secon	S. Agent	Notary Public, State of New York Qualified in Chautauqua County					
		My Commission Expires Dec. 31, 20					

#### LETTER OF AUTHORIZATION

TO:

Lee County

Department of Community Development

FROM:

Jerry P. Martin and Elisie E. Martin

RE:

Petition to Vacate Drainage and Utility Easement between Lots 28 and 29,

Gulf Harbour, Phase I, Plat Book 56, Page 1, Public Records of Lee

County, Florida

Please be advised that I hereby authorize Russell P. Schropp of the law firm of Henderson, Franklin, Starnes & Holt, P.A., to represent me in connection with the above referenced matter.

Jerry P. Martin

Mail To Martin

Elisie E. Martin

STATE OF Indiana

The foregoing instrument was acknowledged before me this <a href="#">7+ day of <a href="#">Quy ust</a>, 2003 by Jerry P. Martin and Elisie E. Martin, who are personally known to me or who have produced <a href="#">Drivers license</a> as identification.

Notary Public Signature

My Commission Expires: 03-35-09

Type/Print Notary Public Name

Commission No.:\_\_\_\_\_

#### **EXHIBIT** A

Petition to Vacate - Case No. VAC2003-00036

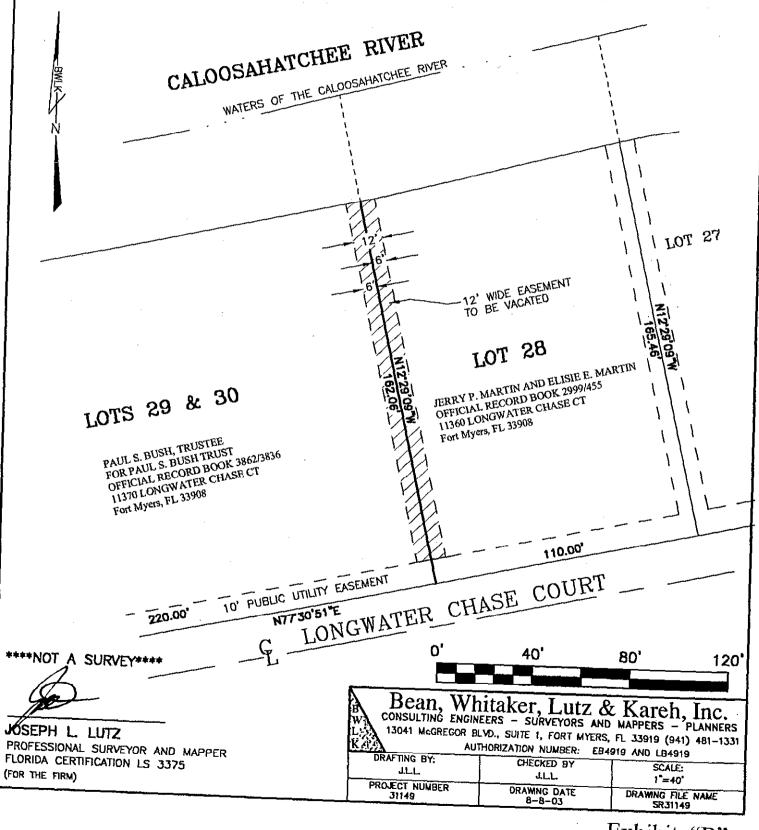
A legal description of the area proposed for vacation:

A Twelve (12) foot wide Drainage and Public Utility Easement lying Six (6) feet on either side of the common property line lying between Lots 28 and 29, Gulf Harbour Yacht and Country Club, Phase One, as shown and recorded in Plat Book 56, Page 1, of the Public Records of Lee County, Florida, LESS and EXCEPT the South Ten (10) feet thereof.

# SKETCH OF LEGAL DESCRIPTION

A LEGAL DESCRIPTION OF THE AREA PROPOSED FOR VACATION:

A TWELVE (12) FOOT WIDE DRAINAGE AND/OR PUBLIC UTILITY EASEMENT LYING SIX (6) FEET ON EITHER SIDE OF THE COMMON PROPERTY LINE LYING BETWEEN LOTS 28 AND 29, GULF HARBOUR YACHT AND COUNTRY CLUB, PHASE ONE, AS SHOWN AND RECORDED IN PLAT BOOK 56, PAGE 1, OF THE PUBLIC RECORDS OF LEE COUNTY, FLORIDA, LESS AND EXCEPT THE SOUTH TEN (10) FEET THEREOF.



	PIN NUMBER	COUNTY LORIDA  VALUES AND EXEMP	
BUSH PAUL S TR	02-00445978	MARKET ASSESSED VAL	1190000
FOR PAUL S BUSH TRUST 12610 WORLD PLAZA LN ST 1	ACCOUNT NUMBER 30-45-24-08-00000.0290	SOH ASSESSED VAL	1190000
FORT MYERS FL 33907	SITE ADDRESS	TAXABLE VAL	1190000
	11370 LONGWATER CHASE CT LEGAL DESCRIPTION		
EXHIBIT	GULF HARBOUR YACHT + CC PH 1		
16	PB 56 PGS 1-4 LT 29 + 30 +		
	OR 2999/457 + 459	PAYMENTS	77 /26 /222
	BOOK: 3235 PAGE: 177	21715.78 13451-461-1	11/26/2002
	BOOK: 3235 PAGE: 177		
	<u> </u>		
	AD VALOREM TAXES	DISTRICT C	ODE: 110
TAXING AUTHORITY	TELEPHONE	MILL RATE MULTIPLIER	TAXES LEVIED
LEE COUNTY GENERAL REVENUE	(239) 335-2221	.0043277 1190000.00	5149.96
LEE COUNTY CAPITAL IMP	(239) 335-2221	.0010124 1190000.00	1204.76
LEE CO UNINCORPORATED - MSTU	(239) 335-2221	.0012114 1190000.00	1441.57
PUBLIC SCHOOL - BY LOCAL BOARD	(243, 63, 6218	.0025990 1190000.00	3092.81
PUBLIC SCHOOL - BY STATE LAW IONA MCGREGOR FIRE DISTRICT	(239) 337-8215	.0059730 1190000.00	7107.87
LEE COUNTY HYACINTH CONTROL	(239) 433-0660	.0017500 1190000.00	2082.50
LEE COUNTY LIBRARY FUND	(239) 694-2174 (239) 335-2221	.0000327 1190000.00	38.91
LEE COUNTY MOSQUITO CONTROL	(239) 335-2221 (239) 694-2174	.0009630 1190000.00 .0003294 1190000.00	1145.97
SFL WATER MGMT-EVERGLADE CONST	(561) 682-2934	.0001000 1190000.00	391.99 119.00
WEST COAST INLAND WATERWAY	(941) 485-9402	.0000400 1190000.00	47.60
LEE COUNTY ALL HAZARDS - UNINC	(239) 335-2186	.0000733 1190000.00	87.23
SFL WATER MGMT-DISTRICT LEVY	(561) 682-2934	.0005970 1190000.00	710.43
TOTALS FOR AD VALOREM:		.0190089	22620.60
			22020.00
	NON-AD VALOREM ASSESS	MENTS	W. W.
LEVYING AUTHORITY	TELEPHONE	RATE BASIS	AMOUNT
			ı
TOTALS FOR NON-AD VALOREM:			0.00
TOTALS FOR NON-AD VALOREM: COMBINED TOTAL FOR AD VALOREM AN	ND NON-AD VALOREM:		0.00 22 <b>6</b> 20.60
COMBINED TOTAL FOR AD VALOREM AN		0.00	22620.60
nt Due If 0.00	0.00 0.00	0.00 0.0 eb 28 2002 Mar 21 2002	22620.60 00 DELINQUE
nt Due If 0.00 narked By: Nov 30, 2002 De	0.00 0.00 ec 31, 2002 Jan 31, 2003 F	eb 28, 2003   Mar 31, 2003	22620.60  00 DELINQUE 3 Apr 1, 2
nt Due If 0.00 narked By: Nov 30, 2002 De	0.00 0.00 ec 31, 2002 Jan 31, 2003 F e for important information	eb 28, 2003 Mar 31, 2003 and change of mailing	22620.60  00 DELINQUE 3 Apr 1, 2 address*
nt Due If 0.00 narked By: Nov 30, 2002 De * See reverse side NOTICE OF AD VALORE	0.00 0.00 ec 31, 2002 Jan 31, 2003 F e for important information M TAXES AND NON-AD VALOREM	eb 28, 2003 Mar 31, 2003  and change of mailing  ASSESSMENTS DUE FOR YEAR	22620.60  00 DELINQUE 3 Apr 1, 2  address*  AR 2002
nt Due If 0.00 narked By: Nov 30, 2002 De See reverse side NOTICE OF AD VALORE REA	0.00 0.00  ec 31, 2002 Jan 31, 2003 F  e for important information  M TAXES AND NON-AD VALOREM  L PROPERTY TAXES FOR LEE CO	eb 28, 2003 Mar 31, 2003  and change of mailing  ASSESSMENTS DUE FOR YEADUNTY, FLORIDA	22620.60  00 DELINQUE 3 Apr 1, 2  address*  AR 2002
nt Due If narked By: Nov 30, 2002 De  * See reverse side NOTICE OF AD VALORE REA in U.S. funds drawn on a U.S	0.00 0.00 ec 31, 2002 Jan 31, 2003 F e for important information M TAXES AND NON-AD VALOREM L PROPERTY TAXES FOR LEE CC bank to: Lee County Tax Coll	eb 28, 2003 Mar 31, 2003 and change of mailing ASSESSMENTS DUE FOR YEAD DUNTY, FLORIDA ector. Payments processe	22620.60  00 DELINQUE 3 Apr 1, 2  address*  AR 2002
nt Due If narked By: Nov 30, 2002 De  * See reverse side  NOTICE OF AD VALORE  REA in U.S. funds drawn on a U.S  nt Due If 0.00	0.00 0.00 ec 31, 2002 Jan 31, 2003 F e for important information M TAXES AND NON-AD VALOREM L PROPERTY TAXES FOR LEE CC bank to: Lee County Tax Coll 0.00 0.00	eb 28, 2003 Mar 31, 2003 and change of mailing ASSESSMENTS DUE FOR YEADUNTY, FLORIDA ector. Payments processe 0.00 0.00	22620.60  00 DELINQUE Apr 1, 2  address*  AR 2002 06/05/2 d upon recei; 00 DELINQU
nt Due If narked By: Nov 30, 2002 De  * See reverse side  NOTICE OF AD VALORE  REA in U.S. funds drawn on a U.S nt Due If narked By: Nov 30, 2002 De	0.00 0.00 0.00 ec 31, 2002 Jan 31, 2003 F for important information M TAXES AND NON-AD VALOREM L PROPERTY TAXES FOR LEE CC. bank to: Lee County Tax Coll 0.00 0.00 ec 31, 2002 Jan 31, 2003 F	and change of mailing  ASSESSMENTS DUE FOR YEADUNTY, FLORIDA  ector. Payments processe  0.00  eb 28, 2003 Mar 31, 2003	22620.60  00 DELINQUE Apr 1, 2  address*  AR 2002 06/05/2 d upon receip 00 DELINQUE Apr 1, 2
nt Due If marked By: Nov 30, 2002 De  * See reverse side  NOTICE OF AD VALORE  REA  in U.S. funds drawn on a U.S  nt Due If marked By: Nov 30, 2002 De  NOTICE OF AD VALORE  REA  in U.S. funds drawn on a U.S  nt Due If marked By: Nov 30, 2002 De  NOT NUMBER/SITE ADDRESS IF MAK	0.00 0.00 0.00 ec 31, 2002 Jan 31, 2003 F e for important information M TAXES AND NON-AD VALOREM L PROPERTY TAXES FOR LEE CC bank to: Lee County Tax Coll 0.00 0.00 ec 31, 2002 Jan 31, 2003 F ING AN EFT PAYMENT, YOUR INPUT OF	and change of mailing  ASSESSMENTS DUE FOR YEADUNTY, FLORIDA  ector. Payments processe  0.00  eb 28, 2003 Mar 31, 2003	22620.60  00 DELINQUE Apr 1, 2  address*  AR 2002 06/05/2 d upon receip 00 DELINQUE Apr 1, 2
nt Due If marked By: Nov 30, 2002 De  * See reverse side  NOTICE OF AD VALORE  REA  in U.S. funds drawn on a U.S  nt Due If marked By: Nov 30, 2002 De  NOTICE OF AD VALORE  REA  in U.S. funds drawn on a U.S  nt Due If marked By: Nov 30, 2002 De  NOT NUMBER/SITE ADDRESS IF MAK	0.00 0.00 0.00 ec 31, 2002 Jan 31, 2003 F for important information M TAXES AND NON-AD VALOREM L PROPERTY TAXES FOR LEE CC. bank to: Lee County Tax Coll 0.00 0.00 ec 31, 2002 Jan 31, 2003 F	and change of mailing  ASSESSMENTS DUE FOR YEADUNTY, FLORIDA  ector. Payments processe  0.00  eb 28, 2003 Mar 31, 2003	22620.60  00 DELINQUE Apr 1, 2  address*  AR 2002 06/05/2 d upon receip 00 DELINQUE Apr 1, 2
nt Due If 0.00  arked By: Nov 30, 2002 De  * See reverse side  NOTICE OF AD VALORE  REA in U.S. funds drawn on a U.S  nt Due If 0.00  marked By: Nov 30, 2002 De  narked By: Nov 30, 2002 De  NT NUMBER/SITE ADDRESS IF MAK YOUR A	0.00 0.00 0.00 ec 31, 2002 Jan 31, 2003 F e for important information M TAXES AND NON-AD VALOREM L PROPERTY TAXES FOR LEE CC bank to: Lee County Tax Coll 0.00 0.00 ec 31, 2002 Jan 31, 2003 F ING AN EFT PAYMENT, YOUR INPUT OF	and change of mailing  ASSESSMENTS DUE FOR YEADUNTY, FLORIDA  ector. Payments processe  0.00  eb 28, 2003 Mar 31, 2003	22620.60  00 DELINQUE Apr 1, 2  address*  AR 2002 06/05/2 d upon receip 00 DELINQUE Apr 1, 2
nt Due If narked By: Nov 30, 2002 De  * See reverse side  NOTICE OF AD VALORE  in U.S. funds drawn on a U.S  nt Due If narked By: Nov 30, 2002 De  NT NUMBER/SITE ADDRESS 24-08-00000.0290	0.00 0.00 ec 31, 2002 Jan 31, 2003 F e for important information M TAXES AND NON-AD VALOREM L PROPERTY TAXES FOR LEE CC bank to: Lee County Tax Coll 0.00 0.00 ec 31, 2002 Jan 31, 2003 F ING AN EFT PAYMENT, YOUR INPUT OF UTHORIZATION TO AN ACH DEBIT.	and change of mailing ASSESSMENTS DUE FOR YEADUNTY, FLORIDA ector. Payments processe  0.00 eb 28, 2003 Mar 31, 2003 THE 10-DIGIT PIN NUMBER ABOV	22620.60  00 DELINQUE Apr 1, 2  address*  AR 2002 06/05/2 d upon receip 00 DELINQUE Apr 1, 2
nt Due If narked By: Nov 30, 2002 De  * See reverse side  NOTICE OF AD VALORE  in U.S. funds drawn on a U.S  nt Due If narked By: Nov 30, 2002 De  NT NUMBER/SITE ADDRESS 24-08-00000.0290	0.00 0.00 ec 31, 2002 Jan 31, 2003 F e for important information M TAXES AND NON-AD VALOREM L PROPERTY TAXES FOR LEE CC bank to: Lee County Tax Coll 0.00 0.00 ec 31, 2002 Jan 31, 2003 F ING AN EFT PAYMENT, YOUR INPUT OF UTHORIZATION TO AN ACH DEBIT. Paid *0301200306050	and change of mailing  ASSESSMENTS DUE FOR YEADUNTY, FLORIDA  ector. Payments processe  0.00 0.00  eb 28, 2003 Mar 31, 2003  THE 10-DIGIT PIN NUMBER ABOV	22620.60  00 DELINQUE Apr 1, 2  address*  AR 2002 06/05/2 d upon receip 00 DELINQUE Apr 1, 2
nt Due If narked By: Nov 30, 2002 De  * See reverse side  NOTICE OF AD VALORE  in U.S. funds drawn on a U.S  nt Due If narked By: Nov 30, 2002 De  NT NUMBER/SITE ADDRESS 24-08-00000.0290	0.00 0.00 ec 31, 2002 Jan 31, 2003 F e for important information M TAXES AND NON-AD VALOREM L PROPERTY TAXES FOR LEE Co. bank to: Lee County Tax Coll ec 31, 2002 Jan 31, 2003 F ING AN EFT PAYMENT, YOUR INPUT OF UTHORIZATION TO AN ACH DEBIT.  Paid  *0301200306050 BUSH PAUL S T	and change of mailing  ASSESSMENTS DUE FOR YEADUNTY, FLORIDA  ector. Payments processe  0.00 0.00  eb 28, 2003 Mar 31, 2003  THE 10-DIGIT PIN NUMBER ABOVE  1200445978*	22620.60  00 DELINQUE Apr 1, 2  address*  AR 2002 06/05/2 d upon receip 00 DELINQUE Apr 1, 2
nt Due If narked By: Nov 30, 2002 De  * See reverse side  NOTICE OF AD VALORE  in U.S. funds drawn on a U.S  nt Due If narked By: Nov 30, 2002 De  NT NUMBER/SITE ADDRESS 24-08-00000.0290	0.00 0.00 ec 31, 2002 Jan 31, 2003 F e for important information M TAXES AND NON-AD VALOREM L PROPERTY TAXES FOR LEE CC bank to: Lee County Tax Coll 0.00 0.00 ec 31, 2002 Jan 31, 2003 F ING AN EFT PAYMENT, YOUR INPUT OF UTHORIZATION TO AN ACH DEBIT.  Paid *0301200306050 BUSH PAUL S T FOR PAUL S BU	eb 28, 2003 Mar 31, 2003 and change of mailing ASSESSMENTS DUE FOR YEADUNTY, FLORIDA ector. Payments processe 0.00 0.00 eb 28, 2003 Mar 31, 2003 THE 10-DIGIT PIN NUMBER ABOV	22620.60  00 DELINQUE Apr 1, 2  address*  AR 2002 06/05/2 d upon receip 00 DELINQUE Apr 1, 2
nt Due If narked By: Nov 30, 2002 De  * See reverse side  NOTICE OF AD VALORE  in U.S. funds drawn on a U.S  nt Due If narked By: Nov 30, 2002 De  NT NUMBER/SITE ADDRESS 24-08-00000.0290	0.00 0.00 ec 31, 2002 Jan 31, 2003 F e for important information M TAXES AND NON-AD VALOREM L PROPERTY TAXES FOR LEE Co. bank to: Lee County Tax Coll ec 31, 2002 Jan 31, 2003 F ING AN EFT PAYMENT, YOUR INPUT OF UTHORIZATION TO AN ACH DEBIT.  Paid  *0301200306050 BUSH PAUL S T	and change of mailing  ASSESSMENTS DUE FOR YEADUNTY, FLORIDA  ector. Payments processe  0.00 eb 28, 2003 Mar 31, 2003  THE 10-DIGIT PIN NUMBER ABOV	22620.60  00 DELINQUE Apr 1, 2  address*  AR 2002 06/05/2 d upon receip 00 DELINQUE Apr 1, 2
nt Due If narked By: Nov 30, 2002 De  * See reverse side  NOTICE OF AD VALORE  in U.S. funds drawn on a U.S  nt Due If narked By: Nov 30, 2002 De  NT NUMBER/SITE ADDRESS 24-08-00000.0290	0.00 0.00 ec 31, 2002 Jan 31, 2003 F e for important information M TAXES AND NON-AD VALOREM L PROPERTY TAXES FOR LEE CC bank to: Lee County Tax Coll 0.00 0.00 ec 31, 2002 Jan 31, 2003 F ING AN EFT PAYMENT, YOUR INPUT OF UTHORIZATION TO AN ACH DEBIT.  Paid *0301200306050 BUSH PAUL S T FOR PAUL S BU 12610 WORLD F	and change of mailing  ASSESSMENTS DUE FOR YEADUNTY, FLORIDA  ector. Payments processe  0.00 eb 28, 2003 Mar 31, 2003  THE 10-DIGIT PIN NUMBER ABOV	22620.60  00 DELINQUE Apr 1, 2  address*  AR 2002 06/05/2 d upon receip 00 DELINQUE Apr 1, 2
nt Due If narked By: Nov 30, 2002 De  * See reverse side  NOTICE OF AD VALORE  in U.S. funds drawn on a U.S  nt Due If narked By: Nov 30, 2002 De  NT NUMBER/SITE ADDRESS 24-08-00000.0290	0.00 0.00 ec 31, 2002 Jan 31, 2003 F e for important information M TAXES AND NON-AD VALOREM L PROPERTY TAXES FOR LEE CC bank to: Lee County Tax Coll 0.00 0.00 ec 31, 2002 Jan 31, 2003 F ING AN EFT PAYMENT, YOUR INPUT OF UTHORIZATION TO AN ACH DEBIT.  Paid *0301200306050 BUSH PAUL S T FOR PAUL S BU 12610 WORLD F	and change of mailing  ASSESSMENTS DUE FOR YEADUNTY, FLORIDA  ector. Payments processe  0.00 eb 28, 2003 Mar 31, 2003  THE 10-DIGIT PIN NUMBER ABOV	22620.60  00 DELINQUE Apr 1, 2  address*  AR 2002 06/05/2 d upon receip 00 DELINQUE Apr 1, 2
nt Due If narked By: Nov 30, 2002 De  * See reverse side  NOTICE OF AD VALORE  in U.S. funds drawn on a U.S  nt Due If narked By: Nov 30, 2002 De  NT NUMBER/SITE ADDRESS 24-08-00000.0290	0.00 0.00 ec 31, 2002 Jan 31, 2003 F e for important information M TAXES AND NON-AD VALOREM L PROPERTY TAXES FOR LEE CC bank to: Lee County Tax Coll 0.00 0.00 ec 31, 2002 Jan 31, 2003 F ING AN EFT PAYMENT, YOUR INPUT OF UTHORIZATION TO AN ACH DEBIT.  Paid *0301200306050 BUSH PAUL S T FOR PAUL S BU 12610 WORLD F	and change of mailing  ASSESSMENTS DUE FOR YEADUNTY, FLORIDA  ector. Payments processe  0.00 eb 28, 2003 Mar 31, 2003  THE 10-DIGIT PIN NUMBER ABOV	22620.60  00 DELINQUE Apr 1, 2  address*  AR 2002 06/05/2 d upon receip 00 DELINQUE Apr 1, 2
nt Due If 0.00  * See reverse side  NOTICE OF AD VALORE  in U.S. funds drawn on a U.S.  nt Due If 0.00  marked By: Nov 30, 2002  Denote the provided state of the provided state	0.00 0.00 ec 31, 2002 Jan 31, 2003 F e for important information M TAXES AND NON-AD VALOREM L PROPERTY TAXES FOR LEE CC bank to: Lee County Tax Coll 0.00 0.00 ec 31, 2002 Jan 31, 2003 F ING AN EFT PAYMENT, YOUR INPUT OF UTHORIZATION TO AN ACH DEBIT.  Paid  *0301200306050 BUSH PAUL S T FOR PAUL S BU 12610 WORLD F FORT MYERS F	and change of mailing  ASSESSMENTS DUE FOR YEADUNTY, FLORIDA  ector. Payments processe  0.00 eb 28, 2003 Mar 31, 2003  THE 10-DIGIT PIN NUMBER ABOV	22620.60  00 DELINQUE Apr 1, 2  address*  AR 2002 06/05/2 d upon receip 00 DELINQUE Apr 1, 2
nt Due If 0.00  * See reverse side  NOTICE OF AD VALORE  in U.S. funds drawn on a U.S.  the Due If 0.00  * NOTICE OF AD VALORE  REA  in U.S. funds drawn on a U.S.  the Due If 0.00  the Nov 30, 2002  De NT NUMBER/SITE ADDRESS 24-08-00000.0290  LONGWATER CHASE CT  Make	0.00 0.00 ec 31, 2002 Jan 31, 2003 F e for important information M TAXES AND NON-AD VALOREM L PROPERTY TAXES FOR LEE CO. bank to: Lee County Tax Coll 0.00 0.00 ec 31, 2002 Jan 31, 2003 F ING AN EFT PAYMENT, YOUR INPUT OF UTHORIZATION TO AN ACH DEBIT.  Paid  *0301200306050 BUSH PAUL S T FOR PAUL S BL 12610 WORLD F FORT MYERS F	and change of mailing  ASSESSMENTS DUE FOR YEADUNTY, FLORIDA  ector. Payments processe  0.00 0.00 eb 28, 2003 Mar 31, 2003  THE 10-DIGIT PIN NUMBER ABOVE  2200445978*  RR SH TRUST PLAZA LN ST 1 L 33907	22620.60  00 DELINQUE Apr 1, 2  address*  AR 2002 06/05/2 d upon receip 00 DELINQUE Apr 1, 2
nt Due If 0.00  * See reverse side  NOTICE OF AD VALORE  in U.S. funds drawn on a U.S.  the Due If 0.00  * NOTICE OF AD VALORE  REA  in U.S. funds drawn on a U.S.  the Due If 0.00  narked By: Nov 30, 2002  Denote the Nov 30, 2002  NT NUMBER/SITE ADDRESS 24-08-00000.0290  LONGWATER CHASE CT  Make LEE	0.00 0.00 0.00 ec 31, 2002 Jan 31, 2003 F for important information  M TAXES AND NON-AD VALOREM L PROPERTY TAXES FOR LEE CO. bank to: Lee County Tax Coll 0.00 0.00 0.00 ec 31, 2002 Jan 31, 2003 F ING AN EFT PAYMENT, YOUR INPUT OF UTHORIZATION TO AN ACH DEBIT.  Paid  *0301200306050 BUSH PAUL S T FOR PAUL S BL 12610 WORLD F FORT MYERS F	and change of mailing ASSESSMENTS DUE FOR YEADUNTY, FLORIDA ector. Payments processe 0.00 0.00 eb 28, 2003 Mar 31, 2003 THE 10-DIGIT PIN NUMBER ABOVE 1200445978* FR 1SH TRUST PLAZA LN ST 1 L 33907	22620.60  00 DELINQUE Apr 1, 2  address*  AR 2002 06/05/2 d upon receip 00 DELINQUE Apr 1, 2
nt Due If 0.00  * See reverse side  NOTICE OF AD VALORE  in U.S. funds drawn on a U.S.  the Due If 0.00  * NOTICE OF AD VALORE  REA  in U.S. funds drawn on a U.S.  the Due If 0.00  narked By: Nov 30, 2002  Denote the Nov 30, 2002  NT NUMBER/SITE ADDRESS 24-08-00000.0290  LONGWATER CHASE CT  Make LEE	0.00 0.00 ec 31, 2002 Jan 31, 2003 F e for important information M TAXES AND NON-AD VALOREM L PROPERTY TAXES FOR LEE CO. bank to: Lee County Tax Coll 0.00 0.00 ec 31, 2002 Jan 31, 2003 F ING AN EFT PAYMENT, YOUR INPUT OF UTHORIZATION TO AN ACH DEBIT.  Paid  *0301200306050 BUSH PAUL S T FOR PAUL S BL 12610 WORLD F FORT MYERS F	and change of mailing ASSESSMENTS DUE FOR YEADUNTY, FLORIDA ector. Payments processe 0.00 0.00 eb 28, 2003 Mar 31, 2003 THE 10-DIGIT PIN NUMBER ABOVE 1200445978* FR 1SH TRUST PLAZA LN ST 1 L 33907	22620.60  00 DELINQUE Apr 1, 2  address*  AR 2002 06/05/2 d upon receip 00 DELINQUE Apr 1, 2
nt Due If 0.00  * See reverse side  NOTICE OF AD VALORE  in U.S. funds drawn on a U.S.  the Due If 0.00  * NOTICE OF AD VALORE  REA  in U.S. funds drawn on a U.S.  the Due If 0.00  narked By: Nov 30, 2002  Denote the Nov 30, 2002  NT NUMBER/SITE ADDRESS 24-08-00000.0290  LONGWATER CHASE CT  Make LEE	0.00 0.00 0.00 ec 31, 2002 Jan 31, 2003 F for important information  M TAXES AND NON-AD VALOREM L PROPERTY TAXES FOR LEE CO. bank to: Lee County Tax Coll 0.00 0.00 0.00 ec 31, 2002 Jan 31, 2003 F ING AN EFT PAYMENT, YOUR INPUT OF UTHORIZATION TO AN ACH DEBIT.  Paid  *0301200306050 BUSH PAUL S T FOR PAUL S BL 12610 WORLD F FORT MYERS F	and change of mailing  ASSESSMENTS DUE FOR YEADUNTY, FLORIDA  ector. Payments processe  0.00 0.00 eb 28, 2003 Mar 31, 2003  THE 10-DIGIT PIN NUMBER ABOVE  200445978*  R PLAZA LN ST 1 L 33907	22620.60  00 DELINQUE 3 Apr 1, 2  address*  AR 2002 06/05/2 d upon recei; 00 DELINQU 3 Apr 1, 2  VERIFIES
nt Due If 0.00  * See reverse side  NOTICE OF AD VALORE  in U.S. funds drawn on a U.S.  the Due If 0.00  * NOTICE OF AD VALORE  REA  in U.S. funds drawn on a U.S.  the Due If 0.00  narked By: Nov 30, 2002  Denote the Nov 30, 2002  NT NUMBER/SITE ADDRESS 24-08-00000.0290  LONGWATER CHASE CT  Make LEE	0.00 0.00 0.00 ec 31, 2002 Jan 31, 2003 F for important information  M TAXES AND NON-AD VALOREM L PROPERTY TAXES FOR LEE CO. bank to: Lee County Tax Coll 0.00 0.00 0.00 ec 31, 2002 Jan 31, 2003 F ING AN EFT PAYMENT, YOUR INPUT OF UTHORIZATION TO AN ACH DEBIT.  Paid  *0301200306050 BUSH PAUL S T FOR PAUL S BL 12610 WORLD F FORT MYERS F	and change of mailing ASSESSMENTS DUE FOR YEADUNTY, FLORIDA ector. Payments processe 0.00 0.00 eb 28, 2003 Mar 31, 2003 THE 10-DIGIT PIN NUMBER ABOVE 1200445978* FR 1SH TRUST PLAZA LN ST 1 L 33907	22620.60  00 DELINQUE 3 Apr 1, 2  address*  AR 2002 06/05/2 d upon recei; 00 DELINQU 3 Apr 1, 2  VERIFIES

TAXES AND NON-AD VALOREM ASSES PROPERTY TAXES FOR LEE COUNTY, NOTICE OF AD VALOF INTS DUE FOR YEAR 2002 \_ORIDA 06/05/2003 VALUES AND EXEMPTIONS OWNER NAME AND ADDRESS PIN NUMBER MARTIN JERRY P + ELISIE E MARKET ASSESSED VAL 1457160 ACCOUNT NUMBER 2801 FAIRVIEW PL STE O SOH ASSESSED VAL 1457160 30-45-24-08-00000.0280 GREENWOOD IN 46142 TAXABLE VAL 1457160 SITE ADDRESS 11360 LONGWATER CHASE CT LEGAL DESCRIPTION GULF HARBOUR YACHT + CC PH 1 PB 56 PGS 1-4 LT 28 + OR PAYMENTS 2999/455 27059.13 13557-395-1 12/26/2002 R BOOK: 2999 PAGE: 455 Е AD VALOREM TAXES DISTRICT CODE: 110 A TAXING AUTHORITY TELEPHONE MILL RATE MULTIPLIER TAXES LEVIED LEE COUNTY GENERAL REVENUE (239) 335-2221 .0043277 1457160.00 LEE COUNTY CAPITAL IMP  $\mathbf{L}$ (239) 335-2221 .0010124 1457160.00 1475,23 LEE CO UNINCORPORATED - MSTU (239)335-2221 .0012114 1457160.00 1765,20 PUBLIC SCHOOL - BY LOCAL BOARD K e (239)337-8215 .0025990 1457160.00 3787.16 PUBLIC SCHOOL BY STATE LAW (239).0059730 1457160.00 337-8215 8703.62 e p IONA MCGREGOR FIRE DISTRICT .0017500 1457160.00 (239) 433-0660 2550.03 P LEE COUNTY HYACINTH CONTROL (239) 694-2174 .0000327 1457160.00 47.65 LEE COUNTY LIBRARY FUND (239)335-2221 .0009630 1457160.00 1403.25 LEE COUNTY MOSOUITO CONTROL (239)694-2174 .0003294 1457160.00 479.99 R o r 682-2934 SFL WATER MGMT-EVERGLADE CONST .0001000 1457160.00 (561)145.72 WEST COAST INLAND WATERWAY (941) 485-9402 .0000400 1457160.00 58.29 O LEE COUNTY ALL HAZARDS - UNINC 335-2186 1457160.00 (239).0000733 106.81 γ SFL WATER MGMT-DISTRICT LEVY (561) 682-2934 .0005970 1457160.00 869.92 ō P u E Record R TOTALS FOR AD VALOREM: 0190089 27699.02 Т NON-AD VALOREM ASSESSMENTS Y LEVYING AUTHORITY TELEPHONE RATE BASIS AMOUNT SOLID WASTE ASSESSMENT (239) 338-3302 1..000000 ACTL LEVY 196.99 TOTALS FOR NON-AD VALOREM: 196.99 COMBINED TOTAL FOR AD VALOREM AND NON-AD VALOREM: 27896.01 0.00 0.00 0.00 Amount Due If 0.00 DELINQUENT \* 0.00 Nov 30, 2002 Dec 31, 2002 Feb 28, 2003 Postmarked By: Jan 31, 2003 Mar 31, 2003 Apr 1, 2003 See reverse side for important information and change of mailing address\* NOTICE OF AD VALOREM TAXES AND NON-AD VALOREM ASSESSMENTS DUE FOR YEAR 2002 REAL PROPERTY TAXES FOR LEE COUNTY, FLORIDA 06/05/2003 Pay in U.S. funds drawn on a U.S. bank to: Lee County Tax Collector. Payments processed upon receipt. Amount Due If 0.00 0.000.00 0.00 0.00 DELINQUENT Dec 31, 2002 2002 Jan 31, 2003 Feb 28, 2003 Postmarked By: Nov 30, Mar 31, 2003 Apr 1, 2003 IF MAKING AN EFT PAYMENT, YOUR INPUT OF THE 10-DIGIT PIN NUMBER ABOVE VERIFIES ACCOUNT NUMBER/SITE ADDRESS YOUR AUTHORIZATION TO AN ACH DEBIT. 30-45-24-08-00000.0280 e 11360 LONGWATER CHASE CT Paid \*0301200306050200445977\* u 'n MARTIN JERRY P + ELISIE E 2801 FAIRVIEW PL STE O GREENWOOD IN 46142 W h р Make Payable To: P O BOX 1609 y m LEE COUNTY FT MYERS FL 33902-1609 е TAX COLLECTOR \*339021609098\*

EXHIBIT "C" PAGE 2 of 2 00000000



THIS INSTRUMENT PREPARED BY: Denis H. Noah, Esq. P. O. Box 280 Ft. Myers, FL 33902

# INSTR # 4840461 OR BK 03235 PG 0177

RECORDED 03/24/00 02:40 PM
CHARLIE GREEN CLERK OF COURT
LEE COUNTY
RECORDING FEE 15.00
DOC TAX PD(F. 9.201.02) 0.70
DEPUTY CLERK B Cruz

#### THIS INSTRUMENT WAS PREPARED WITHOUT BENEFIT OF TITLE EXAMINATION

#### WARRANTY DEED

THIS INDENTURE, made this \_\_\_\_\_\_ day of March, 2000 between PAUL S. BUSH, a single man, whose mailing address is 12800 University Drive, Sulte 650, Fort Myers, Florida 33907, of the County of Lee and State of Florida, party of the first part, and PAUL S. BUSH, Trustee under the Paul S. Bush Declaration of Trust dated December 21, 1999, whose mailing address is 12800 University Drive, Suite 650, Fort Myers, Florida 33907, of the County of Lee and State of Florida, party of the second part,

WITNESSETH that the said party of the first part, for and in consideration of the sum of TEN (\$10.00) DOLLARS and other good and valuable consideration, to him in hand paid by the said party of the second part, the receipt whereof is hereby acknowledged, has granted, bargained and sold to the said party of the second part, his heirs and assigns forever, the following described land, situate lying and being in the County of Lee, State of Florida, to wit:

#### Parcel 1:

Lot 161, GULF HARBOUR YACHT AND COUNTRY CLUB, PHASE ONE, according to the Plat thereof recorded in Plat Book 56, Pages 1 through 4, Public Records of Lee County, Florida.

#### Parcel 2:

Lots 29 and 30, GULF HARBOR YACHT AND COUNTRY CLUB, PHASE ONE, as shown in Plat recorded in Plat Book 56, Page 1, Public Records of Lee County, Florida.

#### Parcel 3:

Unit No. T-S 302 and Unit No. T-S 303, Sanibel Harbour Tower South, a Condominium, according to the Condominium Declaration and Exhibits thereof on file and recorded in the Office of the Clerk of the Circuit Court in Official Records Book 1826, at Pages 1607 through 1670, inclusive, and as recorded in Condominium Plat Book 13, at Pages

23 through 28, inclusive, both of the Public Records of Lee County, Florida; together with all appurtenances thereunto appertaining and specified in said Condominium Declaration. Subject to restrictions, easements and reservations and designations of record as stated in said Condominium Declaration, which Party of the second part hereby assumes and agrees to observe, comply with, perform and to be subject to, including, but not limited to, payment of all assessments as may be determined pursuant to said Condominium Declaration.

Parcels 1, 2 and 3 above are conveyed subject to easements, restrictions and reservations of record and real property taxes and assessments for the year 2000 and subsequent years.

The party of the second part is hereby given full power and authority to protect, conserve, convey and otherwise deal with the real property conveyed herein pursuant to the provisions of Florida Statute 689.071.

Parcel Identification Nos.:

30-45-24-08-00000.0161

30-45-24-08-00000.0290

30-45-24-08-00000.0300 09-46-23-06-000TS.0302

09-46-23-06-000TS,0303

And the said party of the first part does hereby fully warrant the title to said land, and will defend the same against the lawful claims of all persons whomsoever.

IN WITNESS WHEREOF, the said party of the first part has hereunto set his hand and seal the day and year first above written.

Signed, Sealed and Delivered in the Presence of:

Witness Signature

PALI S RUSH

Elane M. Cobtree

(Type/Print Name of Witness)

AYIWEGUSLI

margaret atkins

(Type/Print Name of Witness)

#### STATE OF FLORIDA

COUNTY OF LEE	. س
	17/3
The foregoing instrument was acknowledged before me this	1/

The foregoing instrument was acknowledged before me this day of March, 2000 by PAUL S. BUSH, who is personally known to me or who produced as identification.

My Commission Expires:

Notary Public, State of Florida
DONINA J. DOYLE
Contribution # CC 728783
Comm. Expires Mar. 18, 2002

(Type/Print Name of Notary)

Commission No:\_



THIS INSTRUMENT PREPARED BY: Denis H. Noah, Esq. P. O. Box 280 Ft. Myers, FL 33902 INSTR # 5734919
Official Records BK 03862 PG 3836
RECURDED 03/05/2003 04:44:00 PM
CHARLIE GREEN, CLERK OF COURT
LEE COUNTY
RECORDING FEE 15.00
DEED DOC 0.70
DEPUTY CLERK J Miller

4)

#### **WARRANTY DEED**

THIS INDENTURE, made this \_\_\_\_\_ day of March, 2003 between PAUL BUSH, a married man, joined by DIANE BUSH, his wife, whose mailing address is 12610 World Plaza Lane, Building 61, Suite 1, Ft. Myers, FL 33907, of the County of Lee and State of Florida, party of the first part, and PAUL S. BUSH, Trustee under the Paul S. Bush Declaration of Trust dated December 21, 1999, whose mailing address is 12610 World Plaza Lane, Building 61, Suite 1, Ft. Myers, FL 33907, of the County of Lee and State of Florida, party of the second part,

WITNESSETH that the said party of the first part, for and in consideration of the sum of TEN (\$10.00) DOLLARS and other good and valuable consideration, to him in hand paid by the said party of the second part, the receipt whereof is hereby acknowledged, has granted, bargained and sold to the said party of the second part, his heirs and assigns forever, the following described land, situate lying and being in the County of Lee, State of Florida, to wit:

A tract or parcel of land lying in Section 30, Township 45 South, Range 24 East, Lee County, Florida, being a parcel as described in Official Record Book 2999, Pages 0457 and 0458 of the Public Records of said Lee County and further bound and described as follows:

Beginning at the Northwest corner of Lot 29, Gulf Harbour Yacht and Country Club Phase One, as recorded in Plat Book 56, Pages 1 through 4 of the Public Records of Lee County, Florida; thence N12°29'09"W along the prolongation of the West line of said Lot 29 for 42 feet more or less to the waters of the Caloosahatchee River; thence Northeasterly along the waters of the Caloosahatchee River for 110 feet more or less to an intersection with a prolongation of the East line of said Lot 29; thence S12°29'09"E along said prolongation for 41 feet more or less to the Northeast corner of said Lot 29; thence S76°48'55"W along the North line of said Lot 29 for 105.02 feet; thence S77°43'33"W along said North line for 4.98 feet; to the point of beginning.

#### ALSO:

A tract or parcel of land lying in Section 30, Township 45 South, Range 24 East, Lee County, Florida, being a parcel as described in Official Record Book 2999, Page 0459 and 0460, of the Public Records of said Lee County and further bound and described as follows:

Beginning at the Northwest corner of Lot 30, Gulf Harbour Yacht and Country Club Phase One, as recorded in Plat Book 56, Pages 1 through 4 of the Public Records of Lee County, Florida; thence N12°29'09"W along the prolongation of the West line of

said Lot 30 for 46 feet more or less to the waters of the Caloosahatchee River; thence Northeasterly along the waters of the Caloosahatchee River for 110 feet more or less to an intersection with a prolongation of the East line of said Lot 30; thence S12°29'09"E along said prolongation for 42 feet more or less to the Northeast corner of said Lot 30; thence S77°43'33"W along the North line of said Lot 30 for 106.70 feet; thence S76°29'06"W along said North line for 3.30 feet; to the point of beginning.

The above property is conveyed subject to easements, restrictions and reservations of record and real property taxes and assessments for the year 2002 and subsequent years.

The party of the second part is hereby given full power and authority to protect, conserve, convey and otherwise deal with the real property conveyed herein pursuant to the provisions of Florida Statute 689.071.

Parcel Identification Nos.:

30-45-24-08-00000.0290

30-45-24-08-00000.0300

And the said party of the first part does hereby fully warrant the title to said land, and will defend the same against the lawful claims of all persons whomsoever.

**IN WITNESS WHEREOF**, the said party of the first part have hereunto set their hands and seals the day and year first above written.

	Signed, Sealed and Delivered	•
	in the Presence of:	Pal & Bul
	Witness	PAUL BUSH
	Denis H. NOAh	
	(Type/Print name of Witness)	
	( Judoth M) + So	
	Witness	
_	Judith M. Terry	
	(Type/Print name of Witness)	
_	Der G. Nul	Diane Bush
	Witness	DIANE BUSH
	Denis H. Noph	
	(Type/Print name of Witness)	
	( Judith II) ten	
	Witness	
	Judith M terry	
	(Type/Print name of Witness)	

#### STATE OF FLORIDA

COUNTY OF LEE

000147 1 07 EEE	ı	
The foregoing instrument was acknow PAUL BUSH and DIANE BUSH, who are per	vledged before me this 5 day of N sonally known to me or who have produc	larch, 2003 by
	as i	dentification.
My Commission Expires:  Judith M. Perry MY COMMISSION # DD099832 EXPIRES April 25, 2005	Notary Public	Õ
BONDED THRU TROY FAIN INSURANCE, INC.	Print/Type Name of Notary	
	Commission No.	

#1101578

This Document Prepared By: DAVID K. FOWLER, ESQ. HENDERSON, FRANKLIN, STARNES & HOLT, P.A. 1715 MONROE STREET POST OFFICE BOX 280 FORT MYERS, FL. 33902-0280

#### 4162485

Parcel ID Number: 30-45-24-08-00000.0280 Grantee #1 TIN: Grantee #2 TIN:

Warranty Deed

This Indenture, Made this day of May . 1997 A.D. . DAVID J. DER HAGOPIAN, TRUSTEE OF THE DAVID J. DER HAGOPIAN DECLARATION OF TRUST DATED AUGUST 19, 1988,

ថ្លី of the Councy of Lee Subs of Flor IS JERRY P. MARTIN and ELSIE E. MARTIN, husband and wife, State of Florida , grantor, and

State of Indiana

of the County of

, grantees.

Witnesseth that the GRANTOR, for and in consideration of the sum of and other good and valuable consideration to GRANTOR in hand paid by GRANTEES, the receipt whereof is hereby atknowledged, has

granted, bargained and sold to the said GRANTEES and GRANTEES' heirs and assigns forever, the following described land, sinuse, State of Florida to with lying and being in the County of Lee

Lot 28, GULF HARBOUR YACHT AND COUNTRY CLUB, PHASE ONE, as shown in plat recorded in Plat Book 56, Page 1, Public Records of Lee County, Florida.

Subject to restrictions, reservations and easements of record, if any, and taxes and assessments for the year 1997 and all subsequent years.

and the granus does hereby fully warrant the title to said land, and will defend the same against lawful claims of all persons whomsoever. In Witness Whereof, the gransor has hereunto set his hand and seal the day and year first above written.

Signed, scaled and delivered in our presence:

DAVID J. DER HAGOPIAN, TRUSTEE OF THE DAVID I DER HAGOPJAN DECLARATION OF TRUST DATED AUGUST 19, 1988

(Seal (Seal

Printed Names. Witness

DAVID J. DER HAGOPIAN, TRUSTEE

P.O. Address 16960 TIMBERLAKES, Fort Myers, FL 33908

Printed Name: Witness

STATE OF FLORIDA COUNTY OF LEE

The foregoing instrument was acknowledged before me this DAVID J. DER HAGOPIAN, TRUSTEE on behalf of said Florida trust

1997

who is personally known to me or who has produced his as identification.

Printed Name: 1

NOTARY PUBLIC My Commission Expires:

DEBORAH A. STOCKMAII My Compossion & CC 470238 EXPIRES: June 8, 1999 Thru Notary Public Under

200

Prepared by & return to: Florida Design Communities, Inc. 15000 McGregor Blvd. Ft. Myers, Florida 33908

#### 4450869

#### QUIT CLAIM DEED

This Quit Claim Deed, Made this July 30, 1998, between FLORIDA DESIGN COMMUNITIES, INC., a Delaware corporation, 15000 McGregor Blvd., Ft. Myers, FL 33908 of the County of Lee, State of Florida, Grantor and Jerry Martin & Elsie Martin, Rusband and Wife, whose address is 11360 Longwater Chase CE., Ft. Myers, FL 33908, of the County of Lee, State of Florida, Grantee.

Witnesseth, that the Grantor, for and in consideration of the sum of TEN & NO/100 (\$10.00).....-DOLLARS, and other good and valuable consideration to Grantor in hand paid by Grantee, the receipt of which is hereby acknowledged, has granted, bargained and quitclaimed to the said Grantee and Grantee's heirs and assigns forever, the following described land, situate, Tying and being in the County of Lee, State of Florida, to wit:

SEE ATTACHED FOR LEGAL DESCRIPTION

Subject to covenams, restrictions, easements, reservations recorded and unrecorded, and rights-of-way written and unwritten for Tract E, Preservation Area. Also subject to taxes for 1998

To Have and to Hold the same together with all and singular the appurtenances thereunto belonging or in anywise appertaining, and all the estate, right, title, interest, lien, equity and claim whatsoever of Grantor, either in law or equity, for the use, benefit and profit of the said Grantee forever.

In Witness Whereof, the Grantor has hereunto set his/her/their hand(s) and seal(s) the day and year first above written.

Signed, Scaled and delivered in our presence:

FLORIDA DESIGN COMMUNITIES, INC.

Kina K. MOKAN

printed name

By: Tim Oak, Vice-President

ACKNOWLEDGMENT

STATE OF FLORIDA COUNTY OF LEE

The foregoing insurument was acknowledged before me this July 30, 1998 by TIM OAK, Vice-President of FLORIDA DESIGN COMMUNITIES, INC., a Delaware corporation, who is/are personally known to me or who, produced as identification.

Notary Public

My Commission Expires:

LISA M KEY

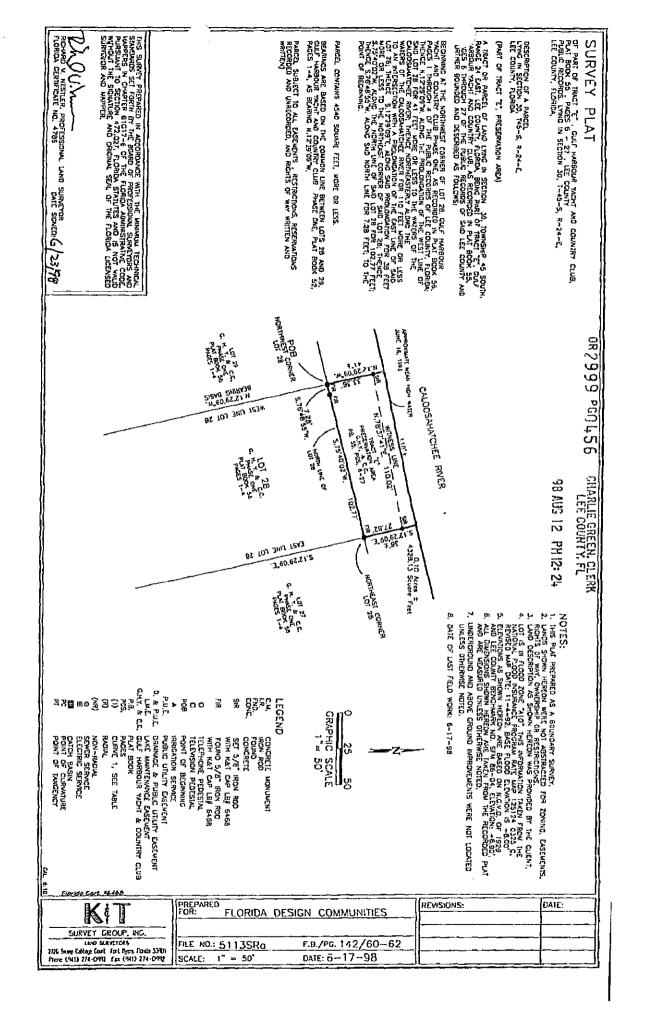
MATERIAL LISA M KEY

MY CONMISSION CC 747659

INPRES 55 14 2002

LISA S TOTAL S TO THE STORY OF T

RECORDED BY JOANNE MILLER, D.C. 55 hliss 6662m





April 9, 2003

Mr. Russell P. Schropp Henderson Franklin 1715 Monroe Street Fort Myers, FL 33902

Re: Proposed Vacation of Easement for Lots 29 & 30 Gulf Harbour Subdivision

Dear Mr. Schropp,

FPL would have no objection to vacating a 12-foot wide Public Utility Easement centered on the lot line common to Lots 29 & 30, Gulf Harbour Yacht and Country Club, Phase 1 Plat Book 56, Pages 1-4, Public Records of Lee County, Florida.

If you have any question, please call me at (941) 415-1329.

Sincerely,

Jane Gunter

**Customer Project Manager** 



P. O. Box 370 Fort Myers, FL 33902-0370

April 11, 2003

Henderson, Franklin, Starnes & Holt, P.A. Post Office Box 280 Fort Myers, Florida 33902-0280

Attn: Russell P. Schropp

RE: Vacation of Utility Easement – Gulf Harbor, Phase I Paul S. Bush, Trustee and Mr. & Mrs. Jerry P. Martin

Dear Mr. Schropp:

Sprint-Florida Incorporated has reviewed the plans for the above referenced proposal. Based on the review of the request, we do not have any objections to the vacation of the 12' drainage and utility easement located along the common lot line of:

Lots 28 and 29, GULF HARBOR YACHT AND COUNTRY CLUB, Phase One, Plat Book 56, Pages 1-4, Public Records of Lee County, Florida.

If you should have any questions or require additional information, please give me a call at (239) 336-2030.

Sincerely,

Sprint-Florida Incorporated

Josels H. Mitchell

Jack H. Mitchell

Network Engineer I

cc: File



**BOARD OF COUNTY COMMISSIONERS** 

(941)479-8531

Writer's Direct Dial Number:

Bob Janes

April 23, 2003

Douglas R. St. Cerny District Two

Russell P. Schropp Henderson, Franklin P. O. Box 280

Ray Judah District Three

Fort Myers, FL 33902-0280

Andrew W. Coy

John E. Albion District Five

Donald D. Stilwell County Manager

James G. Yaeger County Attorney

Diana M. Parker County Hearing

Examiner

SUBJECT: PETITION TO VACATE PLATTED DRAINAGE AND PUBLIC UTILITY EASEMENT

GULF HARBOUR YACHT AND COUNTRY CLUB, PHASE 1

STRAP #S: 30-45-24-08-00000.0280 & .0290

Dear Mr. Schropp:

Lee County Utilities is in receipt of your letter and associated attachments concerning a proposed Petition to Vacate an existing 12-foot wide public utility easement centered on the common lot line between Lots 28 and 29 of Gulf Harbour Yacht and Country Club, Phase 1 as recorded in Plat Book 40, Page 39 of Lee County Public Records. Lee County Utilities has reviewed your request and currently has **NO OBJECTION** to the proposed vacation.

However, please be advised that record drawings indicate that Lee County Utilities owns and maintains potable water and sanitary sewer facilities within or near the easement to be vacated. Lee County Utilities' position of 'No OBJECTION' is based in part, on the belief that those facilities are located within the road right of way, public utility easement and/or the additional 10' wide public utility easement along the street boundary of each tract and lot as dedicated in the plat book noted in paragraph one above. These platted easements are to remain intact.

If you should have any questions, or require further assistance, please do not hesitate to contact our office at 479-8531.

Sincerely,

LEE COUNTY UTILITIES

Terry A. Kelley

Senior Engineering Technician Utilities Engineering Division

VIA FACSIMILE #(239)334-4100 ORIGINAL MAILED 04/23/03

cc: Correspondence File

2931 Michigan Avenue Fort Myers, Florida 33916 Phone 941-334-8828 Fax 941-334-8575

# comcast.

April 17, 2003

Henderson/Franklin Attorneys At Law C/O Russell Schropp 1715 Monroe St PO BOX 280 Ft Myers, FL 33902

Re: Request for a letter of Review and Recommendation on a Proposed Easement Vacation of the Following Location: Lots 28 and 29, Gulf Harbour Yacht and Country Club, Phase One, Plat Book 56, Pages 1-4 Public Records of Lee County, Florida

Dear Mr. Russell Schropp,

Comcast has no objection with the vacation of the above referenced utility easement. All utilities are located in the front 10' public utility easement and should not hinder your request to vacate.

If you should have any further questions or concerns, please feel free to contact me here at (239)432-1865.

Cordially,

Lucia Vera

**Project Coordinator** 



**BOARD OF COUNTY COMMISSIONERS** 

(239) 479-8348

Writer's Direct Dial Number.

Bob Janes District One

Douglas R. St. Cerny District Two

Ray Judah District Three

Andrew W. Coy District Four

John E. Albion District Five

Donald D. Stilwell County Manager

James G. Yaeger County Attorney

Diana M. Parker County Hearing Examiner September 2, 2003

Russell P. Schropp, Attorney for Petitioners

P. O. Box 280

Ft. Myers, Florida 33902-0280

Re: Recommendation for proposed vacation of a 12-foot wide Easement,

located between 11360 and 11370 Longwater Chase Court, Ft. Myers,

Florida 33908. VAC2003-00036

Dear Mr. Schropp:

This office has received your request to vacate a 12-foot wide Drainage and Public Utility Easement lying 6-feet on either side of the common property line lying between Lots 28 and 29, Gulf Harbour Yacht and Country Club, Phase One, as shown and recorded in Plat Book 56, Pages 1-4, of the Public Records of Lee County, Florida, LESS AND EXCEPT the South 10-feet thereof.

You indicate approval of this easement vacation would resolve title issues on both properties that have arisen as a result of improvements constructed within the easement. Based on a review of the information provided and our subsequent research, this office has no objection to the proposed vacation.

Sincerely,

DEPARTMENT OF COMMUNITY DEVELOPMENT Development Services Division

Pete Eckenrode

Director

PJE/rlm

U:\200307\VAC20030.003\6\DCDLETTER.DOC



**BOARD OF COUNTY COMMISSIONERS** 

Writer's Direct Dial Number(941) 479-8124

Bob Janes District One

Mr. Russell P. Schropp

Tuesday, May 27, 2003

Douglas B. St. Cerny Henderson Franklin, Attorneys at Law

Ray Judah

P.O. Box 280

District Three

Fort Myers, FL 33902-0280

Andrew W. Cov District Four

John E. Albion District Five

Re:

Petition to Vacate a twelve (12) foot wide public utility and drainage easement common to Lots 28 and 29, Phase One, Gulf Harbor Yacht and Country Club Subdivision, as recorded in Plat Book 56 Page 1-4, Public

Donald D. Stilwell County Manager

Records of Lee County, Florida.

James G. Yaeger County Attorney

Dear Mr. Schropp:

Diana M. Parker County Hearing Examiner

Based on the review of the documents submitted with your request, Lee County Division of Natural Resources has no objection to the vacation of a portion of the subject public utility and drainage easement.

Should you have any questions, please call me at the above telephone number.

Regards,

LEE COUNTY PUBLIC WORKS DEPARTMENT



Allen L. Davies, Jr. Natural Resources Division

Don Blackburn, Development Services -cc: Joan Henry, County Attorney's Office Margaret Lawson, LCDOT Roland Ottolini, P.E., NRD

S:\NATRES\SURFACE\DOCUMENT\vac335.doc

## AFFECTED PROPERTY OWNERS

Paul S. Bush, Trustee 12610 World Plaza Lane Suite 1 Fort Myers FL 33907

Jerry P. and Elisie E. Martin 2801 Fairview Pl. Suite O Greenwood IN 46142

Sanibel Office • Tel: 239.472.6700

Reply to Russell P. Schropp Direct Dial Number 239.337.8414 F-Mail: russell.schropp@henlaw.com

June 5, 2003

# VIA CERTIFIED MAIL RETURN RECEIPT REQUESTED

Mr. and Mrs. Jerry P. Martin 2801 Fairview Place, Suite O Greenwood, IN 46142

Re: Vacation of Utility Easement

Dear Mr. and Mrs. Martin:

As you know, our law firm will soon be submitting a Petition to Vacate the utility easement along the common property line between your property and the adjoining lot owned by Paul S. Bush, Trustee. County vacation procedures require that we provide adjacent property owners with certified notice of the proposed vacation. Please allow this letter to serve as the required notice of the Petition to Vacate the 12 foot wide drainage and public utility easement lying 6 feet on each side of the common lot line between Lots 28 and 29, Gulf Harbour, Phase I, Plat Book 56, Page 1, Public Records of Lee County, Florida.

Please call me should you have any questions. Thank you.

Sincerely

Russell P. Schropp

RPS/wm

cc: Steven I. Winer, Esq. (via certified mail)

	2. Article Number  COMPLETE THIS SECTION ON DELIVERY  A. Received by (Please Print Clearly)  B. Date of Delivery  C. Signature  Agent Addressee  D. Is delivery address different from item 1?  Yes I YES, enter delivery address below:	
	3. Service Type CERTIFIED MAIL  4. Restricted Delivery? (Extra Fee) Yes  1. Article Addressed to:	2
	Court Tre. Jarry 2. derena Code Karrany Place, surbe o Greenwood, in 48142	*
	RPS/40         6694/31           PS Form 3811, June 2000         Domestic Return Receipt	
	The state of the s	
	Postage \$ 37  Certified Fee Return Receipt Fee (Endorsement Required)  Restricted Delivery Fee (Endorsement Required)  Total Postage \$ 4442  Total Postage & Fees	
	C	_
•	12.45/40 6694/2/ US Postal Service Certified Mail Receipt	_



Sanibel Office • Tel: 239.472.6700

Reply to Russell P. Schropp Direct Dial Number 239.337.8414 E-Mail: russell.schropp@henlaw.com

June 5, 2003

# VIA CERTIFIED MAIL RETURN RECEIPT REQUESTED

Mr. Paul S. Bush, Trustee 12610 World Plaza Lane, Suite 1 Fort Myers, 33907

Re:

Vacation of Utility Easement

Dear Mr. Bush:

As you know, our law firm will soon be submitting a Petition to Vacate the utility easement along the common property line between your property and the adjoining lot owned by Jerry P. and Elisie Martin. County vacation procedures require that we provide adjacent property owners with certified notice of the proposed vacation. Please allow this letter to serve as the required notice of the Petition to Vacate the 12 foot wide drainage and public utility easement lying 6 feet on each side of the common lot line between Lots 28 and 29, Gulf Harbour, Phase I, Plat Book 56, Page 1, Public Records of Lee County, Florida.

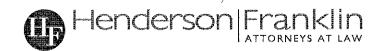
Please call me should you have any questions. Thank you.

Sincerely,

Russell P. Schropp

RPS/wm

2. Article Number COMPLETE THIS SECTION ON DELIVERY C. Signature ☐ Agent ☐ Addressee D. Is delivery address different from item 1? ☐ Yes 2522 1081 248P 10PE 0417 If YES, enter delivery address below: □ No 3. Service Type CERTIFIED MAIL 4. Restricted Delivery? (Extra Fee) ☐ Yes 1. Article Addressed to: Mr. Paul G. Bush, Trustee 12610 World Plaza Ln., Ste. 1 · Port Myers, FL 33907 PS Form 3811, April 2002 Domestic Return Receipt 37 Postage Centiled Certified Fee Mail Return Receipt Fee (Endorsement Required) Receipt 1.601 Restricted Delivery Fee (Endorsement Required) ш Total Postage & Fees HAMAN KODIN BECKLIFT BECK Certified Mall Receipt 2



1715 Montroe Street (33901) Post Office Box 280 • Fort Myers, FL 33902 0280 <u>Tel: 239.334.4121 • Fox: 239.334.4100 • www.henlaw.com</u>

Office Sanibel • Tel: 239.472.6700

August 12, 2003

#### Memorandum

TO:

Lee County Development Review

FROM:

Russell P. Schropp

Re:

Petition to Vacate Case No. VAC2003-00036

Lots 28, 29, and 30, Gulf Harbour

Please accept this memo as the Petitioners' Letter of Explanation for the above-referenced vacation.

The Petition to Vacate seeks to have the County vacate a 12-foot wide drainage and public utility line located 6-feet on either side of the common lot line running between Lots 28 and 29, Gulf Harbour Yacht and Country Club Subdivision, Phase One, Plat Book 56, Pages 1-4, Public Records of Lee County. The purpose of the vacation is alleviate possible encroachments that could be raised as title objections arising from minor improvements done within the easement area, specifically, a concrete pad for air conditioners, rip-rap retaining wall, sprinkler heads, and concrete wall.

No objection has been received from any utility company or county agency with regard to the vacation request, and no impact to the provision of utility service or drainage would be anticipated.

/rs

#### LEGAL DESCRIPTION


Lots 28 and 29, GULF HARBOUR YACHT AND COUNTRY CLUB, PHASE ONE, as shown in the plat recorded in Plat Book 56, Page 1, Public Records of Lee County, Florida.

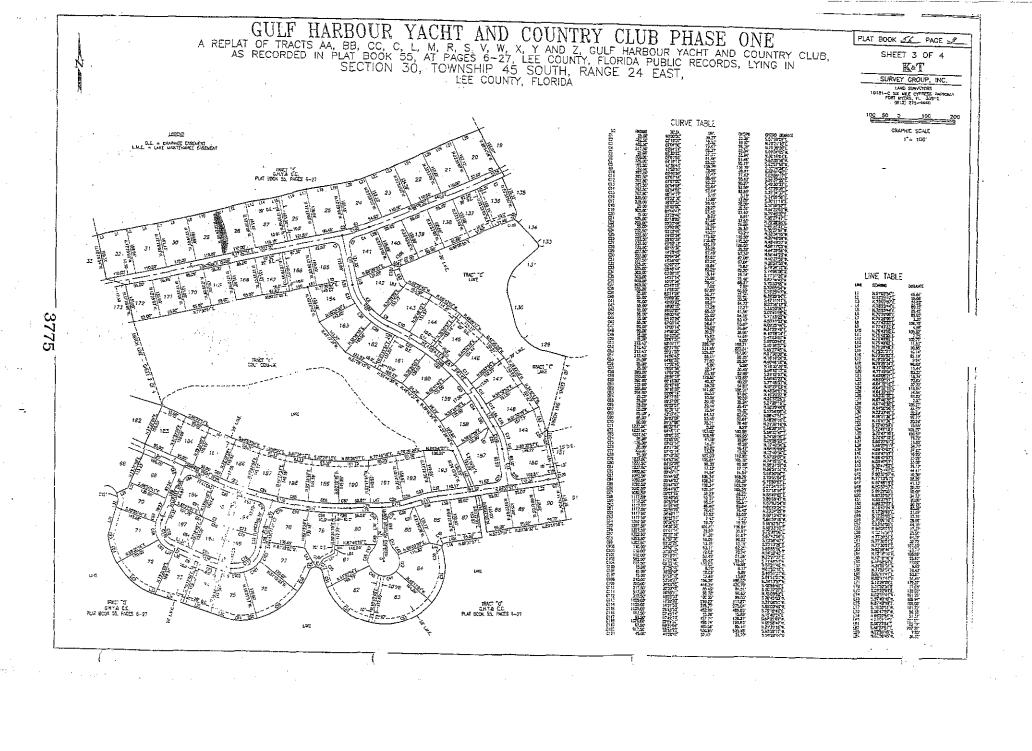
### STREET ADDRESSES

11360 and 11370 Longwater Chase Court, Fort Myers FL 33908

### STRAP NUMBERS

30-45-24-08-00000.0280 and .0290



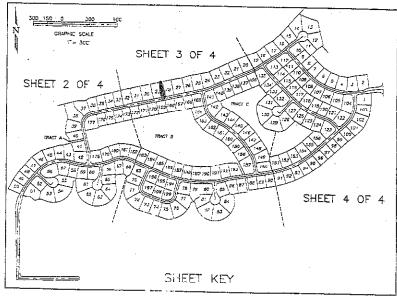


A REPLAT OF TRACTS AA, BB, CG, C, L, M, R, S, V, W, X, Y AND Z, GULF HARBOUR YACHT AND COUNTRY CLUB. AS RECORDED IN PLAT BOOK 55, AT PAGES 6 THRU 27, LEE COUNTY, FLORIDA PUBLIC RECORDS, LYING IN SECTION 30, TOWNSHIP 45 SOUTH, RANGE 24 EAST, LEE COUNTY, FLORIDA

PLAT BOOK \_256\_ PAGE \_Z SHEET 1 OF 4 KaT SURVEY GROUP, INC. LAND SURVEYORS
10181-C SIX MEL CIPRESS FA
FORT MYERS, F. 33912
(813) 275-4440

NOTICE:

LANDS DESCRIBED IN THIS PLAT ARE SUBDIVIDED BY THE DEVELOPER WITHOUT THE ROADS, DRAINAGE AND SEWER FACILITIES BEING ACCEPTED FOR MAINTENANCE BY LEE COUNTY. ANY PURCHASER OF A LOT IN THIS SUBDIVISION IS ADVISED THAT HE MAY BE SUBJECT TO ASSESSMENT OR CALLED UPON TO BEAR A PORTION OR ALL OF THE EXPENSE OF CONSTRUCTION, MAINTENANCE OR IMPROVEMENT OF ROADS, DRAINAGE AND SEWER FACILITIES.



CLERK'S CERTIFICATION:

3674025

Lie Salla SEAL

INCY OF VE OF

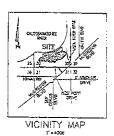
MARY GARS

Charlie Green MANE MALE COLL ARLICA CHRESTOP, DIMISION OF KALLE PARKEL & WHITE NOSE WALTER OF MC CARTHY

SEAL

THERE MAY SE ADDITIONAL RESTRICTIONS THAT ARE NOT RECORDED ON THIS PLAT THAT MAY BE FOUND IN THE PUBLIC RECORDS OF THIS DOUNTY.

EASEMENT DEDICATION: THERE IS A 12 FORT WIDE DRAWNER AND RUBLE STREET EACH THREE STREET AS NOTICE STREET ON EACH SIZE OF THE SIZELINGS OF EACH LAST, EXCEPT AS NOTICE THERE IS A 10 FOOT WISE PURE! UTALIT EASILIEST MEDIC THE STREET SOUTHWAY OF EACH TRACT WISE LOT. ROAD RIGHT OF WATS ARE DRAWNED AND PUBLIC LINEAR EASTWORKS. THERE IS A 20" LINE WANTERWAYED EXEMENT ALONG THE LINE BOUNDARY OF



LINETYPE KEY:

SHEET MAICHENES - SHEET MATCHLINES AND LET RECOGNISE

NOTES & LEGEND: DANIES ON DE POTES DE LESA DE LOS CESAS DE COURSE 1980 S. Jean Danies Departuras Courses de Courses

SHYLASE - GULF HARBOUR THEIR AND CHARRY CLUB

- DESCRIES FOUND 4"X4" EDITEDTE NOMBRENT AND ESSA

- MUNICIPALS RECORDED DE CURRE OR PRODUCTIONE A

DEDICATION:

NAME TREBELIES D. LEARNES

NOTARY SEACH

ACKNOWLEDGEMENT:

SUN CITY CONTER CORP.

STATE OF FLURIDA, COUNTY OF USE

MORTGAGEE CONSENT

MORTGAGES ACKNOWLEDGEMENT:

STATE OF GEORGIA, COUNTY OF DEKALB



SURVEYORS CERTIFICATE:

I PURINER CERTIFY THAT THE PERMANENT REFERENCE MONUMENTS (PRIMES) HAVE BEEN PLACED AT THE COCKNOWS SHOWN ON THIS PLAT.

PROFESSIONAL LAND KURVEYOR, FLORIDA EFREIFICATE NG. 4484

 $\omega$ 

From:

Russell Schropp Don Blackburn

To: Subject:

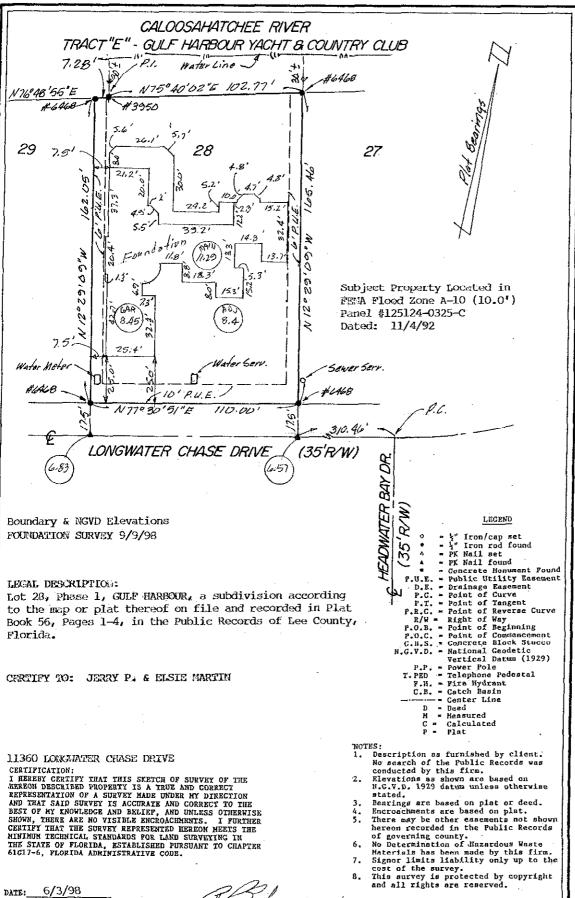
Re: Gulf Harbor Petition to Vacate

thanks

>>> "Don Blackburn" <BLACKBDR@leegov.com> 04/09/03 11:19AM >>> Hi Russeil,

Regarding the letter of Review and Recommendation from Pete. Pete's letter is a summation of everybody else's letter. Because of that you don't need it to submit the Vacation. After he does issue his letter you will get a copy of it. thanks

Don Blackburn Development Review Manager 239-479-8587 ext.15



11360 LORGHATER CHASE IMAVE
CERTIFICATION:

I HEREBY CERTIFY THAT THIS SKETCH OF SURVEY OF THE
MEREND DESCRIBED PROPERTY IS A TRUE AND CORRECT
REPRESENTATION OF A SURVEY MADE UNDER MY DIRECTION
AND THAT SAID SURVEY IS ACCURATE AND CORRECT TO THE
BEST OF MY KNOWLEDGE AND BELIEF, AND UNLESS OTHERWISE
SHOWN, THERE ARE NO VISIBLE ENCROACHMENTS. I FURTHER
CERTIFY THAT THE SURVEY REPRESENTED HEREON MEETS THE
MINIMUM TECHNICAL STANDARDS FOR LAND SURVEYING IN
THE STATE OF FLORIDA, ESTABLISHED PURSUANT TO CHAPTER
61G17-6, FLORIDA ADMINISTRATIVE CODE.

6/3/98 DATE: SCALE: 1"=40" 12116 JOB /

S & H LAND SURVEY COMPANX 13611 McGREGOR BLVD., SUITE 2| FT. MYERS, FLORIDA 33919