## Lee County Board of County Commissioners Agenda Item Summary Blue Sheet No. 20021281

1. REQUESTED MOTION:

**ACTION REQUESTED:** Approve the Amended Resolution of Necessity for the acquisition and condemnation of parcels required for the Alico Road Six Laning, Project No. 4030.

WHY ACTION IS NECESSARY: To acquire parcels that are necessary for the Alico Road Six Laning Project.

WHAT ACTION ACCOMPLISHES: The Amended Resolution of Necessity allows the County to proceed with condemnation, if necessary, so parcels can be acquired for the Alico Road Six Laning Project, from east of Old U.S. 41 to Interstate 75.

2. DEPARTMENTAL CATE COMMISSION DISTRICT #		A 3. <u>MEETING DATE:</u> 11-26-2002
4. AGENDA:  CONSENT ADMINISTRATIVE APPEALS PUBLIC WALK ON TIME REQUIRED:	5. REQUIREMENT/PURPOSE:  (Specify)  X STATUTE 73, 74, 125, 127  ORDINANCE ADMIN.  OTHER	6. REQUESTOR OF INFORMATION  A. COMMISSIONER  B. DEPARTMENT County Attorney  C. DIVISION Litigation  BY: John Turner, Assistant County Attorney  Re 10-30-22/02

BACKGROUND:

The Alico Road Six Laning Project No. 4030, will improve the roadway between Old U.S. 41 and Interstate 75.

Approval of the Resolution of Necessity is required should condemnation proceedings be necessary for the acquisition of parcels required for this project.

The Resolution is being amended to add Parcels 125, 263, and 300 for fee acquisitions, to add Parcels 103-B, 111/112, 300-A and B-3953 for drainage easement acquisitions; to add Parcels B-3944-1 and B-3952 for water line easement acquisitions; to add Parcels 205 and 209-A for bikepath/sidewalk easement acquisitons and to add Parcels 209-B and 209-C for road right of way easements.

Funds will be available in Account No. 20403018804.506110.30

20 -Capital Projects

4030 - Alico Road 4 Laning

188 - Impact Fees-Roads

04 - Road Impact Fees SFM/Iona/BC

506110 - Land and Court Registry

30 - Construction

Staff recommends the Board approve the Requested Motion.

#### 8. MANAGEMENT RECOMMENDATIONS:

#### 9. RECOMMENDED APPROVAL: С D Ε Α Department **Budget Services** Purchasing or Other County Human County Manager Director Contracts Resources Attorney 山口 RISK .GC [1]07/02 ECRIVEDIBY COMMISSION ACTION: Rec. by CoAtty COUNTY ADMIN. **APPROVED** 11-4-02 DENIED **DEFERRED** COUNTY ADMIN. FORWARDED TO: OTHER S:\POOL\ALIC4030\BS\125,263,300,etc.wpd-le 10/30/02

Resolution No.
----------------

# AMENDED RESOLUTION OF NECESSITY OF THE BOARD OF COUNTY COMMISSIONERS OF LEE COUNTY, FLORIDA

WHEREAS, after consideration of the availability of alternative routes, the costs of the project, environmental factors, long range area planning, and safety concerns, The Board of County Commissioners of Lee County, Florida, desires to exercise its right to condemn property for public use or purpose and that the property to be condemned is necessary for that use.

## NOW THEREFORE, BE IT RESOLVED BY THE BOARD OF COUNTY COMMISSIONERS OF LEE COUNTY FLORIDA, that:

The Capital Improvement Project provides for the construction of the Alico Road Six Laning, Project No. 4030, by improving/widening Alico Road, from east of Old U.S. 41 to Interstate 75.

#### SECTION ONE: USE, NECESSITY AND DESCRIPTION OF PROPERTY

The Board of County Commissioners finds that the fee simple properties described in the attached Exhibit "A", "B", "C", "D", and "E" are necessary for the Alico Road Six Laning Project, and are being acquired for the specific public use or purpose of constructing a public road, related drainage, utilities and bikepath/sidewalk, to promote public safety. Parcels 125, 263 and 300, are necessary to the project, and being acquired in fee simple interest. Parcels 103-B, 111/112, 300-A and B-3953, described in the attached Exhibit "B", are necessary for the project and being acquired for drainage purposes as perpetual drainage Parcels B-3944-1 and B-3952, described in the attached Exhibit "C", are necessary for the project and being acquired for the purpose of a water transmission line, the interest being acquired is in the form of a perpetual water line utility easement. Parcels 205 and 209-A, described in the attached Exhibit "D", are necessary for the project and being acquired for the purpose of a bikepath/sidewalk, the interest being acquired is a pereptual bikepath/sidewalk easement. Parcels 209-B and 209-C, described in the attached Exhibit "E", are necessary for the project and being acquired for the purpose of road right of way, the interest being acquired is in the form of a perpetual road right of way easement.

#### Page 2

#### SECTION TWO: AUTHORITY AND ESTATE

By virtue of the authority granted to the Board of County Commissioners of Lee County by Chapters 73, 74, 125 and 127, Florida Statutes, and all other statutory or common law which grant to the Board of County Commissioners the power to institute and proceed with acquiring property under the exercise of the power of eminent domain, the Board of County Commissioners hereby authorizes and directs the County Attorney's Office to commence and prosecute any and all proceedings necessary to acquire in fee simple the properties described in Exhibit "A" and easement interests of properties described in Exhibits "B", "C", "D", and "E"for the above described public use or purpose.

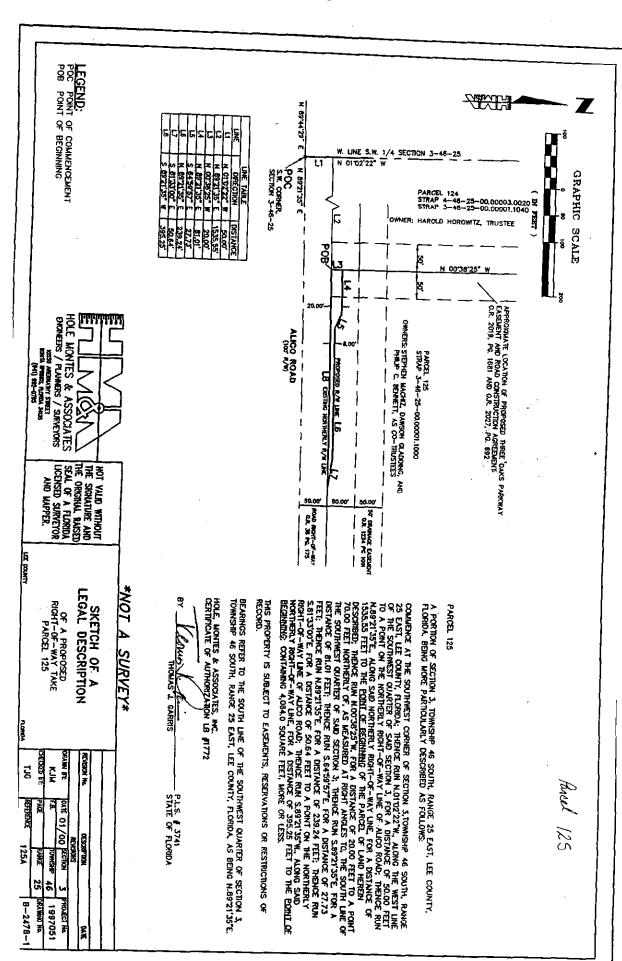
Provided further, that should the compensation resulting from the condemnation of any parcel of land hereinabove identified be equal to or greater than the compensation necessary to acquire the entire tract of which such parcel forms a part, then the County Attorney is authorized and directed to amend, supplement, or institute proceedings to condemn the entire parent tract of any such parcel.

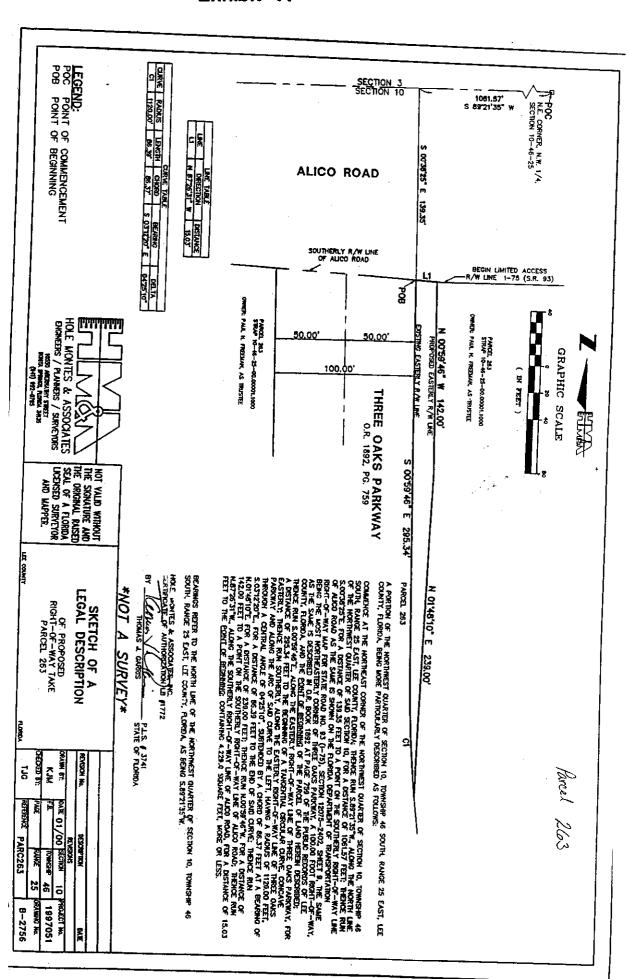
T	he for	egoing R	esolution was	s offered by	Commission	er	
who moved	its ac	doption.	The motion	was seconded	d by Commiss	sioner	
and upon	being p	out to a	vote was as	follows:			
			Bob Janes				
			Douglas St.	Cerny			
			Ray Judah				
			Andrew W. C	oy			
			John E. Alb	ion			
DULY PASS	ED AND	ADOPTED	this	day of		_, 1999.	

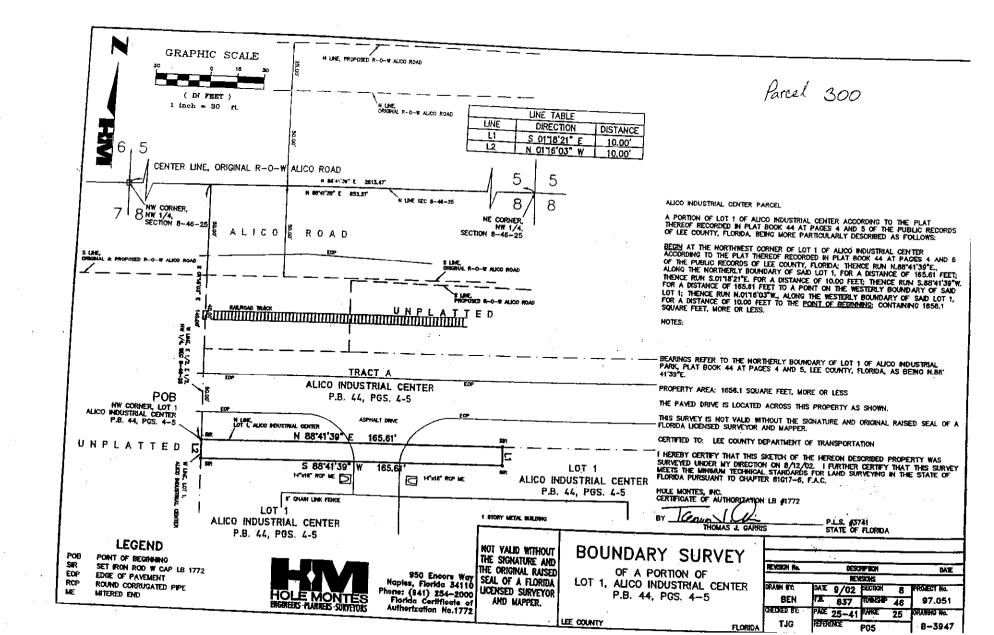
# ATTEST: CHARLIE GREEN, CLERK By: Deputy Clerk LEE COUNTY, FLORIDA, BY ITS BOARD OF COUNTY COMMISSIONERS Chairman APPROVED AS TO FORM: Office of County Attorney

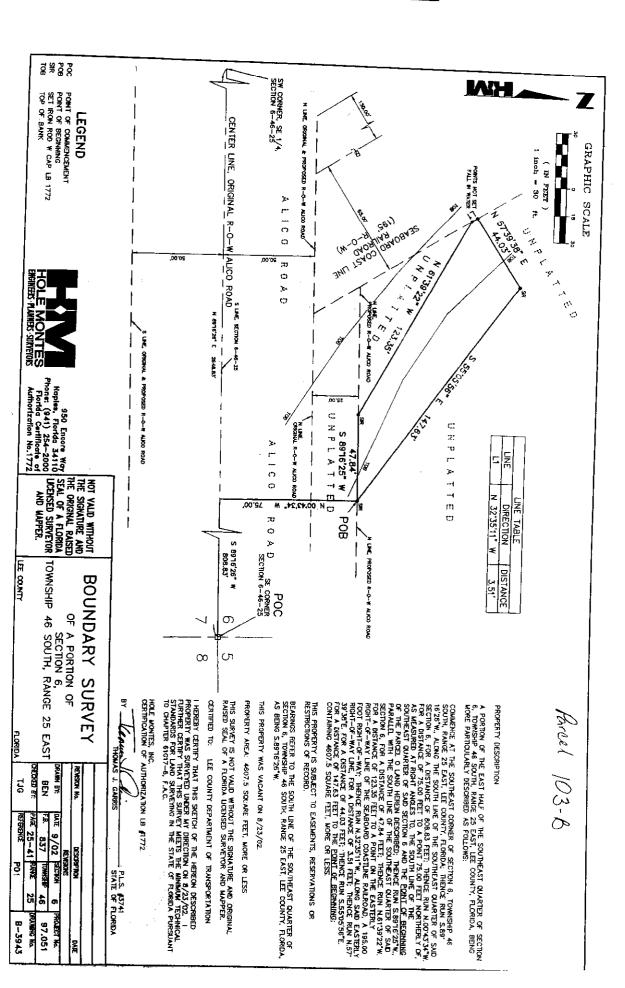
Amended Resolution of Necessity

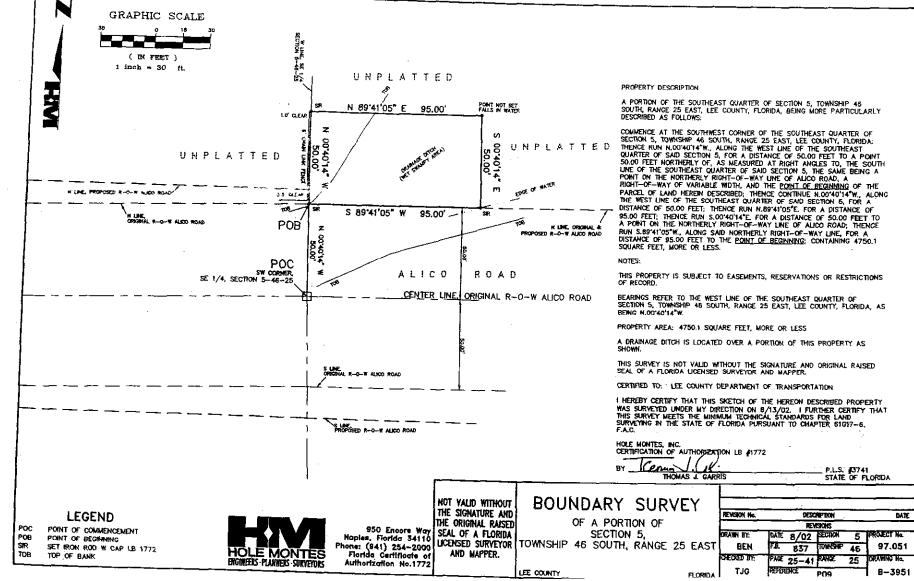
Page 3

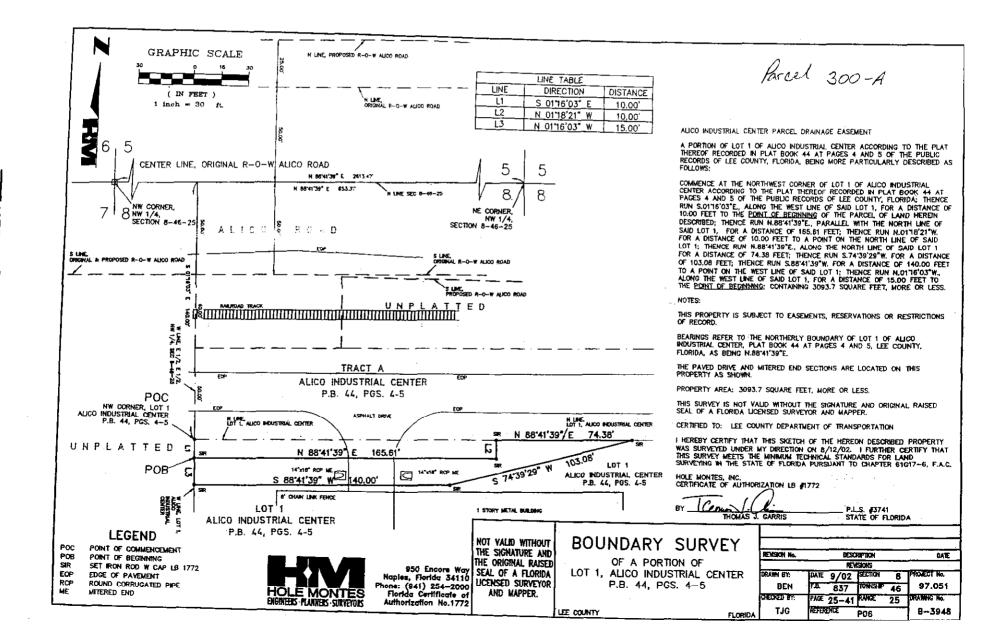




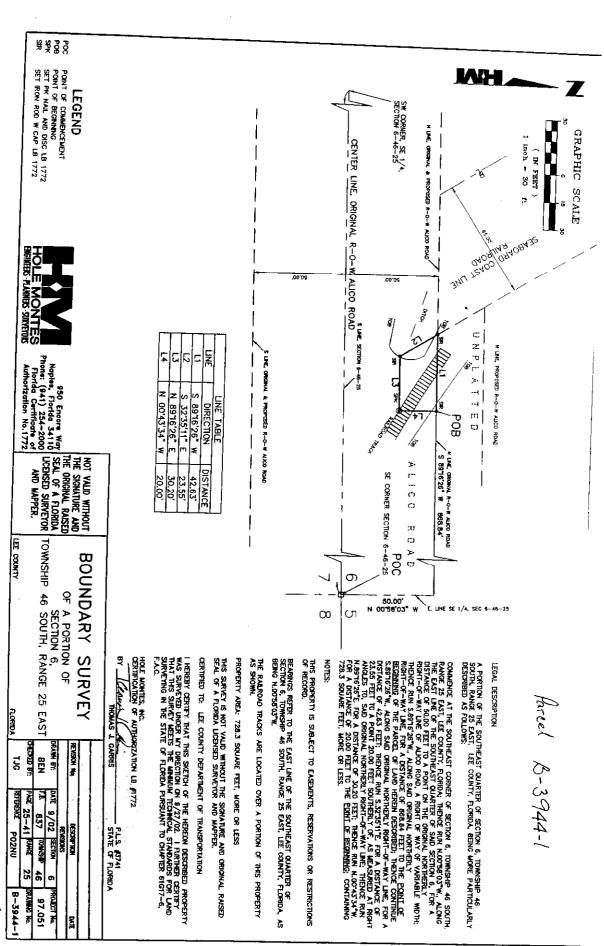




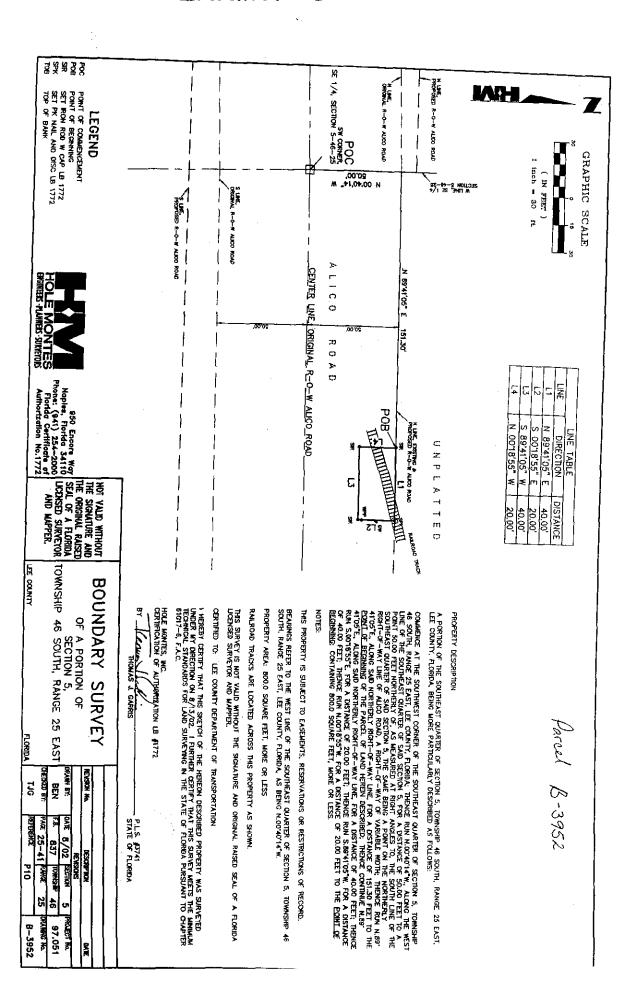


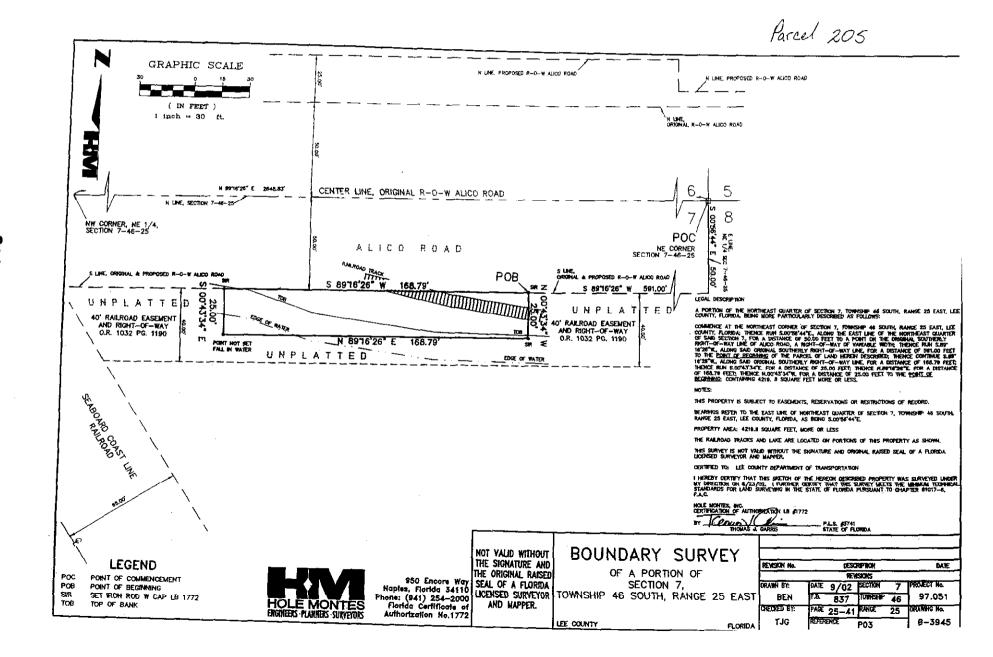


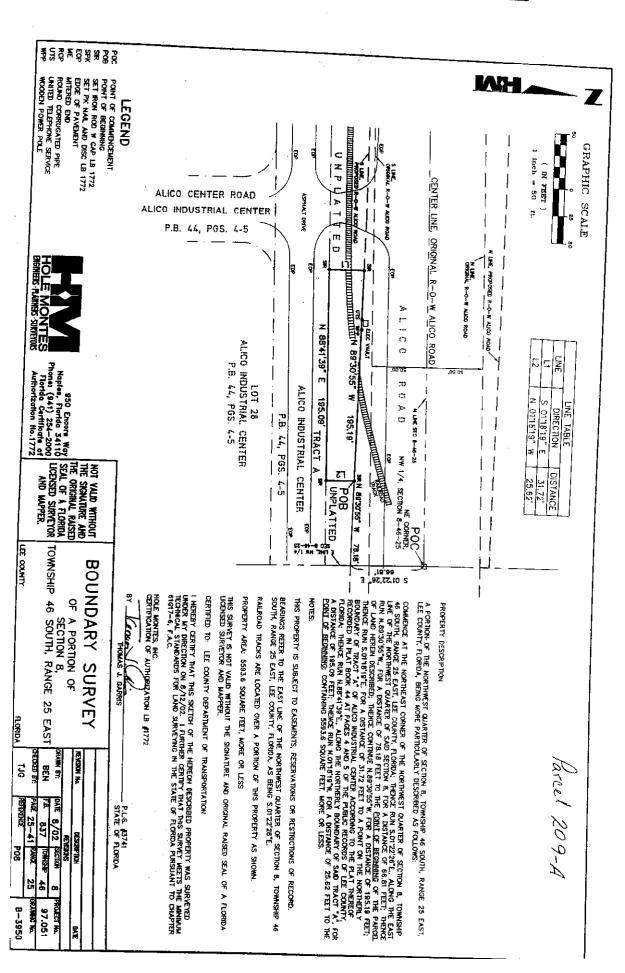
POC POB SIR TOB		<del></del>			
LEGEND  PONT OF COMMENCEMENT  PONT OF BEANK  TOP OF BANK	S LINE. S LINE	\$ 035 am s	0, 8	1000S 700 S 681	GRAPHIC SCAL
HOLE MONTES  HOLE MONTES  F		CENTER LINE, ORIGINAL	CO ROAD	22 30 ROADWAY AND U  C. 30 ROADWAY AND U  O.R. 1042 P	TUTY EASEMENT  1. 1390  GATOR ROAD  70' INGRESS, EGNESS AND P.U.E  O.R. 2187 P.Q. 3959
950 Encore Way Naples, Florida 34110 Phone: (941) 254—2000 Florida Certificets of Authorization No.1772		R-0-W ALICO ROAD		E CINE	
NOT VALID WITHOUT THE SIGNATURE AND THE ORIGINAL RASSED SEAL OF A FLORIDA LUCENSED SURVEYOR AND MAPPER.		20 00	POC SE ORMEN SECTION 5-48-25	55' MALFRAD RIGHT-OF-WAY 0.8. 1002 FG 1405  S 89 41 05 FE W 89 41 05 FE	
BOUNDA OF A S TOWNSHIP 46 S		9 4	_	01STANCE 20.00' 20.00'	
DARY SURVEY A PORTION OF SECTION 5, S SOUTH, RANGE 25 EAST	SURFETE UNDER MY DIRECTION ON 8,927/02. I FURTHER CENTRY THAT THIS SURVEY MEETS THE MINIMUM TECHNICAL STANDARDS FOR LAND SURVEYING IN THE STATE OF FLORIDA PURSUANT TO CHAPTER 61617-6, F.A.C. HOLE MONTES, NIC. CENTRICATION OF AUTHORIZATION LB #1772  BY COMMENS & SARRIS  PLS. #3741  THOMAS & SARRIS	PROPERTY AREA: 1000.0 SQUARE FEET, MORE OR LESS RAILROAD TRACKS, AND A DRAINAGE DITCH ARE LOCATED OVER A PORTION OF THIS PROPERTY AS SHOWN. THIS SURVEY IS NOT VALD MITHOUT THE SIGNATURE AND ORIGINAL RAISED SEAL OF A CERTIFIED TO: LEE COUNTY DEPARTMENT OF TRANSPORTATION	HEIT, MORE OR LESS.  NOTES:  HIS PROPERTY IS SUBJECT TO EASEMENTS, RESERVATIONS OR RESTRICTIONS OF RECORD.  BEAGNICS REFER TO THE SOUTH LIME OF THE SOUTHEAST QUARTER OF SECTION 5.  TOMOSHIP 46 SOUTH, RANGE 26 EAST, LEE COUNTY IT DRIPM AS BRIDGE RECORDS.	A PORTION OF THE SOUTHEAST QUARTER OF SECTION 5, TOWNSHIP 46 SOUTH, RANGE 25 EAST, LEE COUNTY, FLORIDA, BEING MORE PARTICULARLY DESCRIBED AS FOLLOWS:  COMMENCE AT THE SOUTHEAST CORNER OF THE SOUTHEAST QUARTER OF SECTION 5, TOWNSHIP 46 SOUTH, RANGE 25 EAST, LEE COUNTY, FLORIDA: THEYCE RIN S.89:  41/35*W. ALONG THE SOUTH LINE OF THE SOUTHEAST QUARTER OF SAID SECTION 5, FOR A DISTANCE OF 1137.24 FEET; THENCE RUN KOOTS 55.W. FOR A DISTANCE OF 50.00 FEET TO A POINT 50.00 FEET NOTHERETY OF SAID SECTION 5. THE SAME SEING A POINT AND THE ORIGINAL NORTHERETY OF SAID SECTION 6. THE SAME SEING A RICHTO-WAY LINE OF THE ORIGINAL NORTHERETY RICHTO-PWAY LINE OF AUGO ROOD, A RICHTO-WAY AND THE POINT ON THE PARCE OF SAID SECTION 6. THE PARCE OF THE PARCEL OF THENCE RIN A BOST LINE OF SAID SECTION 6. THE PARCE OF SAID SECTION 6. THE PARCE OF SAID SECTION 6. THE PARCE OF SAID ROOTS 445. THENCE RIN A BOOTS 455. THE SAID RESTITUTE OF A POINT ON THE WEST LINE OF SAID ROUMNAY EASEMENT, FOR A DISTANCE OF 50.00 FEET TO A POINT ON THE WEST LINE OF SAID ROUMNAY EASEMENT, FOR A DISTANCE OF 50.00 FEET TO A POINT ON THE WEST LINE OF SAID ROUMNAY EASEMENT, FOR A DISTANCE OF 50.00 FEET TO A POINT ON THE WEST LINE OF SAID ROUMNAY EASEMENT, FOR A DISTANCE OF 50.00 FEET TO A POINT ON THE WEST LINE OF SAID ROUMNAY EASEMENT, FOR A DISTANCE OF 50.00 FEET TO A POINT ON THE WEST LINE OF SAID ROUMNAY FLORIDATION OF MAY LINE OF ALONG ROAD. THENCE RIN SERVINGS COOTS OF SAID ROUMNAY FLORIDATION OF THE PARCE RIN SERVINGS COOTS OF THE TOTAL TO THE PARCE RIN SERVINGS COOTS OF THE TOTAL TO THE PARCE RIN SERVINGS COOTS OF THE TOTAL TO THE PARCE RIN SERVINGS COOTS OF THE TOTAL TO THE PARCE RIN SERVINGS COOTS OF THE TOTAL TOTAL TO THE PARCE RIN SERVINGS COOTS OF THE TOTAL TOTAL TOTAL TOTAL TOTAL TOTAL TOTAL TO THE PARCE RIN SERVINGS COOTS OF THE TOTAL TOT	LEGAL DESCRIPTION
REMSON No. DESC PRANN BY DATE 8/02 PRANN BY DATE 8/02 PRANC 25-41	TITCH OF THE HEREON DESCRIBE ON 8/27/02 I FURTHER CENTIANDARDS FOR LAND SURVEYI STOT7-6, F.A.C.  LB #1772  P.L. STI	ARTHERT OF TRANSPORTATION	ASEMENTS, RESERVATIONS OR LINE OF THE SOUTHEAST QUARTERS OF THE SOUTHEAST QUARTERS AS A CRISTALES COUNTY OF ORDINA	QUARTER OF SECTION 5, TOWN BEING MORE PARTICULARLY D CORNER OF THE SOUTHEAST O, EAST, LEE COUNTY, FLORIDA, THE OF THE SOUTHEAST QUARTER THE OF THE SOUTHEAST CHARGE THE SOUTH AND THE EDGN THE	Parcel B-3953
DESCRETANI OATE RENISONS 12 SECTION 5 PROJECT NA 7 TOWNSHIP 46 97.051 41 PANIE 25 DRAIMING NA	RIBED PROPERTY WAS EXTIRY THAT THIS SURVEY EVING IN THE STATE OF PLLS \$3741 FILS \$3741	R A PORTION OF THIS NAL RAISED SEAL OF A	RESTRICTIONS OF REES OF SECTION 5.	NESCRIBED AS FOLLOWS:  NUARTER OF SECTION 5.  THENCE RUN S.89  R. OF SAID SECTION 5. FOR  R. OF SAID SECTION 5. FOR  A DISTANCE OF 50.00  IT RIGHT AVIGES TO. THE  THE SAME BEING A  LUCO ROAD.  A POINT ON THE WEST  ISTANCE OF 50.00 FEET  OF ALLOO ROAD.  THENCE  THE SAME SAME SAME  STANCE OF 50.00 FEET  OF ALLOO ROAD.  THENCE	3953



OF







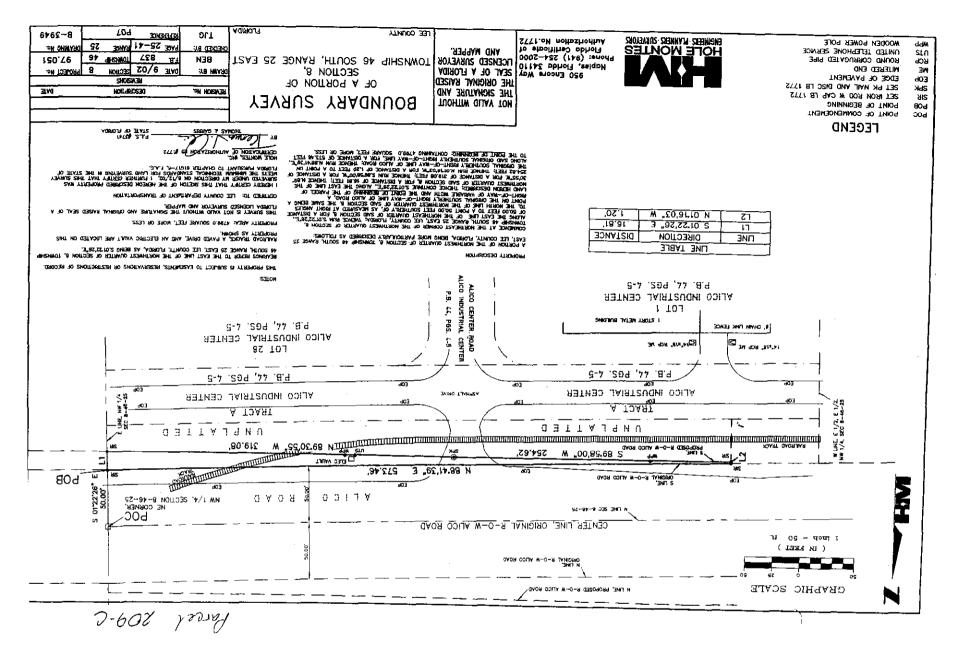
( LEEL NI )

GRAPHIC SCALE

FLORIDA 704 9769-8 ALNOOD 331 30N3801-03N TIC SYNTEON RolleshorituA ENGLICERS - LEVINIERS - SULVEROIRS IP-SZ 30Y 52 ON WHENLY IA GENERAL Phone: (841) 254-2000 Florida Cerifficate of AND MAPPER. HOLE MONTES EDGE OF PAYENENT 97 728 120.78 ALC: NAME NO BEM TOWNSHIP 46 SOUTH, RANGE 25 EAST SELL BON BOD IN CAP LB 1772 NOEKSED SURVEYOR Ж Naples, Florida 54110 DVIE 8/05 SECTION POINT OF BEGINNING YE HEAD SECTION 8, 820 Eucone Max SEAL OF A FLORIDA 804 HOM/ OF COMMENCEMENT SHOSKAZI THE ORIGINAL RAISED OF A PORTION OF 31W NOR ABOSED THE NORTH THE SIGHATURE AND **TECEND** BOUNDARY SURVEY TUDHTIN OLLAY TON STATE OF PLORIDA CENTIFICATION OF AUTHORITAATION LB 41772 FORIOP BRIZARMI, TO CHAPTER 61617-6, F.A.C. METES THE MINIMUM TECHNICAL STAMONOGO EN CAND SURVEYNGE IN THE STATE OF SURVEYED UNGOR MY DIRECTION ON A.233/02. I FURTHER CERTEY THAT THIS SURVEY P.B. 44, PGS. 4-5 I HEREBY CERTIFY THAT THIS SKETCH OF THE HEREON DESCRIBED PROPERTY WAS ALICO INDUSTRIAL CENTER ALICO INDUSTRIAL CENTER CERTIFIED TO: LEE COUNTY DEPARTMENT OF TRANSPORTATION TRACT A NW CORNER TRACT M 62.11.88 S ELOBROP LICENSED SURVEYOR AND MAPPER.

THE SURVEY IS NOT VALID WITHOUT THE SIGNATURE AND ORIGINAL RAISED SEAL OF A ₹ PROPERTY AREA: 3200.0 SQUARE FEET, MORE OR LESS. A LINE, TRACT A ALICO HOUSTRAL CENTER TI A 19 M U 5 Tilliminiminim 9 40.00 THE RAILROAD TRACKS ARE LOCATED OVER A PORTION OF THIS PROPERTY AS SHOWN. UNPLATTED OBII TOWNSHIP 46 SOUTH, RANGE 25 EAST, LEE COUNTY, FLORIDA, AS BEING 5,88\*41'39" M. BEARINGS REFER TO THE NORTH LINE OF THE MORTHWEST QUARTER OF SECTION B, Beodosed K−0−M vinco kovo 2 rime: 'n z THIS PROPERTY IS SUBJECT TO EASEMENTS, RESERVATIONS OR RESTRICTIONS OF RECORD. 88.41.28 E OLGOBRYT W-O-A VITCO WOVD 2 THE 3200.0 SOLARE TO DISTANCE OF 46.00 FEET TO THE POINT OF BEGINNING. CONTAINING SCOTION 8, FOR A DISTANCE OF 46.00 FEET TO THE DOINTINGS CONTAINING THE EAST HALF OF THE HORTHWEST QUARTER OF SAID. SECTION B-46-25 NE CORNER HW 1/4 90C OADB V F I C O "A" OF THEREOF RECORDED BY PLAT BEING MORTHWEST OILD STREEN RECORDED BY PLAT BOOK 44 AT PAGES 4 AND 5 OF THE PUBLIC RECORDS OF LEE COUNTY, FLORING, THENCE DE BOOK 44 AT PAGES 4 AND 5 OF THE PUBLIC RECORDS OF LEE COUNTY, FLORING STREEN BY THAT OF THE REST THENCE OF BOLD STREEN BY THE WEST THEN WEST OLIVED THE WEST THE WEST THE OFF SAFIN STREEN BY WAS THEN BY ALL OF THE BY THEN BY THE BY THEN BY T S SECTION 8-46-25 NA CORNER NA 1/4 8 8 SOLTEO'S'E FOR A DISTANCE OF AC. OC FEET TO A POINT ON THE NORTH LINE OF TRACT 2 88.41,28, K 622721. /+ T192 3 .85.1+.88 N CENTER LINE, ORIGINAL P-C-& ALICO ROAD HATE OF THE WORTHWEST OURNETER OF SAID SECTION 6; THEIROGENING WORTHWEST OURNETER OF SAID SECTION 8; THEIR WORTHWEST OURNETER OF SAID SECTION 8; THEIR OF STATE SAME BEING A POINT ON THE CRIGINAL SOUTHERLY RIGHT-OF-WAY OF VARIABLE WIDTH, AND THE TOURTHWEST OURNITREN OF SAID SECTION 8; FOR A DISTANCE OF SO.OF FEET TO A POINT SO.OF FEET SOUTHWEST OURNITREN OF SAID SECTION 8; THE WORTHWEST OURNITREN OF THE WORTHWEST OURNITREN OF THE WORTHWEST OURNITREN OF THE WORTHWEST OURNITREN OF THE OFFICE OF THE WORTHWEST OURNITREN OUR THE WORTHWEST OUR THE WORTHWEST. 9 S DISTANCE OF 653.37 FEET TO THE NORTHWEST CORNER OF THE EAST HALF OF THE EAST TOWNSHIP 46 SOUTH, RANCE 25 EAST, LEE COUNTY, RICHRIDA, THENCE RUN S, 80'41'39"W. CHICH YE C- AL WINCO MOYOU COMMENCE AT THE MORTHEAST CORNER OF THE MORTHWEST QUARTER OF SECTION 8, EVAL! TEE COONILY. FLORIDA, BEING MORE PRETICULARLY DESCRIBED AS FOLLOWS: M LINE, PROPOSED R-0-14 ALLO ROAD LEGAL DESCRIPTION TF. ा पाण्म = 30

B-601 Lush



Resolution No.
----------------

# AMENDED RESOLUTION OF NECESSITY OF THE BOARD OF COUNTY COMMISSIONERS OF LEE COUNTY, FLORIDA

WHEREAS, after consideration of the availability of alternative routes, the costs of the project, environmental factors, long range area planning, and safety concerns, The Board of County Commissioners of Lee County, Florida, desires to exercise its right to condemn property for public use or purpose and that the property to be condemned is necessary for that use.

### NOW THEREFORE, BE IT RESOLVED BY THE BOARD OF COUNTY COMMISSIONERS OF LEE COUNTY FLORIDA, that:

The Capital Improvement Project provides for the construction of the Alico Road Six Laning, Project No. 4030, by improving/widening Alico Road, from east of Old U.S. 41 to Interstate 75 for public safety with necessary additions for drainage, utilities, and pedestrian sidewalks and bikepaths.

#### SECTION ONE: USE, NECESSITY AND DESCRIPTION OF PROPERTY

The Board of County Commissioners finds that the fee simple properties described in the attached Exhibit "A", and easement interests described in Exhibits "B", "C", "D", and "E" are necessary for the Alico Road Six Laning Project, and are being acquired for the specific public use or purpose for constructing a public road to facilitate the safe and efficient operation of motor vehicles and to improve public safety in the event of natural disasters or emergencies, related drainage protection, stormwater and environmental public utilities bikepath/sidewalk for pedestrian safety and enjoyment, and to promote Parcels 125, 263 and 300, described in the attached public safety. Exhibit "A", are necessary to the project, and being acquired in fee simple interest. Parcels 103-B, 111/112, 300-A and B-3953, described in the attached Exhibit "B", are necessary for the project and being acquired for stormwater drainage and environmental purposes as perpetual Parcels B-3944-1 and B-3952, described in the drainage easements. attached Exhibit "C", are necessary for the project and being acquired for the purpose of a water transmission line which supplies potable water from the treatment plant to the public in the southern part of Lee

County, the interest being acquired is in the form of a perpetual water line utility easement. Parcels 205 and 209-A, described in the attached Exhibit "D", are necessary for the project and being acquired for the purpose of a bikepath/sidewalk to promote pedestrian safety and enjoyment, the interest being acquired is a pereptual easement. Parcels 209-B and 209-C, described in the attached Exhibit "E", are necessary for the project and being acquired for the purpose of road right of way to promote and facilitate safer vehicular traffic and for emergency purposes, the interest being acquired is in the form of a perpetual road right of way easement.

#### SECTION TWO: AUTHORITY AND ESTATE

By virtue of the authority granted to the Board of County Commissioners of Lee County by Chapters 73, 74, 125 and 127, Florida Statutes, and all other statutory or common law which grant to the Board of County Commissioners the power to institute and proceed with acquiring property under the exercise of the power of eminent domain, the Board of County Commissioners hereby authorizes and directs the County Attorney's Office to commence and prosecute any and all proceedings necessary to acquire in fee simple the properties described in Exhibit "A" and easement interests of properties described in Exhibits "B", "C", "D", and "E"for the above described public use or purpose.

Provided further, that should the compensation resulting from the condemnation of any parcel of land hereinabove identified be equal to or greater than the compensation necessary to acquire the entire tract of which such parcel forms a part, then the County Attorney is authorized and directed to amend, supplement, or institute proceedings to condemn the entire parent tract of any such parcel.

#### Amended Resolution of Necessity

Page 3

The foregoin	g Resolution was offered	by Commissioner
who moved its adoption	on. The motion was secon	ded by Commissioner
and upon being put t	o a vote was as follows:	
	Bob Janes	
	Douglas St. Cerny	
	Ray Judah	
	Andrew W. Coy	
	John E. Albion	
DULY PASSED AND ADOP	<b>TED</b> this day of _	, 200 .
ATTEST: CHARLIE GREEN, CLERK		LEE COUNTY, FLORIDA, BY ITS BOARD OF COUNTY COMMISSIONERS
By:		
	Deputy Clerk	Chairman
		APPROVED AS TO FORM:
		- John Jun-
		Office of County Attorney